

# ASSESSMENT SUMMARIES AND MANAGEMENT PLANS

For RSPO New Planting Procedure

October 2017

NPP SUMMARY DOCUMENTATION FOR NATURAL HABITATS SIERRA LEONE LTD.

Natural Habitats Group natural-habitats.com

### TABLE OF CONTENTS

1	OVERVIEW AND BACKGROUND6					
2	2 ASSESSMENT PROCESSES AND METHODS					
	2.1.1	High Conversation Value Assessment	8			
	2.1.2	Environmental and Social Impact Assessment	11			
	2.1.3	LUCC Analysis	13			
	2.1.4	Feasibility Assessment	14			
	2.1.5	Greenhouse Gas Assessment	15			
3	SUMM	ARIES OF FINDINGS	17			
	3.1 EN	VIRONMENTAL AND SOCIAL IMPACT ASSESSMENT	17			
	3.1.1	Positive and Negative Environmental Effects	17			
	3.1.2	Socio-Economic Impacts to Country, Region, and Local Communities				
	3.1.3	Socio-Economic Impacts in Respect of Emergent Communities	20			
	3.1.4	Issues Raised by Stakeholders and Assessor's Comments	22			
	3.2 HIC	GH CONSERVATION VALUE ASSESSMENT	28			
	3.2.1	Introduction	31			
	3.2.2	Methods				
	3.2.3	Findings				
	3.2.4	HCV Outcomes	44			
	3.3 SOI	LS AND TOPOGRAPGHY	50			
	3.3.1	Identification of All Areas of Marginal, Fragile Soils and Excessive Gradients	51			
	3.3.2	Soils	52			
	3.4 HIC	GH CARBON STOCK ASSESSMENT	56			
	3.5 CA	RBON STOCK ASSESSMENT	60			
	3.5.1	Location Maps	60			
	3.5.2	Land Cover Stratification	61			
	3.6 Lan	ID USE COVER CHANGE ANALYSIS	64			
	3.6.1	Methodology	64			
	3.6.2	Maps Showing Land Use Cover Change Since Nov 2005	66			
	3.6.3	Findings and Conclusions				
	3.7 FR	EE PRIOR INFORMED CONSENT PROCESS	78			
4	SUMM	ARY OF MANAGEMENT PLANS	82			
	4.1 TEA	AM RESPONSIBLE FOR DEVELOPING MANAGEMENT PLANS	82			
	4.2 ESI	IA MANAGEMENT AND MONITORING	88			
	4.3 HC	V MANAGEMENT AND MONITORING	103			
	4.4 GR	EENHOUSE GAS EMISSION MANAGEMENT AND MONITORING	110			
5	CONCI	LUSION	114			
6		NAL RESPONSIBILITY				
U	6.1.1	Formal Signing Off By Assessors And Company				
	6.1.1 6.1.2	Statement Of Acceptance Of Responsibility For Assessments				
_						
7	REFER	RENCES	123			

### TABLE OF TABLES

TABLE 1 WITH LIST OF POTENTIAL POSITIVE AND NEGATIVE ENVIRONMENTAL EFFECTS         17
TABLE 2 LIST OF MEETINGS AND CONSULTATIONS
TABLE 3 HCV ASSESSMENT DETAILS
TABLE 4 HCV PROJECT TEAM   35
TABLE 5 ESIA TEAM         35
TABLE 6 MAJOR EVENTS IN ASSESSMENT CHRONOLOGY    36
TABLE 7 HCV AREAS IN THE NATURAL HABITATS CONCESSION AREA
TABLE 8 MAMMAL RED DATA SPECIES
TABLE 9 AVIFAUNAL RED DATA SPECIES   46
TABLE 10 FISH RED DATA SPECIES
TABLE 11 CARBON STOCKS PER LAND COVER TYPE (TC/HA)
TABLE 12 ORGANISATIONAL INFORMATION AND PERSONNEL INVOLVED IN PLANNING AND IMPLEMENTATION 82
TABLE 13 RESPONSIBILITIES WITH REGARD TO THE IMPLEMENTATION OF THE ESMP       86
TABLE 13 RESPONSIBILITIES WITH REGARD TO THE IMPLEMENTATION OF THE ESMP
TABLE 13 RESPONSIBILITIES WITH REGARD TO THE IMPLEMENTATION OF THE ESMP       86         TABLE 14 ESIA MANAGEMENT AND MONITORING RECOMMENDATIONS       88
TABLE 13 RESPONSIBILITIES WITH REGARD TO THE IMPLEMENTATION OF THE ESMP86TABLE 14 ESIA MANAGEMENT AND MONITORING RECOMMENDATIONS88TABLE 15 MAIN CURRENT THREATS TO THE HCVs IDENTIFIED IN THE PROJECT AREA104
TABLE 13 RESPONSIBILITIES WITH REGARD TO THE IMPLEMENTATION OF THE ESMP       86         TABLE 14 ESIA MANAGEMENT AND MONITORING RECOMMENDATIONS       88         TABLE 15 MAIN CURRENT THREATS TO THE HCVs IDENTIFIED IN THE PROJECT AREA       104         TABLE 16 MITIGATION AND MONITORING OF HCV'S       107
TABLE 13 RESPONSIBILITIES WITH REGARD TO THE IMPLEMENTATION OF THE ESMP       86         TABLE 14 ESIA MANAGEMENT AND MONITORING RECOMMENDATIONS       88         TABLE 15 MAIN CURRENT THREATS TO THE HCVS IDENTIFIED IN THE PROJECT AREA       104         TABLE 16 MITIGATION AND MONITORING OF HCV'S       107         TABLE 17 DESCRIPTION OF NEW DEVELOPMENT SCENARIOS       111
TABLE 13 RESPONSIBILITIES WITH REGARD TO THE IMPLEMENTATION OF THE ESMP86TABLE 14 ESIA MANAGEMENT AND MONITORING RECOMMENDATIONS88TABLE 15 MAIN CURRENT THREATS TO THE HCVS IDENTIFIED IN THE PROJECT AREA104TABLE 16 MITIGATION AND MONITORING OF HCV'S107TABLE 17 DESCRIPTION OF NEW DEVELOPMENT SCENARIOS111TABLE 18 SHOWING THE MAIN EMISSION DIFFERENCE BETWEEN THE SCENARIOS111
TABLE 13 RESPONSIBILITIES WITH REGARD TO THE IMPLEMENTATION OF THE ESMP86TABLE 14 ESIA MANAGEMENT AND MONITORING RECOMMENDATIONS88TABLE 15 MAIN CURRENT THREATS TO THE HCVS IDENTIFIED IN THE PROJECT AREA104TABLE 16 MITIGATION AND MONITORING OF HCV'S107TABLE 17 DESCRIPTION OF NEW DEVELOPMENT SCENARIOS111TABLE 18 SHOWING THE MAIN EMISSION DIFFERENCE BETWEEN THE SCENARIOS111TABLE 19 PROJECTIONS OF GHG EMISSIONS FROM SCENARIO ONE112

### TABLE OF FIGURES

FIGURE 1 LOCATION OF CONCESSION AREA IN PUJEHUN DISTRICT, SOUTHERN PROVINCE, SIERRA LEONE	. 7
FIGURE 2 TERRESTRIAL SAMPLING POINTS 1	10
FIGURE 3 REGIONAL LOCALITY	33
FIGURE 4 LOCAL SETTING	34
FIGURE 5 BIODIVERSITY HOTSPOTS IN RELATION TO THE NATURAL HABITATS CONCESSION	41
FIGURE 6 ECOREGIONS IN RELATION TO THE NATURAL HABITATS CONCESSION AREA4	42
FIGURE 7 IMPORTANT BIRD AREAS	
FIGURE 8 HCV REFERENCE MAP	45
FIGURE 9 HCV 1 AREAS	48
FIGURE 10 ELEVATION MAP FOR MAKPELE CHIEFDOM (PRODUCED BY VAERSA PARTNERS)	51
FIGURE 11 AREAS OF WETLANDS AND RIPARIAN FOREST ZONES IN THE CONCESSION	52
FIGURE 12 LOCATIONS OF SOIL SAMPLE PITS IN PROJECT AREA	
FIGURE 13 MEASURING SOIL SAMPLE DEPTHS5	53
FIGURE 14 SOILS COLLECTED IN BAMBOO AND SOIL PROFILE LABELLED	54
FIGURE 15 WORKER DURING EXCAVATION OF SOIL ANALYSIS PIT5	55
FIGURE 16 MAP OF SIERRA LEONE SHOWING SOIL TYPES5	55
FIGURE 17 HCS PLOTS IN THE CONCESSION AREA	56
FIGURE 18 REGIONAL LOCATION OF THE CONCESSION	50
Figure 19 District Level Concession Boundary6	50
FIGURE 20 SHOWING LAND CARBON STOCK CLASSIFICATIONS IN THE CONCESSION	52
FIGURE 21 RSPO VEGETATION COEFFICIENT CLASSIFICATION 2006 - CONCESSION	56
FIGURE 22 RSPO VEGETATION COEFFICIENT CLASSIFICATION 2013 - CONCESSION	57

FIGURE 23 RSPO VEGETATION COEFFICIENT CLASSIFICATION 2014 - CONCESSION	68
FIGURE 24 RSPO VEGETATION COEFFICIENT CLASSIFICATION 2015 - CONCESSION	69
FIGURE 25 RSPO VEGETATION COEFFICIENT CLASSIFICATION 2006 - PLANTATION AND NURSERIES	70
FIGURE 26 RSPO VEGETATION COEFFICIENT CLASSIFICATION 2013 - PLANTATION AND NURSERIES	71
FIGURE 27 RSPO VEGETATION COEFFICIENT CLASSIFICATION 2014 - PLANTATION AND NURSERIES	72
FIGURE 28 RSPO VEGETATION COEFFICIENT CLASSIFICATION 2015 - PLANTATION AND NURSERIES	73
Figure 29 Concession 2015 Showing HCV 1-3 Areas	74
Figure 30 Concession 2015 Showing HCV 4-6 Areas	75
FIGURE 31 RPSO FPIC FLOW CHART	80
FIGURE 32 SUSTAINABILITY-ESMP TEAM	85
FIGURE 33 WITH INTEGRATED SOCIAL AND HCV CLASSIFICATIONS	10
FIGURE 34 SCENARIO ONE: SHOWING EMISSIONS SOURCES AND SINKS1	12
FIGURE 35 SCENARIO TWO: SHOWING EMISSIONS SOURCES AND SINKS1	
FIGURE 36 THE DEVELOPMENT STAGES1	15
FIGURE 37 SHOWING OVERALL EMISSION SOURCES/SINKS OF THE FINAL PROPOSED DEVELOPMENT PLAN 1:	

ACRONYMS	
AIDS	Acquired Immune Deficiency Syndrome
CCP Community Contact Person	
CO2 Carbon Dioxide	
CRO	Community Relations Officer
EFB	Empty Fruit Bunches
EPA	Environment Protection Agency
ESMP	Environmental Social Management Plan
EMU	Environmental-Social Management Unit
EPA	Environmental Protection Agency
EVD Ebola Virus Disease	
FCC False Colour Composite	
FFB Fresh Fruit Bunches	
FPIC Free Prior Informed Consent	
GHG Greenhouse Gas Emissions	
GFNP Gola Forest National Park	
GoSL	Government of Sierra Leone
HIV	Human Immunodeficiency Virus
HCV	High Conservation Value
HCS	High Carbon Stock
HSE	Health, Safety and Environment
IBA	International Bird and Biodiversity Area
ICS	Internal Control System

INTEGEMS	Integrated Geo-information and
	Environmental Management Services
IVS	Inland Valley Swamps
IUCN	International Union for Conservation of
	Nature
KBA	Key Biodiversity Area
LOA	Land Owners' Agreement
NHG	Natural Habitats Group
NHSL	Natural Habitats Sierra Leone
NFTP	Non-Timber Forest Products
NPP	New Planting Procedure
PAPs	Project Affected Persons
POM	Palm Oil Mill
POME	Palm Oil Mill Effluent
PPE	Personal Protective Equipment
RaCP	Remediation and Compensation
	Procedure
RBS	Rapid Botanical Survey
RTE Species	Rare, Threatened and Endangered
	Species
RSPO	Roundtable on Sustainable Palm Oil
SSC	Species of Special Concern
WAA2	West Africa Agriculture Number 2
	Limited
WWF	World Wildlife Fund

### **OVERVIEW AND BACKGROUND**

Natural Habitats Group (NHG) is a Dutch organization, dedicated to the collection, processing and trading of organic, fair trade and sustainable palm oil. The group is fully committed to the protection of the environment, the enhancement of the biodiversity and the social development of communities, farmers, and workers. All operations are settled and maintained using organic agriculture practices, and complying with fair trade and RSPO practices. The group has operations in Ecuador (RSPO IP certified) and Sierra Leone, and its headquarters are in The Netherlands.

Natural Habitats Sierra Leone Ltd (hereafter, Natural Habitats or NHSL), a subsidiary of the Natural Habitats Group ((NHG), in its aim to mainstream the use of organic practices in the production of organic and sustainable palm oil acquired in July 2014 the company West Africa Agriculture Number 2 Limited (hereafter WAA2) in Sierra Leone. WAA2 owns a land lease concession for 99 years (the land lease is 50 years with an option to extend for 21 years + 21 years + 7 years) in Makpele Chiefdom, Pujehun District, Southern Province, Sierra Leone. The land lease covers about 30.700 hectares and is within the Makpele chiefdom (41.218ha). Figure 1

NHSL is committed to achieving RSPO certification for all of its oil palm plantations, and because this concession is a new planting, it is subject to the RSPO new plantings procedure (NPP). RSPO NPP requires a comprehensive and participatory independent social and environmental impact assessment (ESIA) of the area concerned that includes the identification of all primary forest, HCV areas and local peoples' land.

NHSL commissioned an independent regulatory Environmental and Social Impact Assessment (ESIA) (Integrated Geo-information and Environmental Management Services), High Carbon Stock Assessment (HCS) and Greenhouse Gas Assessment (GHG) (Montrose Environmental) and High Conservation Value (HCV) (Digby Wells, led by Philip Patton (ALS15041PP)), to meet the requirements of the RSPO's New Planting Procedure (NPP). The assessments have been done covering the entire Makpele chiefdom as this is considered to be important, due to the proximity to the Gola Rainforest National Park. Out of the 41.218 ha, 25.293,13 ha has been identified as HCV conservation area (through the HCV assessment). From the area identified as HCVs approximately 10.185 ha has been identified as High Carbon Stock forest area by the HCS assessment. The company plans to develop up to 7.500 ha into an oil palm

plantation (hereafter refereed as Zimmi plantation) in the next five years, and to support independent smallholders in the development of 2.500 ha (within the concession area).

Værsa Partners was appointed to conduct a land use study and a feasibility study of the site and determine whether it would be economically viable. Værsa Partners team conducted a site visit from 30th November 2014 to 14th December 2014 to determine the economic feasibility of the project. The study concluded the project is feasible, and that of the total chiefdom area of 41.218 ha, consists mainly of shrub land 42,44%, forests is 29,4%, rivers is 8,1%, swamps 6,7%, open areas 5,9% with remaining land consisting of existing roads, settlements, oil palm and cultivated area.

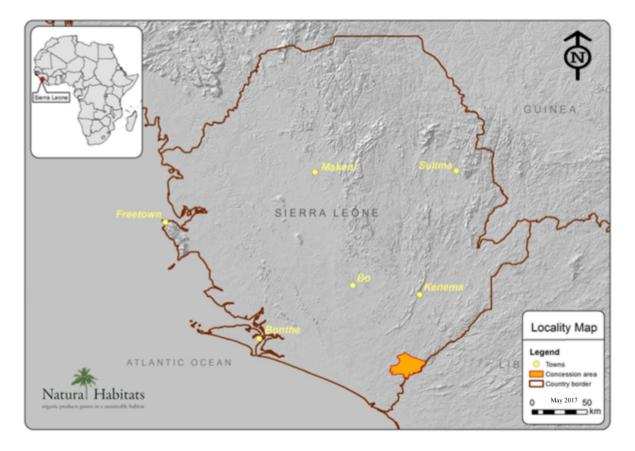


Figure 1 Location of Concession Area in Pujehun District, Southern Province, Sierra Leone

### 2 ASSESSMENT PROCESSES AND METHODS

#### 2.1.1 HIGH CONVERSATION VALUE ASSESSMENT

Digby Wells Environmental was commissioned to conduct the High Conservation Value (HCV) assessment for Roundtable for Sustainable Palm Oil (RSPO) certification. The HCV Assessment for the Zimmi plantation has been peer reviewed and passed the HCVRN quality control requirements. The assessment was steered by the general guidance of HCV assessments (Brown et al., 2013) and the Pro-Forest initiative (2012) using a step-wise screening approach.

Digby Wells Environmental is a South African company with international expertise in providing environmental and social services to South African and international clients, with a focus on the mineral resources and energy sectors in Africa.

#### Dates of Assessment

The field investigations for the HCV assessment took place from the 19th to the 23rd of November 2015, following a screening assessment on the 19th to the 21st of October 2015. The final report was delivered in April 2016, and then approved by the HCV Network in the same month.

### Assessors and Credentials

Three experts conducted the HCV assessment:

Philip Patton worked as the Manager of the Biophysical Department at Digby Wells and is an accredited HCV Assessor (ALS15041PP). He holds a BSc Hons in Environmental Science from the University of Cape Town, and a BSc in Geology and Geography & Environmental Management from the University of Port Elizabeth. His fields of expertise are the Ecology and the Ornithology. On the HCV assessment, he was in charge of the study of the Terrestrial Fauna and the Lead Assessor.

Russel Tate holds a Master's degree in aquatic health from the University of Johannesburg. His field of expertise is the Aquatic Ecology. That was his contribution to the HCV assessment. Cristal Rowe, she is specialized in flora and wetland ecology. She achieved a BSc in Botany and Geology and a BSc Hons in Botany at Nelson Mandela Metropolitan University. Her fields of expertise are the Flora and the Wetland Ecology. That was her contribution to the HCV assessment.

### Assessment Methods

Digby Wells determined the area of influence for the project and identified the HCV Management Units (MU's) inside the area. The study identified the key social and biological features; using three specialist assessments:

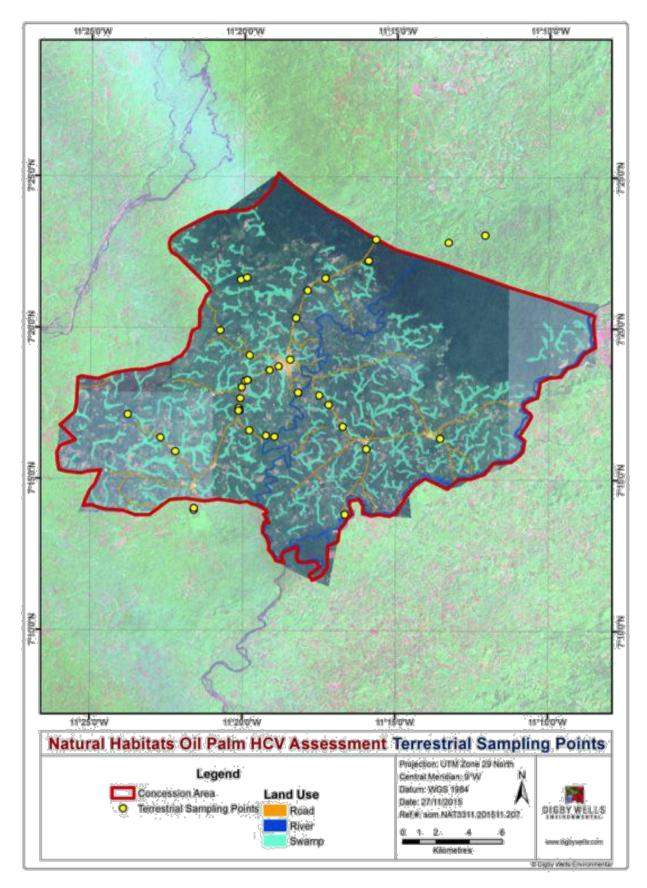
- Flora and Fauna;
- Aquatic Ecology;
- Ecosystem Services.

The studies for the different assessments were conducted in conjunction. The target areas were identified based on the screening assessment and aerial imagery. (Figure 2) The focus areas were chosen based on the presence of intact habitats and the propensity to meet species diversity and included the following:

- The Gola Rainforest National Park area adjacent to the concession area;
- Areas of fragmented natural forest in the concession area;
- Riparian zones and wetlands.

*Vegetation:* For the vegetation survey and ecosystem services identification, the method used is based on a modified Rapid Botanical Survey sampling technique. Random plots were taken throughout the focus areas to record species encountered, vegetation composition, species dominance and the presence of alien plant species. The purpose of the vegetation assessment is to ascertain the presence of HCV triggers from a vegetation and flora point of view.

*Faunal:* Concerning the faunal survey, desktop studies and site assessment were undertaken by INTEGEMS, the results have been used by Digby Wells to base the assessment. The bird survey made by Digby Wells is based on a transect surveys in different avifauna habitats, such as closed forest, open forest, riverine habitats, farms, and swamps. The birds encountered or noted during the survey, the birds listed in previous records and the list of rare and endangered species were used to conclude on the study. The mammal assessment is the result of sighting and the use of ecological indicators (scats, tracks and habitats such and burrows and dens). *Aquatic*: The aquatic ecology assessment was based on a systematic water quality measures and a census of the availability and diversity of habitats. The methods used for the assessment are set out by Bain and Stevenson (1990), Vannote et al. (1980), and Gerber and Gabriel (2002). The assessment and description of the habitat in this study has been used to ascertain the potential presence of HCV/Rare, Threatened and Endangered (RTE) taxa.



**Figure 2 Terrestrial Sampling Points** 

### 2.1.2 ENVIRONMENTAL AND SOCIAL IMPACT ASSESSMENT

Integrated Geo-information and Environmental Management Services (INTEGEMS) was contracted to undertake an Environmental, Social and Health Impact Assessment (ESIA) of the development, based on the assumptions of up to 15.000 ha of organic oil palm plantations (up to 10.000 ha own plantation, and up to 5.000 ha of out growers) and processing facilities (mill and associated infrastructure).

### Dates of Assessment

Scoping visits took place form the 12th to 15th June 2015, the scoping (stakeholders' consultation) workshop and advertising was held on Saturday 7th November 2015. The final report was delivered on the 4<sup>th</sup> of March 2016. In July 2016, the Environmental Protection Agency of Sierra Leone approved the license of the ESIA.

### Assessors and Credentials

The INTEGEMS ESIA Project Team has been put together to have a mix of international specialists that have extensive experience in managing ESIAs for large developments, including palm oil planting and milling projects, to IFC and other international standards. INTEGEMS is supported by extensive resources and expertise from a network of associates and partners and draws upon a wide range of technical specialists and strategic partners to contribute to and collaborate on the ESIA.

Julius Mattai (Project Manager) was responsible for the management of INTEGEMS ESIA Team and the Project in terms of budgets, deliverables, client liaison and specialist coordination. He lead the sections of air quality, noise, GIS and geology.

Professor Aliyadeen Alghali was responsible for the overall directorship of the Project and the socio-economic studies of the ESIA.

Alpha Mansaray was responsible for quality assurance/quality control (QA/QC) and overall data and information management of the Project.

Jusufu Moiwa was responsible for assisting with the socio-economic studies of the ESIA.

Edward Aruna was responsible for the ecological (flora and fauna) and biodiversity studies.

Ibrahim Kamara and Sylvester Tucker were both responsible for coordinating all the teams and providing assistance to the ESIA Team in terms of budgets, deliverables, and client liaison and specialist co-ordination.

Dr Sharka Sannoh is responsible for the overall management and technical aspects of the Hydrology and Geohydrology specialist studies, modelling and deliverables.

Dr Eldred Taylor is responsible for the overall management and technical aspects of the air quality specialist studies.

### Assessment Methods

The methodology followed by INTEGEMS is based on the EPA act 2008. That method is applicable for the project since the section 25 of the act precise that an EIA in required for large-scale agribusiness activities; this is relevant for oil palm plantation and mill. The method used is a three-step process:

**Step 1:** Is a scoping to determine the scope of the environmental assessment and of the factor to be considered. All the parties involved must be allowed to give their interest and concerns about the project. The result of this scoping is the definition of the Terms of Reference of the ESIA. The scoping was done in two times. A first team of four experts came from the 12th to the 15th of June 2015. The purpose of that meeting was to identify the site and understand it. On a second time, a scoping workshop was organized in Zimmi town court barray. Was invited, by INTEGEMS, to the workshop all the major stakeholders of the Chiefdom. This was an open meeting and anyone willing to participate and speak was welcome. The list of meetings and consultations can be found in Table 2.

**Step 2**: Is the ESIA study itself. The study is based on the Terms of Reference (following RSPO and International Finance Corporation standards. The purpose of this study is to consider all the factors required by the EPA and to consider all the interests and concerns of the stakeholders as reported during the scoping. The ESIA has also to consider the section 26 of the EPA act 2008 that indicates the area to be considered.

Climate	Gender relations	
Air quality	Vulnerable groups	
Noise	Infrastructure	
Hydrology and hydrogeology	Community health and sanitation	
Biodiversity (flora and fauna)	Education	
Socio-economics	Land ownership and land use	
Population demographics	Food security of affected community	
Race, ethnicity and language	Archaeological and cultural heritage	
	resources	

During the ESIA study data were collected in the following categories:

The social data were recorded through interviews realized in various villages of the Chiefdom, spread in the different sections.

**Step 3:** Is the review of the ESIA by the EPA. The report was published in a gazette and circulated to professional organizations for reviewing. The ESIA was approved by the Environmental Protection agency of Sierra Leone in July 2016.

### 2.1.3 LUCC ANALYSIS

NHSL received the concession area with a nursery (19,6ha) and a plantation (216 ha) which were cleared before the HCV assessment was approved by the HCV Network. RSPO requires that for every management unit that has had clearing without prior HCV assessment, a Land Use Cover Change (LUCC) analysis must be submitted for the entire management unit. The objective of the LUCC is to analyse and classify land use and land cover status; identify land use changes on Natural Habitats (SL) Ltd.'s concession, plantation, and nursery prior to the HCV Assessment Study.

### Dates of Assessment

May 2017.

### Assessors and Credentials

Philip Patton is a Director for Montrose Environmental. He is also a licensed High Conservation Value Assessor (ALS15041PP) and has conducted HCV assessments, biodiversity assessments, environmental impact assessments and audits in Europe, the Middle East and throughout Africa. Mr Patton is also an experienced ornithologist, and a registered Professional Natural Scientist (400029/14). He has over 18 years of consulting experience in ecological assessments and environmental auditing within the mining, agriculture, and renewable energy sectors as well as other similar industries. Mr Patton holds a BSc Hons in Environmental Science from the University of Cape Town, and a BSc in Geology and Geography & Environmental Management from the University of Port Elizabeth.

### Assessment Methods

Remote sensing image classification is a complex process which involves many steps, including the determination of a land cover classification system, collection of data sources, selection of a classification algorithm, extraction of thematic information, and accuracy assessment. In humid tropical forest environments, such as Sierra Leone, cloud cover is a major problem in working with optical remotely sensed data. While remote sensing methods are suitable in general for the LUCC, the use of Landsat images in the tropics for the monitoring and modelling of land-cover changes has been restricted due to the influence of cloud cover.

Landsat 5 and 8 satellite images were processed using ERDAS Imagine® and ArcGIS® software and subject to on-screen analysis and differentiation for the land cover types and land uses. A multistage visual technique was used based on an on-screen interpretation to directly digitize land cover units. The Landsat 5 and 8 images were displayed as false colour composites using various bands; e.g., 3 (0,63-0,69  $\mu$ m, red), 4 (0,76-0,90  $\mu$ m, near infrared) and 5 (1,55-1,75  $\mu$ m, mid-infrared); the combination of the selected channels was displayed on the screen according to the scheme with bands 5-4-3 displayed as red, green, and blue, respectively. Various digital image processing were employed: contrast enhancement, rationing method, and supervised classification. The image classification process involved conversion of multi-band raster imagery into a single-band raster with a number of categorical classes that relate to different types of land cover and land use.

To assist in the interpretation and to validate the final product, technicians compared images with high resolution images from Google Earth, when available. In addition, images were overlaid with other layers of information, such as population centres, roads and existing administrative boundaries and previously conducted studies of land cover change in the Project area. Ground truth data and Landsat image data were used in the training sample. The ground truth data were collected by INTEGEMS during a field work in November 2015.

### 2.1.4 FEASIBILITY ASSESSMENT

NHSL engaged Værsa Partners to conduct a soil, land used and agriculture feasibility assessment in the area of concession.

### Dates of Assessment

The assessment team conducted a site visit from 30th November 2014 to 14th December 2014. With the final feasibility assessment delivered in December 2014.

### Assessors and Credentials

Suriya Moorthy, Senior Executive Director, is Værsa Partners' Principal Consultant and heads the Agri-Business Consulting Practice in Malaysia, South East Asia, Oceania, South/Latin America, and Africa.

Deepak Singh, Principal, brings with him experience from his time at a leading Strategy Consulting firm. His experience in the Agriculture sector include new site feasibility studies, buy side commercial and technical due diligence, developing sustainability manuals, company policies and procedures for finance, human resources, procurement, yield improvement analysis, good agricultural management practices manuals and implementation.

Assessment Methods

The feasibility report was prepared based on the information gathered from satellite imagery, site analysis, data supplied to assessors and oral representations made to the assessors by the management of Natural Habitats Group, these are subject to the limitations and key assumptions given in the final feasibility report.

### 2.1.5 GREENHOUSE GAS ASSESSMENT

The revised Roundtable on Sustainable Palm Oil Principles and Criteria (RSPO) (2013) has a criterion 7.8 requiring that new plantation developments are designed to minimise net greenhouse gas emissions (GHG). The first indicator for this criterion entails the identification and estimation of the carbon stock and major potential emission sources of the proposed development area. The second indicator requires new developments to have plan to minimise greenhouse gas (GHG) emissions which considers the avoidance of land areas with high carbon stocks and consideration of sequestration options. A High Carbon Stock (HCS) assessment has been conducted based on HCS approach to map potential high carbon stock areas. Montrose International in global consultancy company which works with a diverse client base throughout Africa and Asia in order to facilitate sustainable business whilst enhancing local, regional, and global environmental and social integrity. Through their specialist division, Montrose Environmental, was commissioned by Natural Habitats to conduct a High Carbon Stock (HCS) assessment and produce the subsequent GHG assessment using this HCS data. The HCS and GHG assessments will support Natural Habitats to reduce greenhouse gas emissions, where possible, to work with communities in protecting and conserving viable remnant natural forest patches in the concession, and to fulfil the no deforestation requirement as a part of the company's commitment to sustainable palm oil production.

### Dates of Assessment

The HCS assessment follows on from an HCV assessment that was completed in January 2016. Montrose Environmental was contracted to perform the High Carbon Stock Assessment. The field investigations for the HCS assessment took place from the 8<sup>th</sup> to the 14<sup>th</sup> of March 2017. With final report being delivered on the 10<sup>th</sup> of May 2017. Additional information for the HCS assessment was obtained from the Project's Environmental and Social Impact Assessment (ESIA) (Integems, 2016).

Following the completion of the High Carbon Stock Assessment, the Greenhouse Gas Assessment was conducted by Montrose Environmental with the same assessor as the HCS Assessment, the GHG Assessment was completed during May 2017. With the final report being delivered on the 17<sup>th</sup> of May 2017.

### Assessors and Credentials

Name	ALS Licence	Organisation	Role	Expertise
Phillip	Provisional	Montrose	Lead Assessor	Environmental auditor,
David	registration:	Environmental	for GHG	ecosystem services,
Patton	ALS15041PP		Assessment and	conservation, and
			HCS	biodiversity.
			Assessment	
Christopher	Not yet	Montrose	Senior HCS	Forestry, community
Fell	registered	Environmental	Assessment	forestry, stakeholder
			Consultant	engagement,
				ecosystem services
				assessment,
				conservation, and
				biodiversity planning.

### Assessment Methods

The HCS assessment was based on the HCS Approach as developed by Greenpeace, The Forest Trust and Golden Agri-Resources Ltd., and the Version 1 of the HCS Forest Patch Analysis Decision Tree. Although the HCS survey focused on the concession, the area of influence was deemed to be the concession area and immediately adjacent area including the southern boundary of the GRNP and the leakage belt. The HCS approach combines carbon and biodiversity conservation, as well as community rights and livelihoods. Only areas that contain low carbon, such as shrub and grassland could be considered for conversion into plantations. This means that areas with young regenerating forest and secondary forest, which contain more carbon and biodiversity, are tagged for conservation.

The carbon stock map generated was then integrated with other conservation set asides identified during HCV assessment. The integrated map served as a guide to project emission from land use change and projecting GHG emission from different development scenarios. These scenarios were both modelled using RSPO's New Development Calculator Excel, in order to show the overall difference emissions, and give reasoning towards the chosen scenario. The final GHG emission estimation is based on choosing the optimum scenario for ensure a low emission development is established. The final emissions table for the chosen scenario is shown in Table 21.

### **3** SUMMARIES OF FINDINGS

### 3.1 ENVIRONMENTAL AND SOCIAL IMPACT ASSESSMENT

### 3.1.1 POSITIVE AND NEGATIVE ENVIRONMENTAL EFFECTS

 Table 1 With List of Potential Positive and Negative Environmental Effects

Potential Positive and Negative Environmental Effects				
Type of Impact	Positive	Negative		
Nursery Development and Maintenance	Biomass generation	Loss of habitats of diverse species of flora and fauna – ecological Impacts Air pollution – open burning of the biomass Air quality deterioration and noise nuisance Water scarcity Water pollution – use of agro-chemicals and sewage		
		generated from workers Pest infestation – presence of the biomass in stage of degradation Traffic Hazardous substances		
Plantation         Development		Receiving water quality deterioration and change in local hydrology Air quality deterioration Noise nuisance Solid waste management issues Loss of biodiversity Threats to resident crops Soil stability and erosion Impact on soil fertility and acidification Sanitation problems Aesthetics and visual intrusion Occupational health and safety issues Removal of cultural sites Biomass generation and CO2 balance Ecological impacts - Loss of habitats and species Impacts on air due to the open burning of the biomass Impacts on hydrological and drainage system Water pollution due to agro-chemical usage Water and soil pollution due to hydrocarbons Water pollution due to sewage from base camps Impacts on soil – Soil erosion and degradation Pest infestation Transportation (FFB and palm oil) and traffic Waste management		

Mill Engilition		Occupational health and safety issues			
Mill, Facilities		Occupational health and safety issues			
and Supporting		Change in topography			
Infrastructure		Loss of soil resources			
Construction		Noise pollution			
		Air Pollution			
Plantation		Biodiversity management issues			
Operation		Pest infestation			
		Solid waste management issues			
		Soil degradation			
		Food security			
		Occupational/public health and safety issues			
Mill Operation		Air pollution			
1		Exhaust emissions from the combustion of the palm oil fibre			
		and nutshell obtained from the process and used to fuel			
		furnaces in order to supply electric energy for the mill.			
		Exhaust emissions from the combustion of the stand-by			
		fossil fuel generators.			
		Exhaust emissions from the transportation of FFB to the mill			
		for processing from the plantation by trucks.			
		Exhaust emissions from the transportation of Crude Palm Oil			
		(CPO) for export or to the market by third party trucks.			
		Emissions into the air of methane (chiefly but also some			
		CO2) from the shallow ponds as a result of digestion by			
		anaerobic and some aerobic bacteria of the POME.			
		Possible use of Ozone Depleting Substances (ODS).			
		Impacts on water and surface watercourses			
		Impacts on soil			
		Water security			
		Water pollution and effluent management issues			
		Impact on downstream water users			
		Waste management issues			
		Noise nuisance			
		Aesthetics and visual intrusion			
		Public health and safety issues			
		Chemicals management			
		Emergency situations			

## 3.1.2 SOCIO-ECONOMIC IMPACTS TO COUNTRY, REGION, AND LOCAL COMMUNITIES

The area of socio-economic influence is considered to be 5 km around the plantation based on a review of the population and economic assets likely to be influenced by the Project. This zone covers the Sorogbema Chiefdom in the south, Gallinasperi Chiefdom in the west, Barri Chiefdom in the north-west, Tunkia Chiefdom in the North, and the Republic of Liberia in the east.

The communities in the Project area have poor access to water sources, limited sanitation services, and limited provision of power for lighting or cooking and sub-standard housing. The access and provision of basic health services are major concerns in most of the communities covered by the scoping site visit and a requisite condition for a healthy work force. Significant health threats include HIV/AIDS, malaria and cholera, intestinal worms, typhoid and dysentery. The recent outbreak of Ebola Virus Disease (EVD) has also impacted on the Project area (and the entire Sierra Leone) affecting both people and health service provision.

Agriculture is a very common occupation within the Project area. As was revealed by the farmers during the Scoping visit, areas cultivated range from about 1 acre (0,4 ha) to 100 acres (40,4 ha) in size, depending on the type of crops cultivated. Poultry (chicken and ducks), sheep and goats are the livestock reared within the Project area. These livestock are mostly reared by free range feeding, being let loose in the morning, and confined late in the evening. Fishing is mainly carried out in the Mahoi, Yebo, Mano, Majei, Konjajei, Yambase and Mosakpa rivers and, in streams at close proximity to the settlements. Hunting is limited to the use of traps and dogs rather than guns whose use is prohibited.

Artisanal mining is not a very common land use activity but is also undertaken in the Project area. Diamond is the mineral mined and the mining locations are inland valley swamps (IVS), the bed of the rivers Mahoi and Mano, river terraces (i.e. alluvial mining), and uplands. Recreational facilities in most of the settlements mainly comprise of football and athletics. Crafts persons were evident in the form of carpenters, masons, tailors, weavers (of fishing nets (Baimbay), country clothes, winnowers, baskets, hammocks, and mats).

Women are under-represented in almost all agricultural and non-agricultural employment fields. Gender parity in senior positions is particularly low. Children and women are the most vulnerable and constitute the most powerless and poorest groups in the rural communities and in the Chiefdom, especially as these bear the heaviest burden of acute poverty and deprivation. The development of the plantation and processing phase will require labour and new job opportunities could be accomplished if the company endeavours to offer employment to indigenous citizens of these communities. The employment of locals in the farming, milling and other processing operation will improve the standard of living of the locals and multiplying effect in the region. The creation of jobs will lead to increased income, expenditure, and investment enhancement. The benefits of those who are employed will lead to the ability to provide more for family members, which will have multiplying effect in the Project area and within the region; a buffer in the case of the changing economic circumstances.

Expectations concerning what the project will offer the local communities (especially the youth) as well as the region could be unrealistic. People have the impression that once the processing project opens, there will be an immediate increase in development in their communities and an increase in their standards of living. If these expectations are not realized conflict will most probably occur. In order to minimize the negative impacts of unrealistic or unmet community expectations, it is recommended that an ongoing stakeholder engagement plan combined with a transparent and appropriately scaled community development plan be implemented.

### 3.1.3 SOCIO-ECONOMIC IMPACTS IN RESPECT OF EMERGENT COMMUNITIES

### Impact: Job opportunities/employment of local residents

Pre-mitigation Significance: Moderate positive

Recommended Mitigation/Enhancement: The optimum benefits of the impacts will be realized if the following recommendations are taking into consideration:

- Natural Habitats shall liaise with Makpele Chiefdom in developing an employment strategy so that the affected communities will be given priority.
- There will be improvement in agricultural and other technical skills through experience that will be acquired on the job and training programmes provided by the intending company.
- Women shall be given equal employment opportunities.

Post-mitigation Significance: Moderate positive

### **Impact: Smallholder scheme**

Pre-mitigation Significance: Moderate positive

Recommended Mitigation/Enhancement: In order to realise the optimum benefits and mitigate the potential negative impacts, the following are recommended:

- Directly affected communities within the project area who do not benefit from employment opportunities shall be considered for the out-growers scheme if they own oil palm plantation.
- It is the responsibility of both parties to ensure that the cultivation of other food crops is not neglected as a result of the regular cash flow from the scheme.
- There shall be education and training on mismanagement of resources meant for the out-growers' scheme being used for other food crop cultivation such as pesticides, fertilisers.
- Sensitisation shall be done for out-growers on the consequence of food security and the implications of
  neglect of the cultivation of other food crops for oil palm as a result of regular cash flow from the scheme.

Post-mitigation Significance: Moderate positive

### **Impact: Improvement of local skills**

Pre-mitigation Significance: Moderate positive

Recommended Mitigation/Enhancement: In order to realize the optimum benefits of such training skills, the following are recommended:

A detailed health and safety policy including operational health and safety management plans and training
modules should be developed for the oil palm project. This task is the sole responsibility of the health and
safety department that will be set up by Natural Habitats. The health and safety policy and training, which
should include community outreach.

Post-mitigation Significance: Moderate positive

### Impact: Enhanced access to markets for the local farmers

Pre-mitigation Significance: Moderate positive

Recommended Mitigation/Enhancement: By being employed by Natural Habitats either directly or indirectly (smallholder scheme), they will gain access to an international market for CPO, as NHG exports CPO to the EU and the US, and these markets would have otherwise been closed to the local farmers.

Post-mitigation Significance: Moderate positive

### Impact: Loss of or reduced access to agricultural land livelihood assets

Pre-mitigation Significance: Minor negative

Recommended Mitigation/Enhancement: In this regard, it is recommended that:

- The affected people be given priority for job opportunities.
- The affected people should be given priority for improved agricultural and/or livestock training skills.
- The affected people shall be considered for sensitization or training programme on how to access and manage micro-credit facility scheme.

The aforementioned is to ensure that the affected people have some alternative source(s) of livelihood.

Post-mitigation Significance: Minor negative

### Impact: Potential conflict from issues related to labour

Pre-mitigation Significance: Moderate negative

Recommended Mitigation/Enhancement: The project will lead to disruption of the socioeconomic structure and dynamics functioning in the communities of the project area.

It is recommended that:

- Natural Habitats will develop and implement a transparent recruitment, employment, purchasing of FFB, and terms of payment policy.
- Locals will need to benefit in terms of employment opportunities they are qualified for.
- Natural Habitats compensate project affected persons (PAPs) by giving them preference to income-earning
  opportunities over other individuals.
- The proponent should implement a training programme to build the capacity of the locals linked to target the phased replacement of expatriate staff with nationals.

### 3.1.4 ISSUES RAISED BY STAKEHOLDERS AND ASSESSOR'S COMMENTS

Public Consultation and Scoping workshop held at Zimmi Court Barray, Jendema Road, Zimmi Town, Makpele Chiefdom, Pujehun District, on Saturday 7 November 2015 from 09:00-16:30. Attendees

<u>Momodu Maluway</u>, Chiefdom Speaker of the Makpele Chiefdom, on behalf of Makpele Chiefdom and the Paramount Chief

Sadiq Sillah, Pujehun District Chairman,

<u>Saffa Monya Tamu</u>, Paramount Chief of Makpele Chiefdom Honourable Sidi Tunis, Member of Parliament for Constituency 91

### **INTERGEMS** team

Peter Pijpers, Representative of NH Sierra Leone.

The biggest concern raised by Hon. Tunis Member of Parliament for Constituency 91, was that Natural Habitats would force the people for their properties, and that the lease agreement would not suit the people. He reiterated that he is not against any development for his people and he is not against Natural Habitats specifically, but he wants Natural Habitats to do what the people want as their lands are their major livelihood portfolio.

Natural Habitats confirmed and committed one more time to the following:

- Natural Habitats would not use individual or communities' lands without their willingness and agreement.
- ESIA is being undertaken in accordance with the requirements of the Environmental Protection Agency - Sierra Leone (EPA-SL) and other relevant international guidelines
- Workshop provides a platform and an opportunity for the local communities to join representatives of the NH (SL) Ltd and the ESIA Project Team, including other stakeholders, to make suggestions, ask questions, learn/understand more about the Project and its socio-economic and environmental impacts/benefits and share any views or concerns.

There is relatively clear support for the Project, though pockets of communities are still adamant to support the Project. However, there are also expectations that the Project will provide tangible benefits in the form of job provision, economic and community development. It is also expected that potential adverse impacts will be predicted and prevented or mitigated through the ESIA process and studies. Consultation with the Gola Rainforest authorities was particularly important so every effort is made to ensure compliance with local and international biodiversity conservation requirements.

### Meeting and Public consultation with the Environmental Protection Agency, Sierra Leone (EPA-SL) Date: 23 November 2015

EPA representative concerns were the following:

- Is the 25 years lease only for Makpele Chiefdom?
- The MAFFS's guidelines about the percentage of land that should be taken have been fully consulted.
- Are the buffer zones limited to rivers, wetlands and streams only?
- Has the oil palm nursery been set up and what types of agro-chemicals are currently used?
- Has the Ministry of Water Resources been considered?
- Will wastewater be returned to river bodies rivers, streams and/or lakes?
- Has NH considered the cumulative impact from other projects working in the Chiefdom and Pujehun District; for example, Kingho Mining activities.
- Are there communities within the plantation? Are they aware and in agreement with the Project?
- Has NH considered the livelihood of the communities?
- Has NH considered inland valley swamps (IVS) and upland swamps for farmers?
- Is NH directly involving the local authorities in the Project?

In response to the aforementioned concerns and questions expressed by the EPA-SL staff (PL and SK), Natural Habitats and INTERGEMS confirmed:

- The 25 years lease is for Makpele Chiefdom only but excluding the Gola Forest area. Natural Habitats explained that the original 1-km buffer zone around the Gola Forest areas has now be expanded to 4-km.
- Natural Habitats also confirmed that there are local communities within the oil palm plantation and that they are aware and in agreement with the NH Oil Palm Project.
- NH has taken into consideration the livelihood of the local communities but also expressed that the NH is concerned about whether NH can find 2.000-3.000 employees from within Makpele Chiefdom as the Chiefdom is devoid of highly educated and skilled youth.
- NH has so far taken up 20-30% of the land and that rice farming is encouraged. Consultations have revealed that rice farming, fishing and hunting are common.
- Families were asked for their consents when leases are less than 10 years. He also confirmed that NH is closely working with the Pujehun District Chairman, local authorities, Section Chiefs and Speakers, including MDAs. It was also confirmed that a Grievance Mechanism has been put in place and is well established and plays a key role in the successful implementation of the Project.
- A nursery has been set up in Manjama and another is ongoing. Natural Habitats pointed out that NH uses purely organic inputs with no agrochemicals. It was clarified that the Ministry of Water Resources have been contacted and informed and that NH will continue to reach out to all the relevant MDAs.
- It was explained that no untreated wastewater will be returned to rivers and streams. NH does not intend using water from the Mano River and Mahoi River for oil processing due to mining activities upstream of these rivers.

#### Table 2 List of Meetings and Consultations

Group/Organization Name	Issues Discussed	Place of Meeting	Date
Paramount Chief & Council	Introduction of Project Team, Natural Habitat, the Project; the ESIA process; history of the lease agreement; support for the project in two sections of the chiefdom; the issue of the 4km buffer zone; potential impacts of the project and benefits.	Paramount Chief's compound	14/06/2015
Section Chiefs	Introduction of Project Team, Natural Habitat, the Project; the ESIA process; support for the project in two sections of the chiefdom; Project potential benefits and recipients in Kengo & Seitua sections.	NH Compound	13/06/25015
Medical Workers	Introduction of Project Team, Natural Habitat, the Project and stage of ESIA; perceptions of the project; potential concerns for the project.	NH Compound	13/06/2015
Youth Representative	Introduction of Project Team, Natural Habitat, the Project and stage of ESIA; perceptions of the project; potential concerns and support for project.	NH Compound	13/06/2015
Market Women	Introduction of Project Team, Natural Habitat, the Project and stage of ESIA; perceptions of the project; potential concerns for the project.	NH Compound	14/06/2015
Women's Group	Introduction of Project Team, Natural Habitat, the Project and stage of ESIA; perceptions of the project; potential concerns for the project.	NH Compound	13/06/2015
Security Personnel	Introduction of Project Team, Natural Habitat, the Project and stage of ESIA; security concerns of the locality; perceptions of the project; potential security concerns for the project.	NH Compound	14/06/2015

Miner's Group Representatives	Introduction of the Project Team, Natural Habitat, the Project and stage of the ESIA; Representatives raised concerns on the lack of discussion or interaction with them on the proposed activities of NH; concerned about the future of their activities in the concession area given that they do not have an agreement with NH; requested for further meeting to iron out differences and/or areas of conflict; NH representatives confirmed they will not interfere with mining areas.	NH Compound	14/06/2015
Grievance and Development Committee	Presentation of the Project Team, the Project and stage of the ESIA; group pleaded for NH's cooperation for the smooth implementation of the project; proper wastes management plan to address wastes issues once the plantation is established and the mill becomes operational; requested for Legal aid that will guide and assist them in their mitigation efforts; advised that in the interim NH to concentrate on planting in Seitua and Kengo sections, the two sections that have already given consent for the project to go ahead while stepping up education and sensitization in Samagbe and Selimeh sections to get them to give their full compliance.	NH Compound	13/06/2015
Provincial Secretary's Representative	The office is aware of the dissention within Makpele Chiefdom over the Lease Concession of NH; Mediation of conflicts involving the Provincial Secretary's and District offices in Makpele Chiefdom to settle disputes amongst the Paramount Chiefs, section chiefs, community stakeholders and NH; emphasis on the need for better dialogue between NH and the communities, better communication and sensitization programmes to be mounted by NH for community stakeholders and the Gola Rainforest management and staff.	District Office, Bo	15/06/2015

Gola Rainforest National Park Management	Introduction of Project Team, the Project and stage of ESIA; discussed GRNP's relationship with NH; relationship with Forest edge communities; the cautionary letter sent to the Paramount Chief from the GRNP on the development of a plantation inside a 4km buffer belt.	GRNP Office, Kenema	15/06/2015
Councillors Ward 321 & 322	$\mathbf{F}$		14/06/2015

List of legal documents, regulatory permits and property deeds related to the areas assessed

- The Environment Protection Agency (EPA) Act (Act No. 8 of 2008) established in 2008 and revised in 2010
- The National Environmental Policy 1994
- The Draft Forestry and Wildlife Sector Policy for Sierra Leone 2003
- National Lands Policy 2005
- Provinces Lands Act (Cap 122) Leasing Land
- Forestry Act 1988
- Local Government Act 2004
- The Wildlife Act 1972
- Equator Principles (EP)
- Roundtable on Sustainable Palm Oil (RSPO)

### International Policies, Guidelines, Standards, and Conventions

- The World Bank Safeguard Policies
- International Finance Corporation (IFC) Performance Standards
- Environmental, Health and Safety (EHS) Guidelines
- Equator Principles
- Roundtable on Sustainable Palm Oil (RSPO)

### International Agreements and Conventions

- UN Convention on Law of the Sea (UNCLOS)
- UN Convention on Biological Diversity (UNCBD)
- Cartagena Protocol on Bio safely. To the Convention on Biological Diversity (Cartagena Protocol)
- Convention on Wetlands of International Importance (RAMSAR Convention)
- Convention on International trade in Endangered Species of Wild Fauna and Flora (CITES)

- Convention on the Conservation of migratory Species of wild Animals (CMS Convention)
- UN Convention to Combat Desertification (UNCCD)
- UN Framework Convention on Climate Change (UNFCC)
- Kyoto Protocol to the UN Convention on Climate Change (Kyoto Protocol)
- Bamako Convention on the ban of the Import into Africa and the Control of Trans-Boundary Movement and Management of Hazardous Wastes within Africa. (BAMAKO Convention)
- Convention for Cooperation of the Protection of the Marine and Coastal Environment of West and Central Africa region. (ABIDJAN Convention)
- Basel Convention on the Control of Trans-Boundary Movements of Hazardous wastes. (BASEL Convention)
- Convention on the Prior Informed Consent procedure for Certain Hazardous Chemicals and Pesticides in International trade. (Rotterdam (PIC) Convention.)
- Convention on Persistent Organic Pollutants. (Stockholm (POPs) Convention)
- Convention on the Protection of the Stratospheric Ozone Layer. (Vienna Convention)
- Montreal protocol on Substances that Deplete the Ozone Layer
- (MONTREAL Convention)
- Convention on the Protection of Cultural and Natural Heritage (World Heritage Convention)

### 3.2 HIGH CONSERVATION VALUE ASSESSMENT





## Natural Habitats (SL) Oil Palm Concession HCV Assessment: Public Summary Report

### Date: 7<sup>th</sup> April 2016

Digby Wells and Associates (International) Limited (Subsidiary of Digby Wells & Associates (Pty) Ltd). Co. Reg. No. 07264148. Henwood House, Henwood, Ashford, Kent,

- TN24 8DH, United Kingdom Tel: +44 123 363 1062, Fax: +44 123
- 361 9270, info@digbywells.com, www.digbywells.com
- Directors: AJ Reynolds, GE Trusler (C.E.O) (South African)

Table 3 HCV Assessment Details

HCV Assessment Details				
Date of Report:	7 <sup>th</sup> April 2016			
Lead Assessor:	Philip Patton			
Licence Type:	Provisional registration: ALS15041PP			
Contact No.:	Tel: (011) 789 9495			
Location of Assessment:	Zimmi Town, Makpele Chiefdom, Sierra Leone			
Organisation commissioning HCV Assessment	Natural Habitats			
	Organic Products Grown in a Sustainable Habitat			
	Heemraadssingel 188, 3021 DM, Rotterdam   The Netherlands			
	M: +31-6-30 632 967  E: janhein@natural-			
	habitats.com			
Size of Assessment Area:	41.218ha			
Total Area Designated as HCVMA	25.293,13ha			
Current Land Use of Assessment Area:	Subsistence farming and oil palm.			
	Planned oil palm plantation for Natural Habitats intended for RSPO certification.			
Certification Scheme:	RSPO NPP certification.			
Tier Rating	Tier 1			
	A total of 25.293,13ha of HCV area was identified on site, including HCV1-6. It is recommended that 15925,32ha of shrubland (not HCV) remains as plantable area. The site is located adjacent to a protected area, namely the Gola Rainforest National Park and human settlements are present on site. Due to these factors, a peer review was conducted.			

TABLE OF CONTENTS

3.2.1 Introduction

3.2.1.1	Description of Assessment Area
3.2.1.2	Assessment Team
3.2.2	Methods
3.2.2.1	Vegetation Survey and Ecosystem Services
3.2.2.2	Faunal Survey
3.2.2.3	Avifauna
3.2.2.4	Mammals
3.2.2.5	Aquatic Ecology Assessment
3.2.2.6	Stakeholder Engagement
3.2.3	Findings
3.2.3.1	National, Regional and Landscape Context
3.2.4	HCV Outcomes
3.2.4.1	HCV 1: Species Diversity
3.2.4.2	HCV 2: Landscape-level Ecosystems and Mosaics
3.2.4.3	HCV 3: Ecosystem and Habitats
3.2.4.4	HCV 4: Ecosystem Services
3.2.4.5	HCV 5: Community Needs
3.2.4.6	HCV 6: Cultural Values
3.2.4.7	Stakeholder Engagement
3.2.4.8	HCV Management and Monitoring: See Section 7
3.3.4.9	Reference

### 3.2.1 INTRODUCTION

Natural Habitats (SL) Ltd (hereafter Natural Habitats) has commissioned Digby Wells Environmental (hereafter Digby Wells) to conduct a High Conservation Value (HCV) assessment for the proposed concession area for an Oil Palm Project in the Makpele Chiefdom, Sierra Leone.

Natural Habitats is a sustainable producer of organic and fairly traded palm oil; who work with small farm holders in Ecuador and Sierra Leone. The contact person for Natural Habitats is the Country Manager at Natural Habitats Sierra Leone Ltd., Peter Pijpers: <u>peter@natural-habitats.com</u>. Natural Habitats intend to apply for certification with the Roundtable of Sustainable Palm Oil (RSPO) New Planting Procedure (NPP).

The field investigations for the HCV assessment took place from the 19th to the 23rd of November 2015, following a screening assessment on the 19th to the 21st of October 2015. Additional information was obtained from the Environmental and Social Impacts Assessment (ESIA), compiled by Integems (2016).

The following reference documents were used to identify HCV areas:

- Brown, E., N. Dudley, A. Lindhe, D.R. Muhtaman, C. Stewart, and T. Synnott (eds.). 2013 (October). Common guidance for the identification of High Conservation Values. HCV Resource Network.
- HCV Resource Network 2015. Accessed at <u>https://www.hcvnetwork.org/about-hcvf/resources/folder.2006-09-29.6584228415.</u>
- ZSL, 2011. A Practical Handbook for Conserving High Conservation Value (HCV) Species and Habitats within Oil Palm Landscapes in West and Central Africa.

### 3.2.1.1 DESCRIPTION OF ASSESSMENT AREA

Natural Habitats has acquired a land lease concession for 99 years (the land lease is 50 years with an option to extend for 21 years + 21 years + 7 years) in the Makpele Chiefdom, with an aim to develop an organic oil palm plantation. The land lease covers about 30.700 hectares and is within the Makpele chiefdom (41.218ha). The HCS assessment has been done covering the entire Makpele chiefdom as this is considered to be important, due to the proximity to the Gola Rainforest National Park. Due to the large undertaking required for the full development of the Project, Natural Habitats requires the following:

- Nursery development seedlings are prepared for field planting and the nursery and related infrastructure are established;
- Plantation development; and
- Palm oil mill (POM) installation and operation.

The concession area is located on the border of the Gola Rainforest National Park (GRNP), south-east. A buffer of 4km has been placed around this area, which is referred to as the leakage belt. The dominant landuse in the area is subsistence agriculture, which is the basis for the livelihoods of the majority of forest edge communities (Bulte et al. 2013). The regional and local setting are presented in Figure 3 and Figure 4

respectively.

Agriculture is a common occupation within the project area, as was revealed by the farmers during the ESIA studies. Further to this, livestock are reared within the project area and fishing is mainly carried out in the rivers adjacent to settlements. Artisanal mining is not common but diamond mining does take place on the banks of the rivers Mahoi and Mano. Unlicensed logging currently takes place within forested areas of the concession.

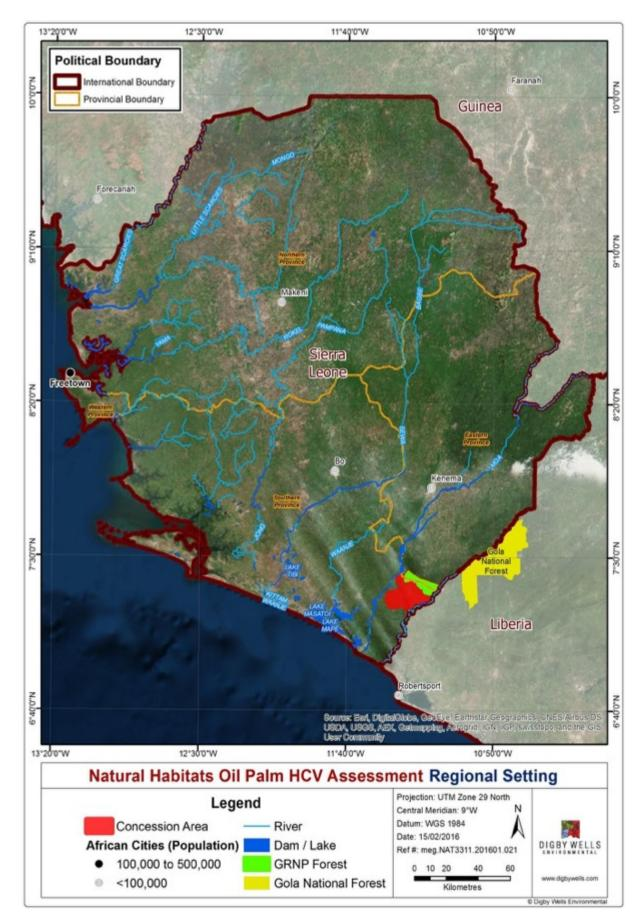
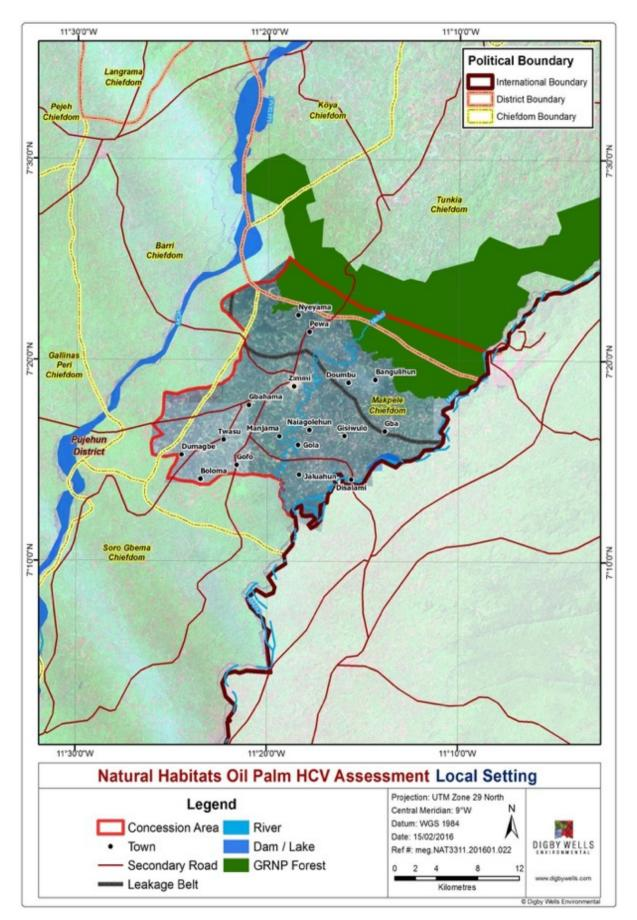


Figure 3 Regional Locality



**Figure 4 Local Setting** 

### 3.2.1.2 ASSESSMENT TEAM

The project team involved in the fieldwork and compilation of this report are listed their relevant qualifications and experience. The members involved in the Social Impact Assessment (ESIA) are listed in Table 1.

Name	Role	Expertise	Bio			
Philip	Terrestrial	Ecologist and	Phil Patton is the Manager of the Biophysical Department at Digby			
Patton	Fauna and	Ornithologist	Wells and is an accredited HCV Assessor (ALS15041PP). He ho			
	Lead		a BSc Hons (Environmental Science) from the University of Cape			
	Assessor		Town, and a BSc (Geology and Geography & Environmental			
			Management) from the University of Port Elizabeth. He is an			
			experienced ornithologist, and has been registered as a Professional			
			Natural Scientist since 2012. Phil has over 17 years of consulting			
			experience in ecological assessments and environmental auditing. He			
			has ecological and environmental working experience across Africa,			
			Europe and the Middle East and is a registered professional natural			
Russell	Aquatic	Aquatic	Russell Tate holds a Master's degree in aquatic health from the			
Tate	Ecology	Ecologist	University of Johannesburg (South Africa). Russell has completed			
			aquatic ecological assessments in several African countries including			
			Botswana, Democratic Republic of Congo (DRC), Mali, Senegal,			
			Ivory Coast, South Africa, and Mozambique with focused tropical			
			assessments in Cameroon, Liberia and Ghana and is a registered			
Co. et al	Manadation	Flora and	professional natural scientist in South Africa (100080/15)			
Crystal	Vegetation		Crystal Rowe specialises in flora and wetland ecology. She achieved			
Rowe	and	Wetland	a BSc in Botany and Geology and a BSc Hons in Botany at Nelson			
	Wetland	Ecologist	Mandela Metropolitan University (NMMU). Key experience			
	Ecology		includes ecological impact assessments, baseline vegetation			
			assessments, estuarine ecological state assessments and wetland			
			health assessments. Project experience includes various countries			
			such as: the DRC, Ethiopia, the Ivory Coast, Mali, Mozambique,			
			Sierra Leone and extensively within South Africa. Crystal is			
			competent in plant identification and is experienced in IFC compliant			
			assessments. She is also certified to complete wetland Ecosystem			
			Services and is a registered professional natural scientist in South			

#### Table 4 HCV Project Team

#### Table 5 ESIA Team

Name	Role			
Julius Mattai	Principal Consultant			

Professor A.M. Alghadi	Associate Principal Consultant
Josephine Scott-Manga	Senior Consultant
Edward Aruna	Associate Senior Consultant
Alpha Mansaray	Senior Consultant
Jusufu Moiwa	Consultant
Ibrahim S. Kamara	Consultant
Sylvester Tucker	Consultant

### 3.2.2 METHODS

A number of specialist assessments were conducted and used to complete this HCV assessment:

- Flora and Fauna;
- Aquatic Ecology and;
- Ecosystem Services.

In addition, information from the ESIA (Integems, 2016) was used for the social component of the HCV assessment (refer to Table 6) for activities timeline.

#### Table 6 Major Events in Assessment Chronology

	2015			2016		
Activity	Oct	Nov	Dec	Jan	Feb	Mar
Desktop Assessment						
Field investigations for biodiversity and ecosystem services						
Field investigations for ESIA including stakeholder engagement						
Compilation of HCV report						
Peer review						
Submission to HCVRN						

### 3.2.2.1 VEGETATION SURVEY AND ECOSYSTEMSERVICES

Owing to the brevity of the site visit, target areas were identified during a screening survey in October 2015 and from aerial imagery prior to the site visit for representative sampling. The focus areas were chosen based on the presence of intact habitat and the propensity to harbour species diversity and included the following:

- The GRNP area adjacent to the concession area;
- Areas of fragmented natural forest in the concession area;
- Riparian zones and wetlands.

For the actual sample technique, a modified Rapid Botanical Survey (RBS) technique was employed. RBS is usually used to study plant communities and describe vegetation (Hawthorne, 2012) and allows for the elucidation of several aspects of vegetation including:

- Plant distribution, including that of Species of Special Concern (SSC) and invasive species;
- Trends in vegetation distribution including variation following on from environmental variables; and
- Conservation priority of vegetation.

Random plots were taken throughout the focus areas to record species encountered, vegetation composition, species dominance and the presence of alien plant species. The purpose of the vegetation assessment was to ascertain the presence of HCV triggers from a vegetation and flora perspective.

The following literature was used to identify plants:

- Botanical training and investigation of a botanical survey in Gola for Gola Forest Project/RSPB (Hawthorne, 2011);
- Trees of Sierra Leone (Saville and Fox, 1967);
- Woody plants of Western African forests: A guide to the forest trees, shrubs and lianes from Senegal to Ghana (Hawthorne and Jongkind, 2006);

# 3.2.2.2 FAUNAL SURVEY

Desktop studies and a site assessment were undertaken for mammals and birds, herpetofauna information was provided by survey results from the ESIA (Integens, 2016).

Species encountered were identified, recorded, and listed. Faunal species encountered by local people on site have also been noted, and photographs have been used where possible. In order to undertake the HCV assessment for fauna, a number of steps were undertaken during the desktop survey for the Makpele Chiefdom:

- Analysis of aerial photography with regards to habitat types with an emphasis on riverine systems, swamp areas and intact forested areas;
- Review of as many GRNP related reports and studies undertaken close to the study area as possible; and
- Species lists were obtained using the following resources:
  - World Wildlife Fund (WWF), the IUCN, Gola Red Project and African Bird Club online species distribution maps were used to obtain data for the distribution of mammals and birds within the

greater study area;

- The potential occurrence of mammals was supplemented by the species distribution maps in the IUCN and the Field Guide to African Mammals, Jonathan Kingdom (2007); and
- Lists of birds found in the study area were determined by an experienced Ornithologist and confirmed using a number of field guide publications including Birds of Western Africa (Demey and Barrow, 2006), Birds of Western and Central Africa (Van Perlo, 2002), and Birds of Africa South of the Sahara (Sinclair and Ryan, 2012).

# 3.2.2.3 AVIFAUNA

The principle ornithological field survey technique is transect surveys. For the site assessment, transect surveys were planned based on the different types of avifauna habitat, such as closed forest (thick canopy and gallery forest), open secondary forest, riverine habitat, swamps and farmed areas including villages. Transect procedures involve slow attentive walks along specific transect areas during which any bird seen or heard is identified and recorded. Point sampling was also conducted for a period of one hour at several localities throughout the site when opportunities arose including the boundary area of the GRNP and specific points along the Mahoi and Mano rivers. Bird species observed during the vegetation transect surveys were also recorded.

The following were recorded:

- All birds encountered or noted during the survey;
- A list of all species previously recorded in the area including those found in the GRNP; and
- A list of rare and endangered species that were encountered.

# 3.2.2.4 MAMMALS

Sightings and ecological indicators were used to identify the mammal inhabitants of the study area; this included scats, tracks and habitat such as burrows and dens. Where found, scats were collected and photographed (with a scale) to assist identification if necessary. Any tracks observed were used to identify species and density. Field guides were used to confirm identification. The following were recorded:

- All mammals encountered, noted, or captured during the survey;
- Animals listed in previous studies;
- Discussions with local villagers and hunters to confirm certain species;
- A list of the most prominent mammal species; and
- A list of threatened or protected species encountered during the survey.

# 3.2.2.5 AQUATIC ECOLOGY ASSESSMENT

A single survey was completed for this study. Water quality was measured using a calibrated Extech DO 700 multimeters. *In situ* constituents considered in this study included temperature (°C), pH, dissolved oxygen

#### (mg/l) and conductivity ( $\mu$ S/cm).

The availability and diversity of habitat is important to consider in assessments due to the reliance and adaptations of aquatic biota to specific habitats (Barbour *et al.* 1996). Habitat quality and availability assessments are usually conducted alongside biological assessments that utilise fish and macroinvertebrates. Aquatic habitat was assessed through observations on each river system considered. The methods used for the assessment are set out by Bain and Stevenson (1990), Vannote *et al.* (1980), and Gerber and Gabriel (2002). The assessment and description of the habitat in this study has been used to ascertain the potential presence of HCV/Rare, Threatened and Endangered (RTE) taxa. Furthermore, in order to determine the conservation value of the considered river systems, an assessment for the potential of "natural conditions" was completed (Brown et al. 2013).

#### 3.2.2.6 STAKEHOLDER ENGAGEMENT

A social assessment was conducted as part of the Environmental Social Impact Assessment (ESIA) conducted by Integems (2016) and included the collection of data and information from focus group discussions with selected communities/groups and Natural Habitats staff. A scoping (stakeholder consultation) workshop was held on the 7th of November 2015 in Zimmi Town, Makpele Chiefdom; to engage and consult the local communities and other key stakeholders to determine social impacts of the proposed development. The workshop also assisted in identifying key issues of relevance to ensure that these are assessed at a level of detail appropriate to the scale of the project. Natural Habitats have mapped the locations of cultivated fields, sacred sites, and settlements to supplement the findings of the ESIA.

# 3.2.3 FINDINGS

# 3.2.3.1 NATIONAL, REGIONAL AND LANDSCAPE CONTEXT

On a global and regional scale, the Natural Habitats area of influence is situated in a biodiversity hotspot (Myers, 2000), namely, the Upper Guinean Rainforest; which places conservation significance of the site from an international perspective (**¡Error! No se encuentra el origen de la referencia.**). Further to this, the concession falls within a global ecoregion according to the WWF, namely the: Tropical and Subtropical Moist Broadleaf Forests (Figure 5) which highlights the ecological sensitivity of the site for large vertebrates, water resources and forest flora. The site also falls within the Gola Forest Reserve IBA (Figure 6) which places conservation significance on the site from an avifaunal perspective.

On a national scale, the GRNP serves as a critical biodiversity resource for Sierra Leone, conserving numerous endemic and Red Data species and supporting exceptional biodiversity. The GRNP has also been identified as a Key Biodiversity Area (KBA) by the IUCN (Kouame *et al.* 2012). On a local scale, the forest and associated habitat provides immeasurable ecosystem services to the local communities on the forest edge that are dependent on the forest for basic needs.

The concession is considered as part of the wider landscape as per HCV requirements (Brown *et al.*, 2013). As such, protected areas, regional biogeography, and other aspects have been taken into account. The area of

influence of the project is that area that may be affected by the project, including activities such the development of roads, displacement of resource use by local communities, or areas affected by hydrology. The area of influence was deemed to be the concession area, as well as the immediate area surrounding it; to include the southern boundary of the GRNP and the leakage belt. The so-called leakage belt is referred to as the buffer area stretching over 4km around each block of the GRNP and includes forested and non-forested areas (excluding the eastern border which is traversed by the Sierra Leone-Liberian border. Where natural forest has been cleared in the leakage belt, the land use is usually intercrop subsistence farming of rice and vegetables for 1-2 years before being left unplanted for an average of seven years (RSPB, 2013).

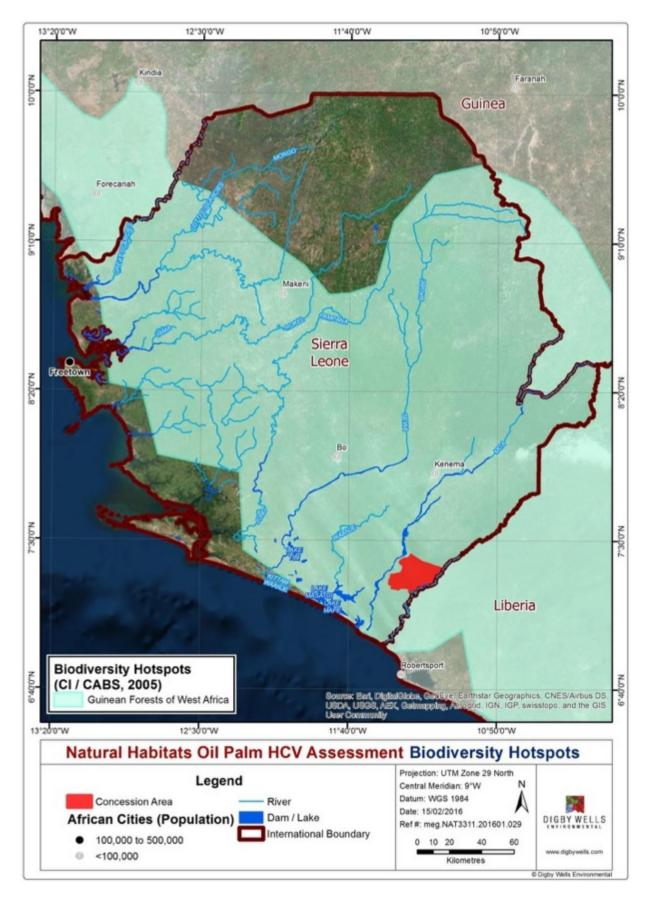


Figure 5 Biodiversity Hotspots in Relation to the Natural Habitats Concession

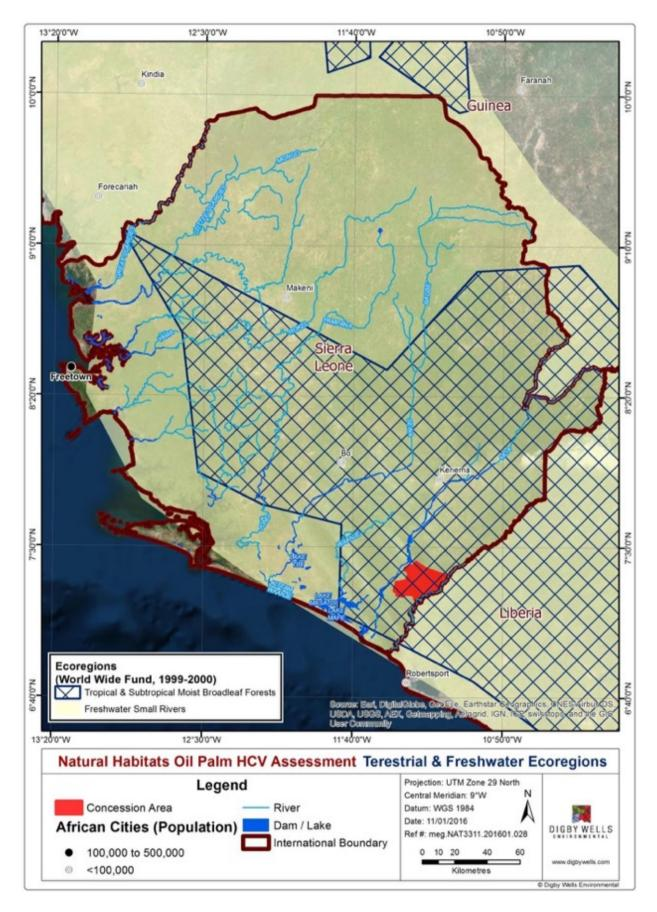


Figure 6 Ecoregions in Relation to the Natural Habitats Concession Area

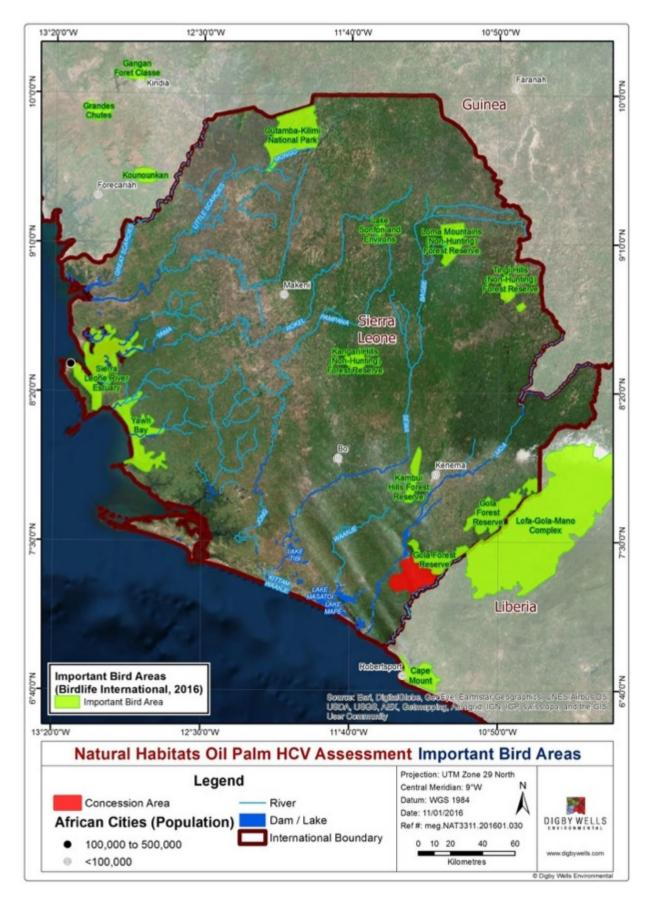


Figure 7 Important Bird Areas

# 3.2.4 HCV OUTCOMES

All six of the HCV criteria were triggered within the concession area, largely associated with the riparian forests linked to the GRNP, remnant forests and the wetlands associated with the Mano and Mahoi Rivers. A total of 25.293,13 of HCV area (without overlap) was mapped, representing 61% of the concession area, including buffers and the leakage belt. Table 7 lists HCV areas recorded on site and **¡Error! No se encuentra el origen de la referencia.** shows the distribution of these areas.

HCV class	Area (ha)	Habitats
		GRNP, wetlands and rivers, natural
HCV1	15213,55	forest remnants, riparian forest
		GRNP, wetlands and rivers,
HCV2	4003,81	natural forest remnants
	23267,16 <sup>1</sup>	
HCV3	10941,84 <sup>2</sup>	- GRNP and leakage belt,
	10741,04	wetlands, rivers and buffers.
HCV4		GRNP, wetlands and rivers,
	13527,31	riparian forest
		GRNP, wetlands and rivers, forest
HCV5	15273,16	remnants, riparian forest,
		cultivated areas
HCM		Gravesites within the
HCV6	305,93	concession
	Fotal HCV Area 25293,13	All HCVs, leakage belt and
Total HCV Area		buffers
Total Plantable Area	15 925,32 (39%)*	Remaining area

#### Table 7 HCV Areas in the Natural Habitats Concession Area

Key: <sup>1</sup> denotes total HCV 3 area in concession; <sup>2</sup> denotes HCV3 area outside of the leakage belt \* Area excludes existing roads

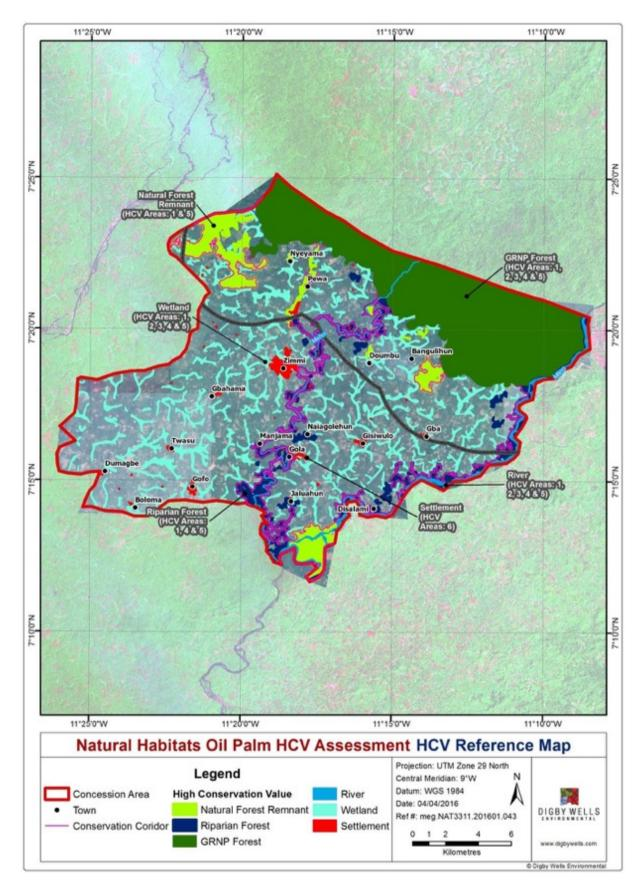


Figure 8 HCV Reference Map

# 3.2.4.1 HCV 1: SPECIES DIVERSITY

Forested areas associated with the site, including remnant forest patches, riparian forest along the rivers and the GRNP showed exceptional plant diversity. Six species of Red Data status were recorded during the field visits for the ESIA (Integems, 2016) and include the following: *Afzelia africana, Copaifera salikunda, Fleroya stipulosa, Lophira alata, Nauclea diderrichii* and *Terminalia ivorensis*; all of which are Vulnerable.

Examples of observed mammal species include the endangered Western Chimpanzee (*Pan troglodytes verus*) that was located in a patch remnant forest near Kana village. An estimated population of 300 Western chimpanzees exist in the GRNP (The Gola Project 2012), it is uncertain whether the family that is located within the leakage belt has been previously surveyed by the GRNP due to the location being outside the park. Red Data mammals recorded are listed in Table 8.

The project area, including the Makpele Chiefdom and the southern portion of the GRNP, is located close to an International IBA (Fishpool & Evans 2001) and holds a high number of the threatened and endemic species of the region. Many of these species are also present in the fragmented forests and riparian zones of the proposed project area. Recent bird surveys (Klop et al 2010, Demey 2011) recorded 294 species in the GRNP bringing the total to 327, which is amongst the highest of the Upper Guinean Forests. 132 species of birds were found within the Makpele Chiefdom area (including the southern boundary of the GRNP), of which 6 species are Afro-Palearctic migrants. Red Data birds are listed in

#### Table 9.

The fish fauna of the Upper Guinea freshwater ecoregion is diverse and endemic with about 28% of the 160 fish species that are endemic. The endemic taxa are dominated by small bodied fish adapted to swift currents and clear waters such as those belonging to family Rivulidae (Brown et al. 2015). A diverse and large percentage of the fish community is regionally endemic (40%) and 2 species (4%) of locally endemic species were captured on the concession. Red Data and endemic fish species are listed in Table 10. HCV 1 areas are represented in Figure 9.

Species Name	Threat Status	Threat Status	Habitat
Western Chimpanzee	Pan troglodytes	Endangered	GRNP, forest remnant
Olive Colobus	Procolobus verus	Near threatened	GRNP
Western Pied Colobus	Colobus polykomos	Near threatened	GRNP leakage belt
Sooty Mangabey	Cercocebus atys	Near threatened	Concession
Diana Monkey	Cercopithecus Diana	Endangered	GRNP, forest remnant
African Straw-coloured Fruit-bat	Eidolon helvum	Near threatened	Mano River

#### **Table 8 Mammal Red Data Species**

#### **Table 9 Avifaunal Red Data Species**

Common Name	Species Name	Threat Status	Habitat
Hooded Vulture	Necrosyrtes monachus	Critically Endangered	Zimmi town
Red-fronted Antpecker	Parmoptila rubrifrons	Near Threatened	GRNP/Leakage belt
Yellow-casqued Hornbill	Ceratogymna elata	Vulnerable	Forest Remnant
Timneh Grey Parrot	Psittacus timneh	Vulnerable	Forest Remnant

### Table 10 Fish Red Data Species

Species Name	Threat Status	Habitat
		Mahoi and Mano rivers and all wetlands and
Doumea chappuisi	Vulnerable	watercourses in the concession area
		Mahoi and Mano rivers and all wetlands and
Kribia cf. leonensis	Endangered	watercourses in the concession area
Epiplatys fasciolatus		Mahoi and Mano rivers and all wetlands and
zimiensis	Endangered	watercourses in the concession area

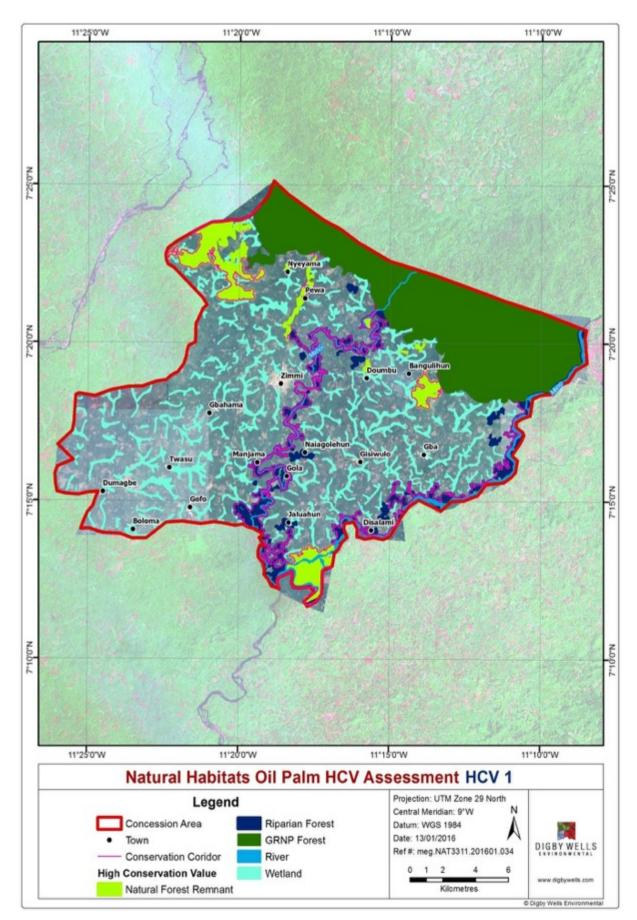


Figure 9 HCV 1 Areas

## 3.2.4.2 HCV 2: LANDSCAPE-LEVEL ECOSYSTEMS AND MOSAICS

All unmodified rivers and wetlands on site have triggered HCV 2 due to the absence of invasive taxa and the unmodified thermal, flow, nutrient, sediment and thermal regimes. These rivers were also found to be critical dispersal routes for fish and contained rare, threatened or endangered species.

# 3.2.4.3 HCV 3: ECOSYSTEMS AND HABITATS

Since the GRNP has been identified as an international biodiversity hotspot (Myers, 2000), the forest has been assigned HCV3 status (RSPB, 2015). Further to this, the GRNP has been listed as an IBA. Only 4% of the country's landmass is protected and intact forest landscapes are poorly represented. Remnant forests were assigned HCV 3.

# 3.2.4.4 HCV 4: ECOSYSTEM SERVICES

Wetlands naturally allow for slow infiltration and removal of suspended solids by filtering pollutants (Kotze, 2000) and high capacity to purify water through various chemical and biological processes and this is a critical ecosystem service. Wetland swamps are a dominant feature of the landscape associated with the Natural Habitats concession area and have been identified as HCV 4. In addition, the Mahoi and Mano Rivers, as well as the GRNP have been identified as HCV 4.

# 3.2.4.5 HCV 5: COMMUNITY NEEDS

Based on the information available from the social baseline study (Integems, 2016) and the other desktop data available for the area, HCV 5 is present within the area of influence. This is based primarily on the following key findings:

- The reliance of the local people on the natural water sources;
- The reliance of the local people on timber forest products for income (logging, building materials and the sale of firewood) as well as for subsistence use (building materials, firewood); and
- Reliance of local people on non-timber forest products (NTFP) for food and medicines.

Farming is prevalent in the concession area for both subsistence and commercial purposes (Integems, 2016). As much as 77% of households in the project area manage subsistence farms as a major source for their food security and livelihood. One of the major crops species harvested is oil palm and the majority of households have plantations covering an area of under 3 ha.

# 3.2.4.6 HCV 6: CULTURAL VALUES

The GRNP is a UNESCO world heritage site, which assigns global significance to the area. From a local significance perspective, gravesites, and sacred areas, which are of cultural value and should be avoided during development, cover an area of 305,93ha.

# 3.2.4.7 STAKEHOLDER ENGAGEMENT

Stakeholders consulted during the HCV and ESIA process are listed in Annex 1. The details of the concerns and recommendations of each member are presented in the ESIA report (Integems, 2016). Major concerns included:

- Employment for local community members;
- Details of the project commencement should be properly communicated with each community;
- Members of the leakage belt communities should be considered;
- The GRNP expressed interest in a mutual cooperation between the GRNP and Natural Habitats for management of HCVs and monitoring.

# 3.2.4.8 HCV MANAGEMENT AND MONITORING: SEE SECTION 5

# 3.2.4.9 REFERENCES: SEE SECTION 7

## 3.3 SOILS AND TOPOGRAPGHY

The Project area is located south of the Gori hills in the granite greenstone terrain, which comprises a basement of granites overlain by supra-crustal greenstone belt. These rocks form the bulk of the granite greenstone terrain of central to eastern Sierra Leone. The relief of Pujehun District can be divided into three zones: intermediate foothills zone, interior plains and the coastal swamps and beach bar region. The Project area generally falls within the dissected plains of extremely low relief with isolated small hills and common terraces, which merge, gently into inland valley swamps. Most of the land in Makpele Chiefdom is flat and below  $2^{\circ}$  in slope.

The two major soil types are the uplands and an undifferentiated hydromorphic soil in the valley swamps in the lowlands. Soils in the valley swamps are generally deep, poorly drained to waterlogged, dark grey sandy loam to clay loam topsoil over light brownish grey variable texture in the subsoils. The soils in both the uplands and the valley swamps are generally strongly acidic with low to moderate fertility.

The following map shows the elevations of the chiefdom.

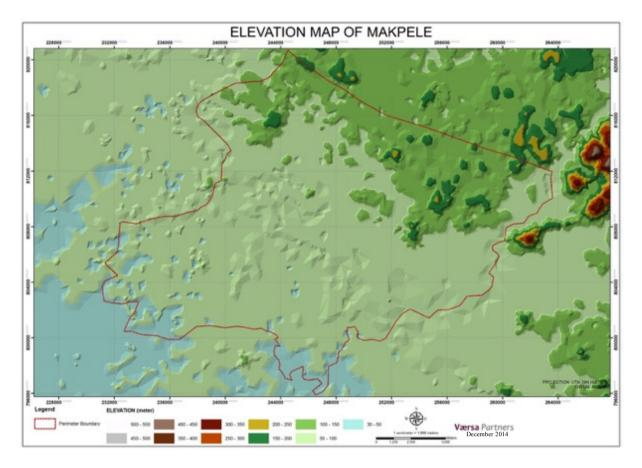


Figure 10 Elevation map for Makpele Chiefdom (Produced by Vaersa Partners)

# 3.3.1 IDENTIFICATION OF ALL AREAS OF MARGINAL, FRAGILE SOILS AND EXCESSIVE GRADIENTS

Wetlands and riparian buffer zones in the concession are identified in the map below. These areas are excluded from our development and will have additional buffer zones (wetlands 30m; and riparian forests 100m).

ASSESSMENT SUMMARIES AND MANAGEMENT PLANS | For RSPO New Planting Procedure

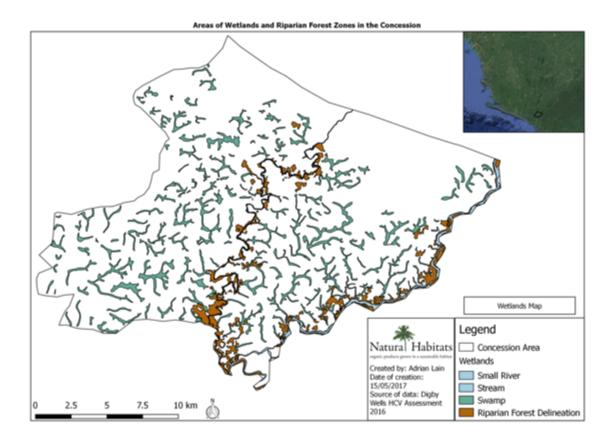


Figure 11 Areas of Wetlands and Riparian Forest Zones in the Concession

# 3.3.2 SOILS

Vaersa Partners conducted a soil analysis from four locations within the project area, the GPS points were respectively.

- Samagbe Soil Sample Pit: N07° 18.510' W11° 14.320'
- Selimeh Soil Sample Pit: N07° 21.580' W11° 16.470'
- Seitua Soil Sample Pit: N07° 17.160' W11° 22.420'
- Kengo Soil Sample Pit: N07° 14.180' W11° 23.430'

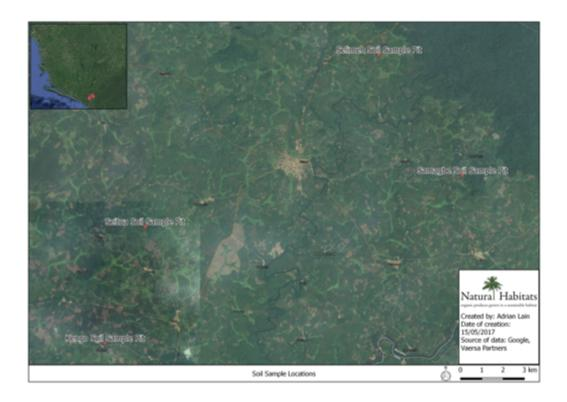


Figure 12 Locations of Soil Sample Pits in Project Area

Each pit was dug at a depth of 1,5 metres and soils were collected at three different depths. These soil samples were sent to Cropnuts in Nairobi, Kenya for physical and chemical analysis. A visual inspection of the soil pit shown in Figure 13 indicated a 40cm to 60cm deep gravel free colluvial layer over a gravelly lower subsoil.





Figure 13 Measuring Soil Sample Depths

# 3.3.2.1 SOIL ANALYSIS RESULTS

Soil texture - Sandy Loam

Soil order - OXISOL (USDA Soil Taxonomy), also known as Ferrasol (World Reference

Base for Soil Resources)<sup>1</sup>

Sub order - UDOX

Great group - HAPLUDOX

# 3.3.2.2 SOIL CHARACTERISTICS

- Well drained/high porosity resulting in low available water holding capacity.
- pH is low Acidic top soil (=4.9 in 0cm 20cm).
- CEC currently low.
- High leaching rates.
- Low Ca:Mg ratio.
- Low Phosphorous.
- Low total bases.
- Optimum available K.
- Optimum C:N ratio.



Figure 14 Soils Collected in Bamboo and Soil Profile Labelled

<sup>&</sup>lt;sup>1</sup> http://www.fao.org/docrep/003/y1899e/y1899e08a.htm



Figure 15 Worker During Excavation of Soil Analysis Pit

Therefore, from this soil analysis we can be certain there are no peat soils (Histosols) have been identified during the soil studies within the project area. Additionally, The Harmonised World Soil Database<sup>2</sup> show the distribution of soils types in Sierra Leone and there are no identified areas of peat soil located within Sierra Leone.

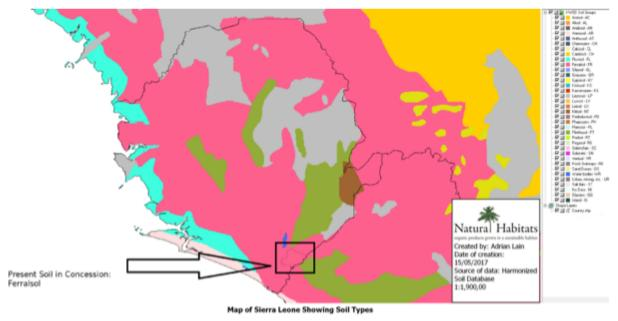


Figure 16 Map of Sierra Leone Showing Soil Types

<sup>&</sup>lt;sup>2</sup> http://www.fao.org/soils-portal/soil-survey/soil-maps-and-databases/harmonized-world-soil-database-v12/en/

# 3.4 HIGH CARBON STOCK ASSESSMENT

The HCS assessment was based on the HCS Approach as developed by Greenpeace, The Forest Trust and Golden Agri-Resources Ltd., and the Version 1 of the HCS Forest Patch Analysis Decision Tree. Although the HCS survey focused on the concession, the area of influence was deemed to be the concession area and immediately adjacent area including the southern boundary of the GRNP and the leakage belt.

The carbon stock map (Figure 20) is then integrated with other conservation set asides identified during HCV assessment. The integrated map (Figure 33) serves as a guide to project emission from land use change and projecting GHG emission from different development scenarios. The final GHG emission estimation is based on the optimum scenario for a low emission development plan shown in Table 21.

# **Core Datasets**:

- Satellite imagery;
- Concession boundaries;
- Polygons of the identified HCV areas;
- Although the negotiations between Natural Habitats and the local communities are still ongoing, and attempt was made to delimit the areas which will be set aside for use for the community usage;
- A layer with the settlements in the area and a layer of the road network;
- Field verification sites of high carbon forest plots (plot locations are shown on Figure 17.

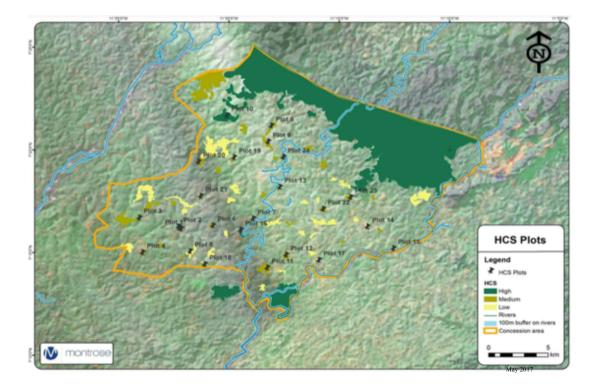


Figure 17 HCS Plots in the Concession Area

# **Techniques and Thresholds**

The methodology used in this study is based upon the HCS Approach Toolkit Version 1. The high carbon stock forest classification:

- Young Regenerating Forest (YRF)
- Low Density Forest (LDF);
- Medium Density Forest (MDF); and
- High Density Forest (HDF)

Low carbon stock classification:

- Scrub; and
- Cleared/Open Land.

These average carbon stocks of the forest classifications are based upon the biomass layer from the field data collected this study. Firstly, a carbon map was derived the stratification of the vegetation classes, next the forest patches were divided into HCS Forest to be protected, and Low Carbon Stock (scrub/open land), that are potentially suitable for oil palm plantation development. Refer to Table 11 to see the delineation of the carbon stocks in the plantation.

# 3.4.1.1 SOIL CARBON

Vaersa Partners conducted a soil analysis from four locations within the project area. Based on physical soil pits dug during the Feasibility Study in 2014, it was observed that the soil conditions in all areas are generally similar with the following properties:

- A 40cm to 60cm deep gravel free colluvial layer over a gravelly lower subsoil. This indicates that the physical properties of this soil would be suitable for oil palm cultivation.
- Well drained/High porosity resulting in low available water holding capacity.
- pH is low Acidic top soil (about 4,9 in 0cm 20cm).
- High leaching rates.
- Low Ca:Mg ratio.
- Low Phosphorous and total bases.
- Optimum available K.
- Optimum C:N ratio.
- Definite response to fertilizer application.

**Peat Soil**: The soil analysis results categorised the soil order as Oxisol (USDA Soil Taxonomy), also known as Ferrasol (World Reference Base for Soil Resources)<sup>3</sup>. This confirms that no Histosols are present in the concession. Soils are carbon pools that can be influenced by land-use and management activities, the soil carbon stock in mineral soils is relatively low. Therefore, conversion to oil palm on mineral soils does not significantly alter soil carbon stock levels or significantly increase soil GHG emissions. Therefore, carbon stocks of mineral soils are not considered as a significant carbon source in the RSPO New Development Calculator.

# 3.4.1.2 RSPO NEW DEVELOPMENT CALCULATOR

The net greenhouse gas emissions from the development of the project are calculated by adding the emissions released during land cover change during the conversion, crop production and processing, and subtracting these from the carbon emissions sequestered from the standing crop and in any conservation areas.

The calculator uses the emissions sources listed below:

- Change in land cover carbon stocks from conversion to palm oil;
- Manufacture of fertilisers and their transport to the plantation;
- Nitrous oxide and carbon dioxide resulting from the field application of fertilisers and mill by-products and other organic sources such as palm litter;
- Fossil fuel used in the field and at the mill (diesel);
- Methane produced during anaerobic digesting of the palm oil mill effluent (POME);
- Any emissions related to the cultivation of oil palms on peat soil (not applicable).

Emission sequestration from the following sources are also considered:

- Carbon dioxide sequestrated by the oil palms trees in the plantation, ground cover, and palm litter;
- Carbon dioxide sequestrated by biomass in conservation areas (only for forested conservation areas);
- Greenhouse gas emissions avoided by the selling of mill energy by-products (e.g. electricity sold to the grid; palm kernel shell sold to power industrial furnaces).

<sup>&</sup>lt;sup>3</sup> http://www.fao.org/docrep/003/y1899e/y1899e08a.htm

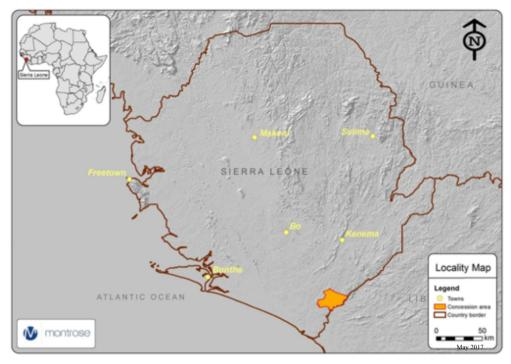
# 3.4.1.3 TEAM RESPONSIBLE FOR DEVELOPING THE MITIGATION PLAN

Name	Organisation	Role	Expertise
Jessenia Angulo	Natural Habitats	Group Sustainability	Sustainability
	Group	Manager	Management
Lilian Garcia	Natural Habitats	West Africa	Environmental
	Group	Sustainability	Engineering
		Coordinator	
Adrian Perez	Natural Habitats	GIS and	GIS Software and
	Group	Environmental	Mapping
		Technician	
Kalindi Lorenzo	Natural Habitats	Sustainability	Biodiversity and
	Group	Coordinator	Conservation
			Strategies

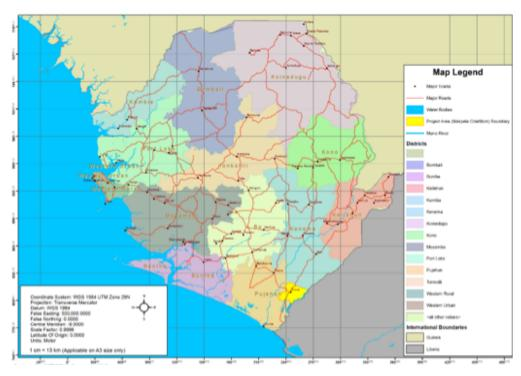
# 3.5 CARBON STOCK ASSESSMENT

# 3.5.1 LOCATION MAPS

# Landscape Level



### Figure 18 Regional Location of the Concession



#### **District Level**

Figure 19 District Level Concession Boundary

# 3.5.2 LAND COVER STRATIFICATION

Land cover map of area was created by stratifying the concession into different land cover categories (these are detailed in Table 11) and assigning each applicable type land cover type a carbon stock estimation based on RSPO default values. Areas in the concession that were identified as being High Carbon Stock by our HCS assessment have been assigned the average value for HCS forests in the concession. This was calculated to be 343,43 tC/ha, this is higher than the RSPO default value of 'undisturbed forest' of 263tC/ha. Which makes us confident that by identifying and protected these additional areas of high carbon stock we are reducing a large amount of potential emissions that would have otherwise occurred from the conversion of such high carbon stock areas. The verification procedure used to identify high carbon stock areas, settlements/villages, roads, and water bodies (and their buffer areas) were not calculated as the HCV areas are not considered because they also will not be converted to the oil palm and contain negligible carbon stocks regardless.

# 3.5.2.1 MAP SHOWING STRATIFICATION OF CARBON CLASSES IN THE CONCESSION

Figure 20 below gives an overview of the carbon stored in the concession (derived from assigned the land cover classes of the RSPO New Development calculator defaults and HCS assessment's average carbon value). Most of the concession consists of shrubland vegetation with low carbon content, and most of the biomass in the area is concentrated in High Carbon Stock forest patches.

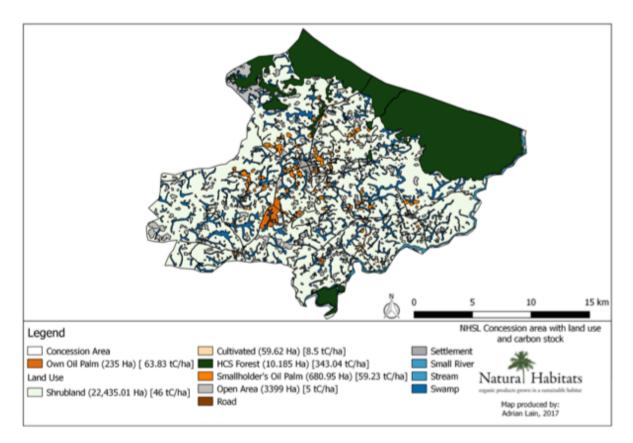


Figure 20 Showing Land Carbon Stock Classifications in the Concession

# 3.5.2.2 LAND COVER CLASS CARBON ESTIMATION

#### Table 11 Carbon Stocks per Land Cover Type (tC/ha)

Vegetation Type	Area (ha)	Average	Total Carbon Stock
		Carbon Stock	(tC)
		(tC/ha)	
		(All are RSPO default values <sup>4</sup> except the HCS forest).	
High Carbon Stock Forest	10.185	343,04	3.493.862,4tC
Shrub Land (Young and Old)	22.435,01	46	1.073.962,46tC
<b>Own Plantation Oil Palm</b>	235	63,83	15.0000,05tC
Smallholder Oil Palm	680,95	59,29	40.373,53
Cultivated Food Crops/Annuals	59,62	8,5	506,77tC
Open Area (Grassland)	3399	5	16.995tC
Roads/Settlements/Waterbodies	4624,03	0	0tC

<sup>&</sup>lt;sup>4</sup> RSPO Default Above Ground Biomass and Below Ground Biomass Values (tC/ha), New Development Calculator 2016.

Totals	41.618,61	4.775.700,21tC

# 3.5.2.3 IDENTIFICATION OF LIKELY SOURCES OF EMISSIONS AND SEQUESTRATION IN THE NEW DEVELOPMENT

#### **Emission Sources:**

- Land clearing and decompensation of biomass;
- Fuel use in the field for ongoing operations (clearing through to general operations);
- Fertiliser use (from production of fertiliser through to field emissions through atmospheric);
- Mill fuel use for electricity production (diesel generators);
- Palm Oil Mill Effluent open air ponds (loss of methane to atmosphere);
- Transportation fuel use (from field to mill);

# Sequestration Sources:

- Conservation areas sequestration (riparian areas and high carbon stock forests);
- Crop sequestration.

## 3.6 LAND USE COVER CHANGE ANALYSIS

## 3.6.1 METHODOLOGY

The objective of the LUCC is to analyse and classify land use and land cover status and identify land cover changes on Natural Habitats (SL) Ltd's concession. Remote sensing imagery was used to determine land cover (classification) using a variety of data sources.

The process included:

Determination of land cover classification system;

Selection of a classification algorithm;

Extraction of information; and

An accuracy assessment.

Sierra Leone has a humid tropical climate which is a problem when using remotely sensed data. Remote sensing is suitable for a LUC analysis however, when using Landsat images in tropical areas, clouds limit the level of monitoring and modelling that can be achieved.

# 3.6.1.1 SOURCE OF LUC DATASETS

Landsat 5 and Landsat 8 data were downloaded in Landsat Level 1 Data Products and standard radiometric and geometric correction were processed. As each band file is provided un-layered in GeoTIFF output format, the downloaded band files were layer stacked in ERDAS Imagine for analysis. Image processing was performed using ERDAS Imagine 2014 and ArcGIS for Desktop 10.3.1 (Advanced). The satellite images were rectified to UTM Zone 29N, WGS84. The concession, plantation and nursery areas are mostly contained within Landsat path 205, rows 55-54. Landsat 5 and Landsat 8 data were downloaded through:

- 1. Earth Explorer: http://earthexplorere.usgs.gov
- 2. Global Visualization Viewer: http://glovis.usgs.gov

Multi-temporal Landsat images were interpreted (visually on-screen) to document land use and cover change on the NHSL concession, plantation and nursery areas. This enable maps to be produced for the entire Makpele Chiefdom, illustrating four land use types (based on the RSPO

Vegetation Coefficients classification, Section 2.4) for four years (i.e., 2006, 2013, 2014, and 2015) and three temporal periods (i.e., 2006 to 2013, 2013 to 2014, 2014 to 2015).

Four pairs of clear and almost cloud-free (i.e., less than 10% cloud cover) Landsat 5 (2006) and Landsat 8 (2013, 2014 and 2015) data sets were selected as proxies to classify the study area (i.e., concession, plantation and nursery):

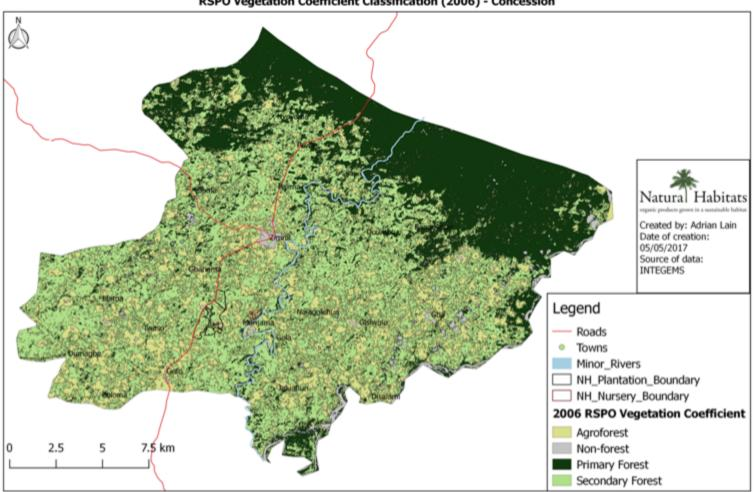
- 30 December 2006 (as proxy for "from November 2005 to November 2007");
- 24 December 2013 (as a proxy for "from November 2007 to 31 December 2009");
- 28 March 2014 (as a proxy for "from 1 January 2010 to 9 May 2014"); and
- 30 December 2015 (as proxy for "after 9 May 2014").

N.B., images for many of the years were obscured by cloud cover and unsuitable for this exercise.

The Landsat 5 and 8 ortho-rectified and co-registered scenes used in this study, capture identical periods of calendar days for 2006, 2013, 2014 and 2015. The initial satellite image, was year 2006 (cloud-free 2005 Landsat satellite imagery was not available), this served as a proxy for land-use changes that have occurred throughout 2005. Land use classification and change maps were generated for 2006, 2013, 2014 and 2015 for the whole concession area.

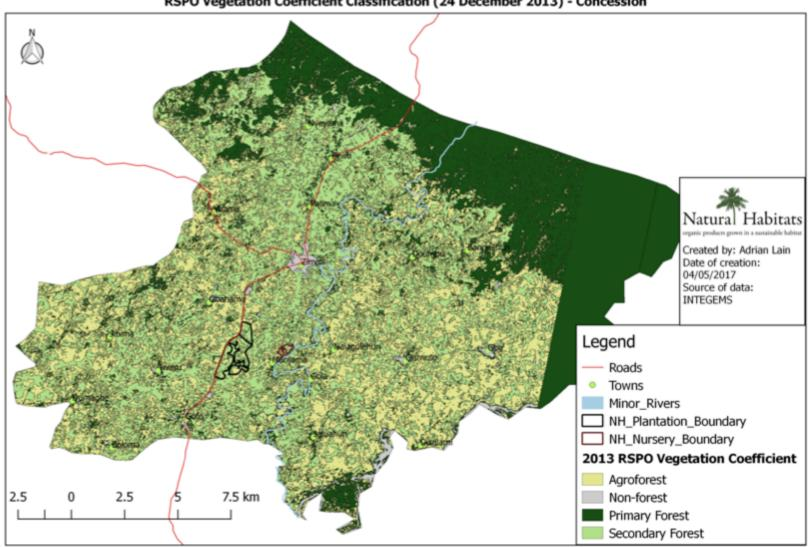
Atmospheric correction was not undertaken for the change detection. The LUC Analysis was undertaken with Landsat mosaic images only because (a) they are consistent with a resolution of 30 metres and (b) the combination of different Landsat sensors has only minor effects on the output of the images. It should be noted that Landsat has a high degree of similarities among its different sensors, a notable advantage compared to working with images with a coarser resolution.

# 3.6.2 MAPS SHOWING LAND USE COVER CHANGE SINCE NOV 2005



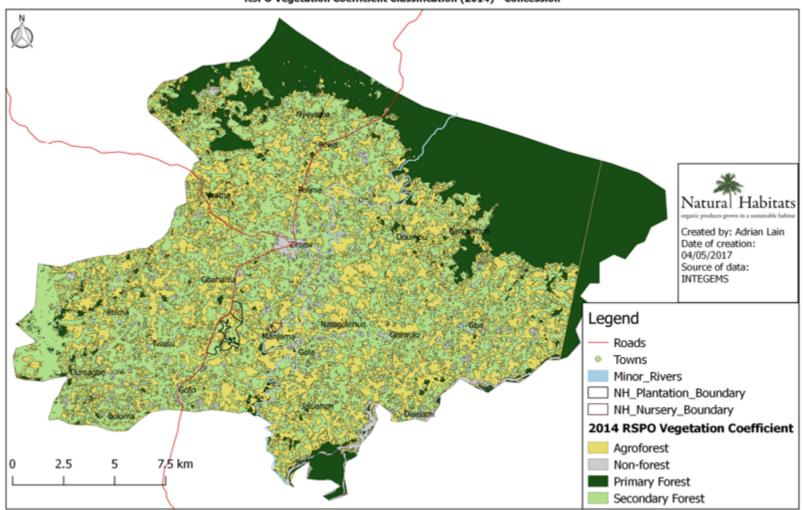
RSPO Vegetation Coefficient Classification (2006) - Concession

Figure 21 RSPO Vegetation Coefficient Classification 2006 - Concession



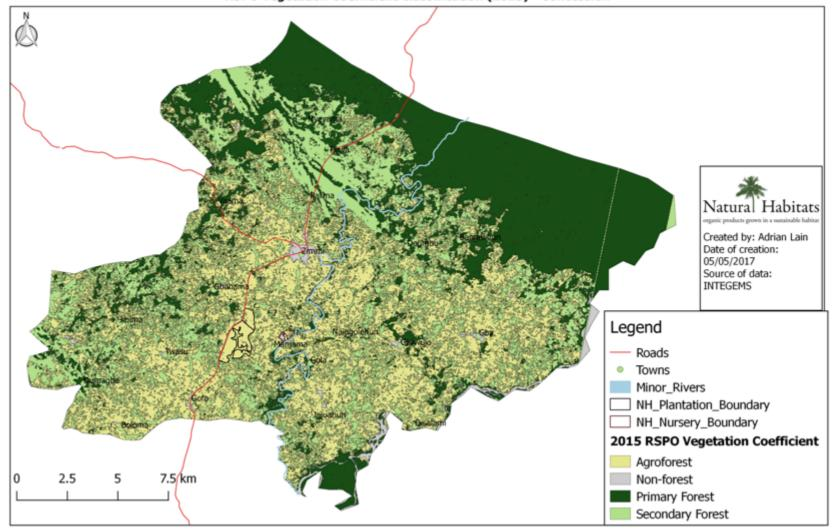
RSPO Vegetation Coefficient Classification (24 December 2013) - Concession

Figure 22 RSPO Vegetation Coefficient Classification 2013 - Concession



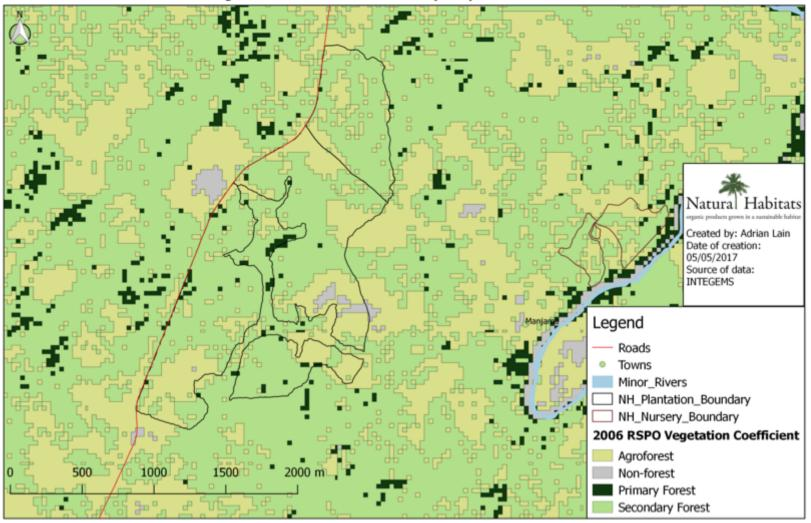
RSPO Vegetation Coefficient Classification (2014) - Concession

Figure 23 RSPO Vegetation Coefficient Classification 2014 - Concession



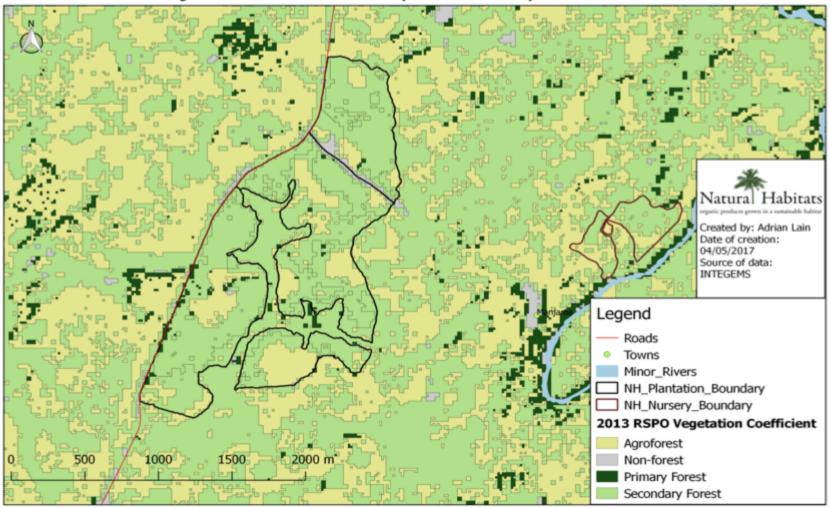
RSPO Vegetation Coefficient Classification (2015) - Concession

Figure 24 RSPO Vegetation Coefficient Classification 2015 - Concession



RSPO Vegetation Coefficient Classification (2006) - Plantation and Nurseries

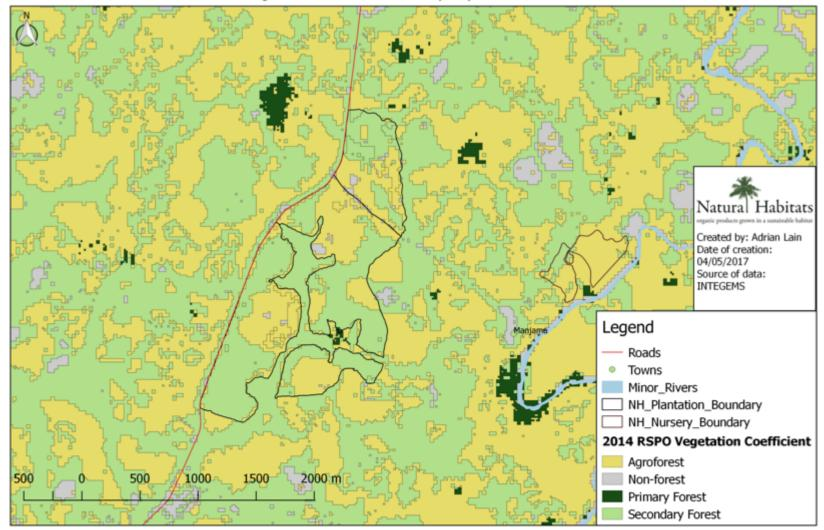
Figure 25 RSPO Vegetation Coefficient Classification 2006 - Plantation and Nurseries



RSPO Vegetation Coefficient Classification (24 December 2013) - Plantation and Nurseries

Figure 26 RSPO Vegetation Coefficient Classification 2013 - Plantation and Nurseries

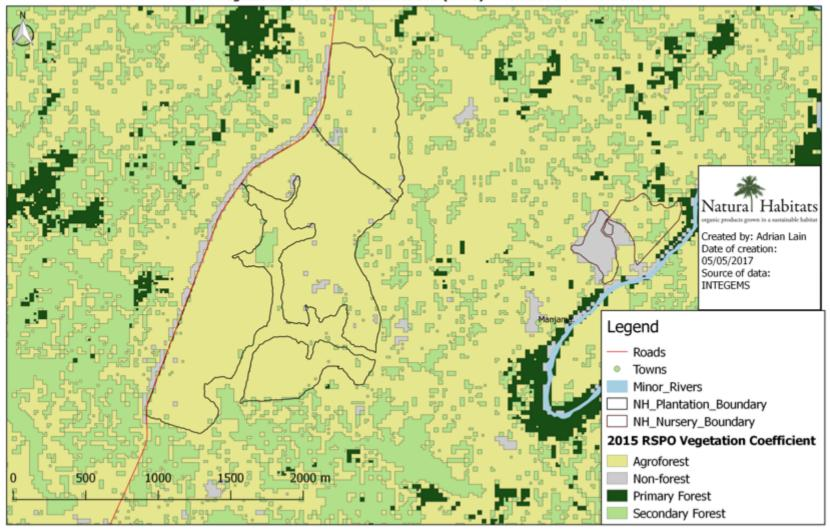
71



RSPO Vegetation Coefficient Classification (2014) - Plantation and Nurseries

Figure 27 RSPO Vegetation Coefficient Classification 2014 - Plantation and Nurseries

72



RSPO Vegetation Coefficient Classification (2015) - Plantation and Nurseries

Figure 28 RSPO Vegetation Coefficient Classification 2015 - Plantation and Nurseries

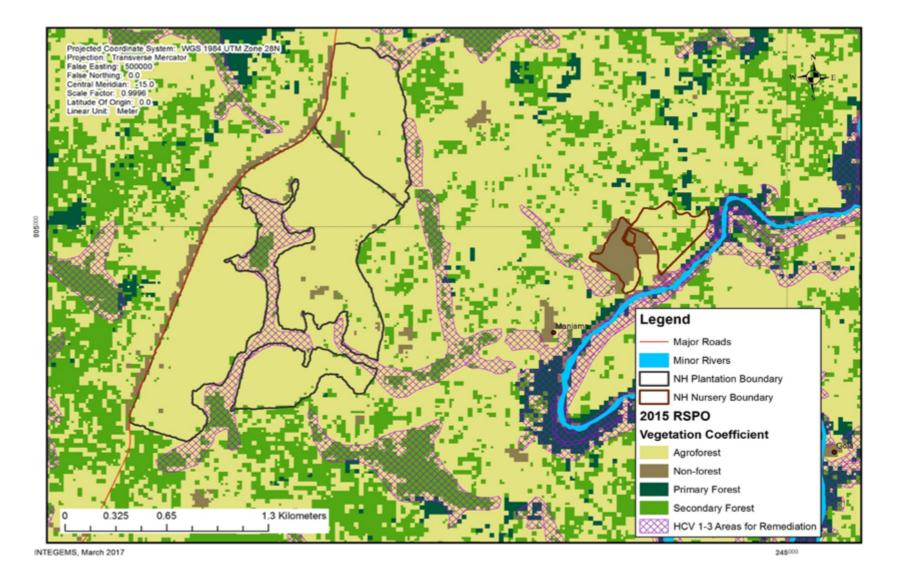


Figure 29 Concession 2015 Showing HCV 1-3 Areas

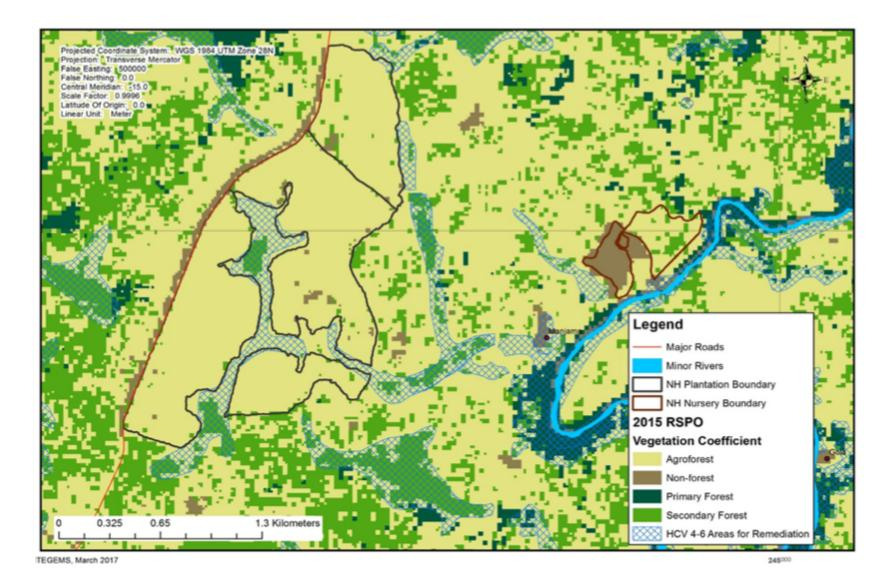


Figure 30 Concession 2015 Showing HCV 4-6 Areas

## 3.6.3 FINDINGS AND CONCLUSIONS

- Land was cleared by the previous owners of the concession, WAA2. WAA2 cleared 19 ha for nursery development in June 2014, and 216 ha for plantation development in May 2015;
- NHSL began a process to acquire WAA2 in 2014 but this was interrupted by a countrywide outbreak of the Ebola virus in September 2014 which lasted until November 2015;
- NHSL signed the transfer of shares in July 2014 and after that, appointed Vaersa to conduct a soil survey and feasibility study (November 2014). The transfer of ownership from WAA2 to NHSL was completed in the last quarter of 2015;
- An ESIA and HCV assessment were carried out by independent consultants (INTGEMS and Digby Wells) in 2015, the ESIA was approved by the Environmental protection agency of Sierra Leone in July 2016, and the HCV Assessment was accepted by the HCV Network in April 2016.
- The LUC analysis used information from previous studies and satellite imagery to classify vegetation into four classes (as per RSPO Vegetation Coefficient Categories);
- The findings of the LUC analysis show that NHSL has a total conservation liability of 279.56 ha:
- The liability relates to HCV 1, 2, and 3 areas;
- There are no liabilities for any HCV 4, 5, and 6 areas;
- Figure 29 and Figure 30 demonstrate that there has been no conversion of primary forest or any area required to maintain or enhance one or more HCV.
- Furthermore, the public consultation and disclosure process has confirmed that no unresolved land disputes;
- A workshop was attended by owners of the land that was cleared and lease agreements were signed and endorsed by local authorities (who have responsibility for land);
- NHSL have a SOP that deals with land clearing and, specifically, deals with avoiding clearing and that has not been subject to an HCV assessment;
- A total conservation liability of 279.56 ha has resulted from land clearing;

- NHSL have started drafting a RaCP that deals with compensation measures; NHSL is working with local communities to identify areas for conservation within the concession and are drafting a community forest management plan; and
- Meeting with local communities have already taken place so that they are informed and involved with the procedures.

## 3.7 FREE PRIOR INFORMED CONSENT PROCESS

The stakeholder consultation is one of the pillars of NHSL Project. Any operation done on the field is following a Free Prior Informed Consent (FPIC) consultation with the concerned stakeholders. The process to obtain FPIC among villages surrounding the concession area is an on-going process, which the NHSL team has commenced. Most of the FPIC consultations are meetings organised by the Company to which all villagers willing to speak or listen and all stakeholder are invited. Each meeting is recorded through minutes and attendance lists.

The FPIC methodology used for this project is presented as a diagram in Figure 31. It has embedded in several requirements of the RSPO Principle and Criteria. The social team of NHSL have completed the following actions against each step:

1. Scoping, identification, and interest of communities:

NHSL together with Vaersa Team conducted the first scoping in the lease area. Local communities' representatives, and key stakeholders were identified. NHSL team conducted the first approaches and each community concerned by the project has been visited and informed about the project.

There are two key meetings in this process: This first meeting has as an objective to inform the chiefdom about the NHSL project.

During a second meeting, letters are sent to the villagers, the company goes to the community, repeat the project expected benefit for the community and ask the landowner who wish to participate to make themselves known by the company to start demarcation. Attendance of the participant to the meeting is taken as well as pictures and minutes.

2. Elaboration of the FPIC process with stakeholders:

Communities' concern regarding the FPIC process, were raised and covered by NHSL. The company representatives explained and agreed that Natural Habitats would not use individual or communities' lands without their willingness and agreement.

Positive reactions and support to the project was generated. NHSL has conducted several scoping meetings, where all the members of the community are invited to participate to it. Invitation letters

are given to the town chief and the bearer of the letter explains what is in the envelope so that illiterate persons can be informed as well.

A mechanism to manage communications, information requested, issues, claims and complaints is in place. Furthermore, a list of all stakeholders is maintained and a record of communications, consultations and actions arising from these, is regularly updated. This procedure allows anyone to come and report grievances or information requests to the company. The Community Contact Person (CCP) is also a contact person to whom the company can count to transmit information to the communities concerning the project.

### 3. Participatory Mapping, Participatory SEIA, and Participatory HCV Assessment:

INTERGEMS and Digby Wells have already conducted assessments. SEIA has been submitted to the EPA Agency, and workshops for public consultation have already taken place. HCV Network has already approved the HCV assessment. Communities have been informed that the company will only develop areas free of HVCs and where no communities are settled.

### 4. Inform and negotiation

During these meetings, the Community Relations Officer (CRO) develops and explains, in Mende (local language) the lease held by NHSL. The CRO explains the terms of the individual landowners agreement and that the company would like to make with the bush owners willing to participate the project. It is emphasized during this meeting that the land leasing is free and that no one should stop somebody to lease his land if he wants it but also no one should force a landowner to give his land.

Before the plantation development, a team composed of the villagers, Natural Habitats personal and the relevant GoSL ministries; departments and agencies (MDAs) will go on the field and do the demarcation.

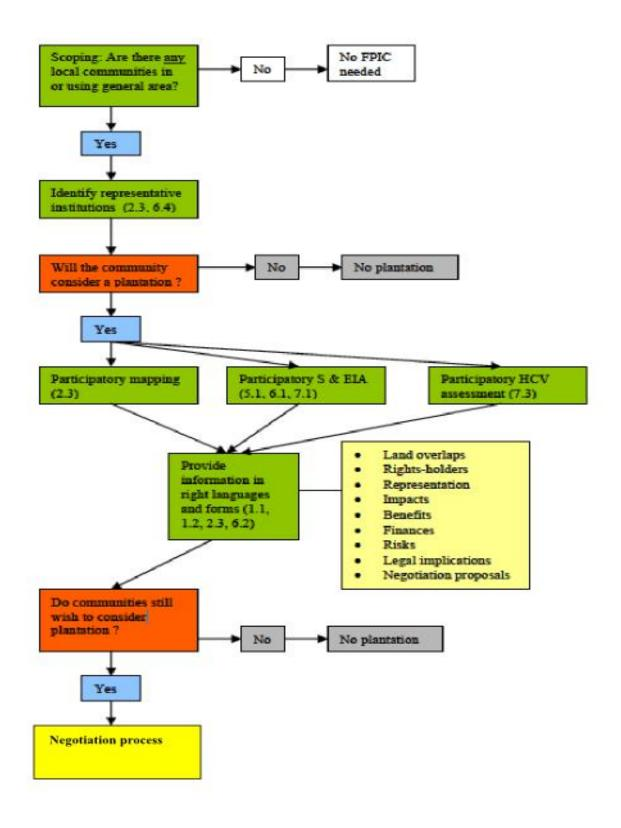


Figure 31 RPSO FPIC Flow Chart

As the last step of the FPIC process, and additional to the master lease, individual land owners' agreement (LOAs) were developed. Families owning the land, through the Paramount Chief as customary, legal and authorized custodian of the land of the Chiefdom; leased their land to the company. The LAOs contain strict statements, to protect the ecosystem services and need of the communities, as well as to protect areas that are crucial to communities' cultural identity:

- Villages and sacred bushed will be left untouched.
- Plantations of permanent crops of no less than 1 hectares and planted before 1<sup>st</sup> July 2012 will not be cleared, unless arranged otherwise and/or deducted from the leases acreage.

These LOAs were signed by the land owners, town chief, section chief, paramount chief, country manager of the company, district chairman, district officer, land owners' witness and NHSL witness.

The FPIC methodology used for this project is presented as a diagram in Figure 31. It has embedded in several requirements of the RSPO Principle and Criteria. The social team of NHSL have completed the following steps:

- 1. Scoping, Identification, and interest of communities:
- 2. Elaboration of the FPIC process with stakeholders:
- 3. Participatory Mapping, Participatory SEIA, and Participatory HCV Assessment:
- 4. Inform and negotiation

## 3.7.1.1 STAKEHOLDER ENGAGEMENT

Stakeholders consulted during the HCV and ESIA process are listed in Annex 1. The details of the concerns and recommendations of each member are presented in the ESIA report (Integems, 2016). Major concerns included:

- Employment for local community members;
- Details of the project commencement should be properly communicated with each community;
- Members of the leakage belt communities should be considered;
- The GRNP expressed interest in a mutual cooperation between the GRNP and Natural Habitats for management of HCVs and monitoring.

# 4 SUMMARY OF MANAGEMENT PLANS

### 4.1 TEAM RESPONSIBLE FOR DEVELOPING MANAGEMENT PLANS

<b>Contact Persons</b>	Position	Entity
Sam Mostyn	Group Director of Operations	Natural Habitats Group
Peter Pijpers	Country Manager	Natural Habitats Sierra Leone
		Ltd.
Jessenia Angulo	Group Sustainability Manager	Natural Habitats Group
Lilian Garcia	West Africa Sustainability	Natural Habitats Group
	Coordinator	
Mustapha John Bull	Plantation Manager	Natural Habitats Sierra Leone
		Ltd.
Yufusu Moiwa	Sustainability Manager	Natural Habitats Sierra Leone
		Ltd.

Table 12 Organisational Information and Personnel Involved in Planning and Implementation

The overall responsibility for the development, day-to-day coordination, and administration of the implementation of the Environmental Social Management Plan (ESMP) lies with Natural Habitats' Executive Management.

The Sustainability team at headquarters will provide key support to all the local managers in each key area of the organization. Since Natural Habitats is an integrated group, it is very important that the guidance and NH policies and procedures are tailored and updated to fit the local context. Figure 32 shows how the sustainability-ESMP team is structured and how the support is aligned to each key area.

An Environmental-Social Management Unit (EMU) will be established to assist the organisation in the implementation of the actions to avoid, minimize and/or mitigate potential social and environmental Impacts.

Natural Habitats will form a Health and Safety Committee (HSC) that will meet regularly to address pertinent issues for the prevailing phase of works, non-compliances with the ESMP and actions needed in order to comply. Environmental management (protection) and monitoring plans schedule will be prepared by contractors and the NH team in accordance with the Project's ESMP.

Natural Habitats will be responsible for developing and implementing public relations procedures and communications for the Project to ensure the continuation of consultation process ensure transparency and build up trust and confidence about the Project. Regarding environmental and social impacts, Natural Habitats will use its public relations procedures and communications to make known details of the Project, it's time schedule and impacts.

In order to establish a direct communication channel that will ensure a proper land acquisition process Development and Grievance Committee has been established. The committee is directly involved in the negation process and provides a valuable feedback.

Natural Habitats will create the position of Health, Safety and Environment (HSE) Manager to ensure that the mitigation measures and other requirements set forth in the ESMP are adhered to. Natural Habitats will appoint a HSE Coordinator during the plantation development and the mill construction and operation phases of the Project.

The following guidelines will apply to the functions of the HSE Coordinator:

- The HSE Coordinator should have the ability to understand the contents of the ESMP and explain it to the different contractors, the site staff, the supervisors and any other relevant personnel;
- The HSE Coordinator would have to be on site to supervise environmental actions associated with plantation development and mill construction and operation activities;
- The HSE Coordinator should be able to understand, interpret, monitor, audit and implement the ESMP;
- He/she must give feedback to his/her hierarchy in the form of a written report.

## 4.1.1.1 MAIN MONITORING OBJECTIVES

### Air Quality

- To measure emissions of particulate matter (PM), CO2, CO and NOX on an annual basis to confirm if emissions from the POM are within the guideline limits set by relevant standards;
- To measure concentrations of dust and gaseous emissions at selected locations surrounding the Project area, so that the results can be assessed in relation to relevant international air quality standard.

### Biodiversity

- To document terrestrial flora and fauna prior to land clearing for each planting phase;
- Surface water and groundwater.

#### Some groundwater monitoring is performed in accordance with permit requirements.

- To evaluate compliance of water quality with the standards set by the permit;
- During the palm oil mill operations, to monitor surface water on a monthly basis at the main discharge points within the Project area;

- To assess the effectiveness of environmental management actions designed to minimize surface water contamination;
- To document changes in surface water flow if they occur;
- Soil.

To assess the effectiveness of environmental protection measures aimed to:

- Minimise erosion;
- Maximise sediment retention in surface runoff;
- Minimise suspended solid loads downstream of disturbed areas;
- Noise;
- Noise levels have to be taken on a monthly basis to ensure that noise levels produced by operation of the mill machinery and equipment do not exceed the applicable standards;
- Transportation;
- To document disturbances to local villagers due to equipment or product transportation if they occur;
- To avoid traffic accidents by respecting road signalization;
- To mitigate nuisance of increased traffic due to increased noise level;
- Minimise GHG emissions, through reduction strategies.

#### Social Monitoring

- To anticipate impacts potentially caused by incoming workforce;
- To evaluate the effectiveness of recruitment policy to give preference to local residents;
- To identify community concerns so that they can be addressed before they develop into serious community relations issues;
- To ensure that grievances are resolved and do not escalate into conflict;
- To ensure food security;
- To evaluate local community perception towards the Project during plantation development and operational stage;
- To support government and local communities to prevent and to combat diseases;
- To ensure that the opportunity for the spread of disease between the non-local workforce and local residents is kept to a minimum by multiple sensitisation meetings;
- Avoid any deterioration in public health and environmental sanitation as a result of the project.

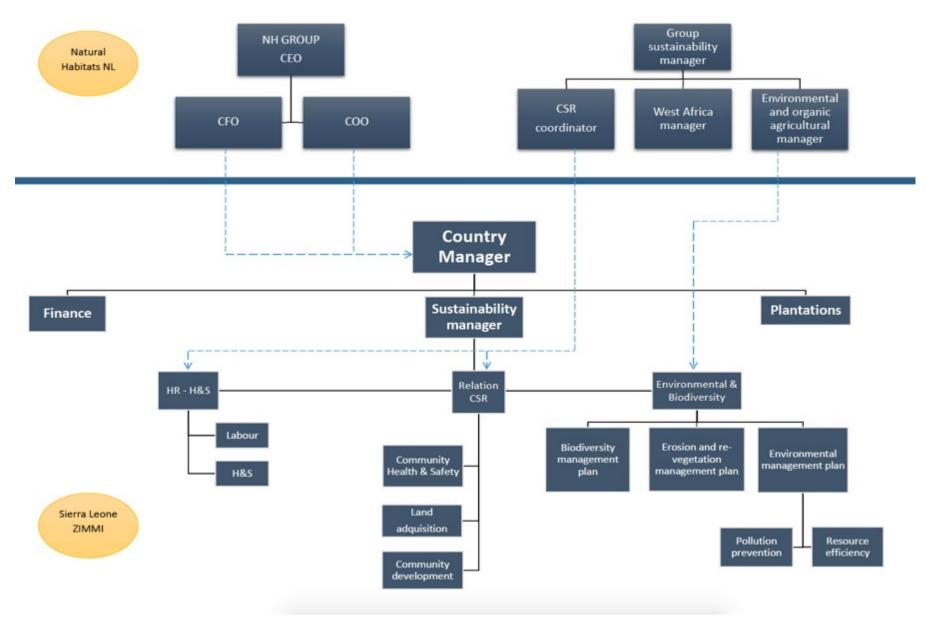


Figure 32 Sustainability-ESMP Team

85

Operational Area	<b>Operational Process</b>	Section	Scope of Management
	Production	Planning	Annual planning/ new certification project
		Agriculture	Organic management plan. Protocol for yield intensification. Training, (content) and plan. Records, evaluation system. Organic evaluation and protocol for selection.
Nursery, and plantations development (including smallholders)	Organic management and yield intensification program	Environment	Environmental impact mitigation. Biodiversity enhancement plan - HVC identification and training package. Agro-ecology plan: - Waste Management Plan - KPI on waste, water, energy reduction - All activities on CO2 GHG emissions monitoring and reduction strategies.
	Compliance with social and labour laws - Fair trade scheme and fund management	Social	Social baseline for communities and production areas. Social Action plan (to mitigate impact and to promote the Social areas of NH). Guidelines for HR Management (field). Fair price scheme.
	Farmers ICS - Management system	Certifications (Systems- processes)	ICS - Records, system to manage sourcing, and product integrity. Risk assessment. Supply chain development. Health and Safety package (H&S plan, monitoring). Contingency plans.
	Business plan	Planning	Business plan (annual targets - up to 3 year projections).
Mill (CPO)	Operations	Certifications (Systems- processes)	Operations management. Traceability (risk assessment). Food and safety (HACCP-GMP-Food Integrity - Quality). Health and Safety. HR management - social responsibility.

### Table 13 Responsibilities with Regard to the Implementation of the ESMP

			Community Impact Mitigation - social
			responsibility.
			Environmental Impact Mitigation - Biodiversity
		Environment	Enhancement.
		Environment	GHG emissions monitoring and reduction
			strategies.
		Annual planning	Annual planning (SCC, continuous improvement).
		Certifications	Traceability (risk assessment).
Exports - General	Supply chain certification	(Systems-	Food and safety (HACCP-GMP-Food Integrity -
administration	(product integrity)	processes)	Quality).
uummenuum	(produce integrity)	processes)	Recall protocol.
		Social	HR management - social responsibility
		Social	(surveillance for the local laws compliance).

# 4.2 ESIA MANAGEMENT AND MONITORING

In the table below, potential environmental and socio-economic impacts are presented together with their proposed management and monitoring recommendations.

Parameter	<b>Proposed Enhancement / Mitigation</b>	Location	Measurement	Frequen	Responsibil	Estimated
to be	Measures			cy	ity	time-frame for
monitored						completion of
						task
Ecological Impacts - Loss of habitats of diverse species of flora and fauna.	<ul> <li>Habitat survey including areas suitable for protected areas, ecological corridors and buffer zones within the plantation; use of available remote sensing materials and field surveys; detailed in the plantable area, more general in the outgrower areas; team of local and international consultants.</li> <li>To attenuate the loss of species, corridors will be left out to help the evacuation of the animals. Corridors facilitate the natural patterns of migration and will probably be most successful at protecting species.</li> <li>Biodiversity Management Plan, including delineation of important habitats to be left outside of plantation areas, including riparian zones, remnants of forests, wetlands,</li> </ul>	Within the concession	Terrestrial Biodiversity Study - Identifying various flora and fauna species and habitat, and monitoring the concentration of endangered species. Land preparation is done of stages to facilitate animal evacuation. Aquatic Biodiversity Study – biological inventory of	Annually	Natural Habitats' Environmental, Health and Safety Manager /Biodiversity Expert/Sustaina bility Manager/Extern al laboratory	Continuously
	habitats of suitable fauna, vulnerable species, biodiversity/ecological corridors, etc. The use of buffer zones.		phytoplankton, invertebrates, macroinvertebrates and macrophytes.			

#### **Table 14 ESIA Management and Monitoring Recommendations**

							89
	•	Outgrowers will be sensitised on biodiversity issues; outgrowers will be discouraged from establishing plantations within 4 km of the Gola Forest Reserve located north of the plantable area. Monitoring of the situation, using remote sensing techniques (part of environmental monitoring). Natural Habitats has a very strict no poaching policy. No hunting activities are allowed within the plantation area and regular monitoring for traps is done. Herpetofauna are supported through the preservation of the natural wetland areas. A monitored with aquatic biodiversity study.					
Hydrological, drainage and water quality (deterioration and change in local hydrology)	•	A buffer zone of 50m either side of the large rivers and 30m around wetland areas, in the concession to minimise sedimentation and river bank erosion. Design and construction of the waste water treatment system (mechanical- biological treatment). Proper operation and maintenance of the mill and POME. Identify and implement a technical solution to allow the use of treated wastewaters for irrigation of oil palm plantations to prevent non-compliance with standards and guidelines regarding the quality of the mill's effluent and negative impacts in the rivers. Consider hydrology during the design of the infrastructure (bridges (high/low water marks).	Upstream and downstream of mill on the Surrounding Rivers (when mill is in place).	Visual inspection to verify adherence to the buffer zone surrounding water sources. Measuring of water quality in boreholes and rivers - pH, conductivity, TDS, nitrate, coliforms, colour, odour, turbidity, BOD, COD, oil/grease. % of plantation with leguminous cover crops. Water monitoring program is done	Monthly	Natural Habitats' Environmental, Health and Safety Manager Water Quality/Environ mental Consultant/Hyd rologist/Hydrog eologist	Continuously

						1	, j
	•	Leguminous cover crop established will minimise soil erosion by reducing the depressive power of raindrops and acts as an impediment to surface run off. Water monitoring program is implemented to observe seasonal trends in groundwater and surface water levels to continuously confirm safe use of the resource.		monthly to record changes in water levels.			
Air quality (deterioration)	•	<ul> <li>The company will comply with the requirements of relevant environmental laws for exhaust emissions from equipment and vehicles. During purchasing of machinery preference is made to equipment that have lower emissions.</li> <li>All vehicles carrying demolition waste must be covered to prevent the spread of dust and demolition material.</li> <li>Proper operation and maintenance of the boiler plant and the dust control systems, including aiming at lowest possible moisture content of the biofuel used at the plant.</li> <li>If air pollution problems are encountered, the mill shall improve the dust removal system.</li> <li>No-burning policy to be implemented and monitored at the plantations.</li> <li>Dust control plan for the roads, basic approach being the reduction of vehicle speeds close to the communities; spraying with water, if needed.</li> </ul>	Within the concession	Maintenance records and emissions levels of all machinery used by the company. Measuring of - PM10, NOx, CO2, CO, TSP from mill chimneys.	Once there is a mill the monitoring will be twice per year.	Natural Habitats' Environmental, Health and Safety Manager/Air Quality/Environ mental Consultant	Continuously.
Solid Waste Management Issues	•	Waste Management Plan as a part of the ESAP, including responsibilities and supervision of the landfill.	Within the concession	Assessment of implementation of	Twice a year	Natural Habitats' Environmental,	Continuously

				91	
 •	All the waste formed at the mill will be utilised, either as	waste management	Health and		
	fuel or as soil conditioner in the plantations.	plan.	Safety Manager		
			/Environmental		
•	Construction of a proper sanitary landfill for household		Consultant/Was		
	and office waste and other waste, including construction		te Management		
	waste; for the company's wastes only.		Expert		
•	Municipal solid wastes (combustible or non-combustible)				
	shall be collected through the solid waste management				
	system set up for the Project.				
•	No materials containing PCBs or asbestos will be used for				
	construction.				
•	All hazardous wastes generated by the project operations				
	will be transported to waste disposal facilities outside the				
	proposed POM area.				
•	Transportation of all hazardous wastes would be				
	conducted in full compliance with Sierra Leonean laws.				
	A recycling plan will be implemented for all solid wastes				
•	including office materials where possible.				
	including office materials where possible.				
•	Waste lubricants, lube oil and/or solvents would be re-				
	used, recycled or disposed in environmentally appropriate				
	ways.				
•	Where possible. Demolition wastes from the removal of				
	existing roads should be reused during the construction of				
	new roads and other construction works on sites.			l	
				l	
•	No materials containing PCBS or asbestos will be used in				
	any construction.				
					•

Soils (fertility,			Within the	Erosion and sediment	Annually	Natural	Continuously
stability,	•	The primary amount of field preparation is carried out	concession	plan is implemented		Habitats'	
acidification, and		during the dry season, this is to avoid the risk of soil		during the plantation		Environmental,	
impact of erosion)		compaction and erosion.		establishment.		Health and	
	•	Prepare, implement, and monitor an erosion and sediment		Soil Assessment -		Safety Manager	
		control plan, which includes measures appropriate to the		Gravel content, sand,		/Environmental	
		situation to intercept, divert, or otherwise reduce the storm		silt and clay content,		Consultant/Soil	
		water runoff from exposed soil surfaces.		texture, pH, organic		Expert	
	•	Align the planting lines so that they run perpendicular to		carbon, total nitrogen,			
		the direction of the slope (following the curves of any		total and available			
		slope).		phosphorus,			
				exchangeable bases like			
	•	Integrate vegetative and non-vegetative soil stabilization		Ca, Mg, Na,			
		measures in the erosion control plan (e.g. leguminous		exchangeable acidity			
	cover crops, mulching organic matter during land		and ECEC.				
		clearing).					
	٠	Minimisation of the use of chemical fertilisers at					
		plantation. Take other measures according to best					
		practices to prevent contamination of surface and ground					
		waters.					
	•	The oil palms will be fertilised organically (with empty					
		fruit bunches and using leguminous cover plants) and					
		chemically.					
	_						
	•	Relatively small amounts of chemical fertilisers will be used based on real needs.					
		used based on real needs.					
Occupational	•	Sanitation improvement projects as a part of the Natural	Within the	Evaluation of CDAP	Twice a	Natural	Continuously
health and safety		Habitats' Community Development Action Plan (CDAP)	concession	progress. Evaluation of	year.	Habitats'	
issues		(e.g. rehabilitation of wells at the villages, construction of		H&S implementation.		Environmental,	
				Invoices and number of		Health and	

			ç
proper latrines, testing of dry toilets etc.; communities	fire extinguishers. First	Safety Manager	
commit to the maintenance of the wells and latrines).	aid kits (inventory and	/Occupational	
• Establishment of a company clinic, so that the	expiry dates), pregnant	Health & Safety	
communities' health care systems are not overburdened.	woman are noted and	Specialist	
	reassigned work away		
• Management staff will be given responsibilities to take	from agrochemicals,		
care of H&S issues in three sectors (plantations, mill,	until they have finished		
outgrowers and transportation); these responsibilities will	breast feeding. Blood		
be defined also for the mill construction and plantation	screening of		
establishment phases.	agrochemical		
• Preparation of the H&S policies, rules, and procedures	employees is done twice		
(including also issues related to prevention, monitoring,	yearly, the results are		
bookkeeping, reporting and investigation, corrective	keep by the company		
actions, etc.)	and copy given to the		
	employee for his own		
• The management shall arrange and supervise the H&S	records. Washing		
training given to the construction workers, the mill and	stations are erected next		
plantation workers and the outgrowers.	to storage facilities.		
• Regular supervision of the adherence to the H&S rules,	Records of anti-venom		
e.g. the use of protective equipment, especially in	use, storage conditions		
application of herbicides and pesticides.	and expiry dates on		
	venom. H&S training		
• Workers must wear PPE during their work, workers are	records (given once per		
only allowed on site if they have correct PPE on.	year and during		
• Smoking is prohibited (and any other open flames) within	induction for new		
the vicinity of chemical and hydrocarbon storage facilities	employees).		
and refuelling/maintenance areas.			
. First sufficient is been in high side space for a			
• Fire extinguishers are keep in high risk areas for use			
during accidents.			

						94
	<ul> <li>Pregnant and breast feeding women are prohibited from working with any agrochemicals and reassigned to appropriate work duties.</li> <li>First aid kits are distributed in the different plantation areas, these are always within the expiry dates and workers as part of their H&amp;S training receive guidance on how to use the contents.</li> <li>Conduct regular blood screening of employees that handle and apply agrochemicals.</li> <li>Eye wash and emergency stations are built next to agrochemical storage facilities.</li> <li>Anti-venoms for common poisonous snakes in the year are keep in the company's medical centre. Storage conditions are maintained constantly (refrigerated).</li> <li>All workers as part of H&amp;S training will receive training of safety in the field (such as identifying and avoiding</li> </ul>					
W7 (	snakes), and what to do in case of bites.	The day of the second		D. C	Net set	Curtinu 1
Water pollution due to sewage from base camp or agro-chemical usage	<ul> <li>Design and construction of the waste water treatment system mechanical- biological treatment.</li> <li>Identify and implement a technical solution to allow the use of treated wastewaters for irrigation of oil palm</li> </ul>	Upstream and downstream of mill on the	Measuring of - pH, conductivity, TDS, nitrate, coliforms, colour, odour, turbidity, BOD, COD, oil/grease	Before mill – annually. With mill - monthly	Natural Habitats' Environmental, Health and Safety Manager	Continuously
	plantations to prevent non-compliance with standards and guidelines regarding the quality of the mill's effluent and negative impacts in the river.	surrounding water courses.			/Environmental Consultant/Wat er Specialist	

						95
	<ul> <li>Proper storage tanks with secondary containment for oils and other chemicals at the mill, including oil and chemical book-keeping.</li> <li>Proper chemical storage to be constructed for plantation chemicals, including pesticides and fertilisers, to minimise risks for human health and the environment, including chemical book-keeping.</li> <li>Emergency response plan and equipment available and appropriate training given to the staff.</li> </ul>					
Water or soil pollution from chemical storage	<ul> <li>All effluent exiting from mechanical workshops, garages and similar facilitates will have their own independent drainage system, which will be enhanced with oil/water separators to ensure that no oily hydrocarbon exits to the outside of these facilities.</li> <li>Proper storage tanks with secondary containment for oils and other chemicals at the mill, including oil and chemical book-keeping.</li> <li>Machinery (vehicles, trucks, motorbikes) are maintained to good condition to prevent oil leakages. Waste oils from the machinery is treated is correct way to prevent water or soil pollution.</li> <li>Areas to be used for fuel storage and refuelling are constructed with precautionary measure to ensure safe operations (e.g. spill kits, retaining walls etc.). Contaminant trays around fuel storage tanks (diesel etc.) are installed. All storage tanks should be above ground and in bunds with impervious liners.</li> </ul>	Within the concession	Evaluation of storage of chemicals and safety standards, machinery maintenance records, record keeping and invoices of emergency response equipment.	Monthly	Natural Habitats' Environmental, Health and Safety Manager /Environmental Consultant/Soil expert	Continuously

							96
Pest Management	•	Proper chemical storage to be constructed for plantation chemicals, including pesticides and fertilisers, to minimize risks for human health and the environment, including chemical book-keeping. Emergency response plan and equipment available and appropriate training given to the staff.	Within the	Evaluation of pest	Monthly	Natural	Continuously
	•	Integrated Pest Management Plan to be implemented to minimise the use of pesticides (no use of paraquat by Natural Habitats and its outgrowers, replaced by weeding by hand in the plantations and nursery). The encouragement of biological control of pests, including planting nectar-producing plants: the adoption of agronomic methods that minimise the risks of pest outbreaks; and use of selective chemicals and application methods with minimal side-effects. Proper chemical storage to be constructed for plantation chemicals, including pesticides and fertilisers, to minimise risks for human health and the environment, including chemical book-keeping. The buildings are lockable with concrete floors.	concession	occurrences and treatments. Storage conditions and records. IPM practices will be recorded and monitored.	Monthly	Habitats' Environmental, Health and Safety Manager /Environmental/ Pest Consultant	Continuousiy
Emission of pollutants which result from transportation of FFB to the palm oil mill and CPO to market centres	•	The dust and noise generated that will be generated by the transportation of the fresh fruit bunch and the palm oil can be attenuated by the installation of traffic signage, speed limitation, installation of speed bumps, the reduction of vehicle speeds in the fields and near communities and	Within the concession (particularly surrounding the mill and office)	Monitoring of dust and noise levels (particles and decibels). Maintenance records of machinery.	Weekly	Natural Habitats' Environmental, Health and Safety Manager /Traffic Expert/Environ	Continuously

							97
and increased		spraying with water, if needed. PPE of face masks are				mental	
traffic		used by those exposed to high dust levels.				Consultant	
	•	Regular maintenance of machinery (vehicles etc.) in good					
		operating condition to minimize greenhouse gases					
		emissions.					
Emission of	•	Proper operation and maintenance of the boiler plant and	Within the	Regular maintenance	Weekly and	Natural	Continuously
pollutants that		the dust control systems, including aiming at lowest	concession	records are maintained	monthly	Habitats'	
result from		possible moisture content of the fuel used at the plant.		and verified every		Environmental,	
combustion of	•	If air pollution problems are encountered, the mill shall		month. Air quality		Health and	
fibre and palm		improve the dust removal system.		monitoring will be		Safety	
nuts and fossil	•	No-burning policy of Natural Habitats to be implemented		carried out at the point		Manager/Enviro	
fuel used in the		and monitored at the plantations.		source and in specific		nmental/Air	
standby				locations (selected in		Quality	
generators				accordance with the		Consultant	
				dispersion model),			
				around the mill is			
				monitored using an			
				appropriate device.			
				Signs of burning on the			
				plantation are closely			
				monitored and any fires			
				are recorded.			
Noise nuisance	•	In areas where excessive noise may occur, noise	Within the	Monitoring of noise	Monthly	Natural	Continuously
		countermeasures should be applied, such as acoustic	concession	levels during different		Habitats'	
		insulation.		operations and locations		Environmental,	
	•	Natural Habitats will ensure that the location of the POM				Health and	
		is far from existing residential and that the noise in the				Safety	
		environment is not major problem.				Coordinator	
						/Noise Expert	

					-	-	98
	•	Noise Monitoring Programme is undertaken to ensure					
		noise levels are kept within acceptable levels.					
	•	A HSE coordinator will endeavour to keep noise					
		generating activities associated with construction activities					
		to a minimum and within working hours.					
	•	Machinery and engine-operated equipment should be					
		fitted with adequate silencers or mufflers to help minimise					
		the noise they generate. Efforts should be made to keep					
		the noise level to the World Bank Guidelines Standard					
		limit of 85 decibels (dB).					
Job	٠	The senior management of Natural Habitats will receive	Local	Annual reports are	Annually	Natural Habitats	Continuously
Opportunities/Em		and review periodic assessments of job	communitie	provided for the		(SL) Ltd /Social	
ployment of Local		opportunities/employment of local residents and the	S	affected communities		Scientist/Resear	
Residents		effectiveness of the plans (CDAP, ESMP etc.) as well as		on issues that are of		cher	
		unusual events that have occurred and have resulted in		concern to those			
		environmental and or social impacts (some unusual events		communities (e.g.			
		may require immediate notification).		Makpele Chiefdom			
				Council about the			
				progress in			
				implementation of the			
				ESMP and CDAP).			
Small holder and	٠	The senior management of Natural Habitats will receive	Within the	Annual report with	Annually	Natural Habitats	Continuously
out-grower		and review periodic assessments of the Smallholder/Out-	concession	assessment of schemes.		(SL) Ltd /Social	
scheme		grower Scheme.				Scientist/Resear	
						cher	
Economic	•	The senior management of Natural Habitats will receive	Within the	Annual report with	Annually	Natural Habitats	Continuously
development in		and review periodic assessments of economic	concession	assessment		(SL) Ltd /Social	
the region		development in the region.				Scientist/Resear	
						cher	

Social welfare,	•	The senior management of Natural Habitats will receive	Within the	Annual reports are	Annually	Natural Habitats	Continuously
improvement of		and review periodic assessments of social welfare,	concession	provided for the		(SL) Ltd /Social	
local skills and		improvement of local skills and enhanced access to market		affected communities		Scientist/Resear	
enhanced access		for the local farmers.		on issues that are of		cher	
to markets for the				concern to those			
local famers				communities (e.g.			
				Makpele Chiefdom			
				Councils about the			
				progress in			
				implementation of the			
				ESMP/ESAP and			
				CDAP			
Loss of or	•	Natural Habitats to keep track of planned and	Within the	The senior management	Twice a	Natural Habitats	Continuously
reduced access to		implemented plantation areas, and to secure that enough	concession	of Natural Habitats will	year	(SL) Ltd /Social	
agricultural land		land is left for agriculture and collection of forest/garden		receive and review		Scientist/Agricu	
livelihood		products in the concession area; linked to the plantation		periodic assessments of		ltural	
assets/food		management and environmental monitoring systems		loss of or reduced		Researcher	
security	•	Regular consultations with local communities; use of a		access to agricultural			
		grievance system		land livelihood assets			
	•	Monitoring of the land use situation, the disbursement and		and the effectiveness of			
		distribution of the lease payments, and the operation of the		the environmental			
		grievance system by an independent actor.		management.			
	•	Programme and relevant plans (CDAP, ESAP etc.) as well					
		as unusual events that have occurred and have resulted in					
		environmental and or social impacts (some unusual events					
		may require immediate notification).					
Population	•	The senior management of Natural Habitats will receive	Within the	Annual reports are	Annually	Natural Habitats	Continuously
movement and		and review periodic assessments of potential conflicts	concession	provided for the		(SL) Ltd /Social	
potential conflicts		from unrealistic expectations held by the communities		affected communities		Scientist/Resear	
from related to		with regard to benefits created by the project.		on issues that are of		cher	

							100
labour and				concern to those			
unrealistic				communities (e.g.			
expectations held				District and Chiefdom			
by the				Councils about the			
communities with				progress in			
regard to benefits				implementation of the			
created by the				ESMP/ESAP and			
project				CDAP).			
Vehicular traffic	•	Road safety programme to be designed and implemented	Within the	Traffic Count (Average	Monthly	Natural Habitats	Continuously
and safety risk		(speed limits, road bumps at the risky areas, possible	concession	Annual Daily Flow by		(SL) Ltd	
		speed control equipment in company trucks, training of		vehicle types), Number		/Traffic	
		drivers, monitoring of compliance).		of accidents/incidents.		Consultant	
	•	Safety awareness campaigns arranged at villages and at					
		schools.					
Archaeological	•	If during land preparation an archaeological site or item is	Within the	Communication records	With the	Natural Habitats	Continuously
sites		discovered, work will be immediately stopped and the	concession	with authorities	discovery of	(SL) Ltd.	
		relevant authorities contacted to give guidance on how to		concerning discovery.	an	Plantation	
		proceed.		Evidence of supervised	archaeologi	Manager	
				treatment e.g. removal	cal		
				of artefacts.	significant		
					item or		
					place.		
Road and related	•	Roads are designed to follow the geographical features of	Within the	Road maintenance	Monthly	Natural Habitats	Continuously
infrastructure		the landscape (topography, contours).	concession	records.		(SL) Ltd.	
	•	Erosion of constructed haulage roads will be minimised				Plantation	
		through drainage construction, intensive compaction and				Manager	
		by allowing trees to overhang the roads thereby reducing					
		the impact of rain on the ground.					
			1		1		
	•	Roads are constructed perpendicular to the predominate					

•	Road maintenance is regularly done to prevent the			
	degradation of the road surface.			
•	Ditches are established for storm water run-off.			

# 4.2.1.1 KEY PERFORMANCE INDICATORS (KPIS)

In order to achieve the aims of the ESMP the use of Key Performance Indicators (KPIs) will be followed. KPIs are tools to facilitate effectiveness of the monitoring process and the indicators include:

Air (ambient + emissions):

- Carbon dioxide (CO2)
- Carbon monoxide (CO)
- Nitrogen oxides (NOX)
- Methane (CH4)
- Particulate (PM10)
- Greenhouse gas emissions from fuel use in field and mill operations

# Soil and Water:

- Total Hydrocarbons (TH)
- Biological Oxygen Demand (BOD)
- Chemical Oxygen Demand (COD)
- Total Suspended Solids (TSS)
- Agrochemicals (N, P, K, Mg)

### Noise:

• Noise level measurements

# Quantity of water produced:

• Monitoring of POM effluent discharged

# Hazardous and domestic waste produced:

• Monitoring of Waste Management Plan

### Pesticides

• Monitoring of Pest Management Plan

The frequency of sample monitoring is to be guided by internationally accepted good environmental practices. Records shall be kept of all monitoring for future reference and guidance.

# The Environmental Monitoring Plan could cover the following:

- General environment
- Air emissions
- Biodiversity
- Surface water and groundwater
- Soil
- Noise and dust emissions
- Social monitoring

## 4.3 HCV MANAGEMENT AND MONITORING

The total number of hectares allocated as HCV management areas area:

- The GRNP and leakage belt (19.234,4ha);
- All wetlands and rivers including the 50m buffer zone (4.870,78ha);
- Riparian forest (1608,49ha);
- Natural Forest Remnants (1686,24ha);
- Settlements and sacred sites (305,93ha);
- Cultivated areas (740,55ha).

# 4.3.1.1 THREAT ASSESSMENT

Current threats to HCVs on site are listed in Table 15. The proposed oil palm plantation is anticipated to result in a loss of habitat, including HCV areas. When an area has been identified to hold outstanding significance or critical importance by the HCV assessment, management measures should be implemented to secure its value. This does not necessarily preclude development, however and three primary management options are prescribed (Jennings, 2004):

- Protection of the area (through reserves, zones and;
- Modifications or constraints on operations (mitigation measures will be provided to reduce the overall impact on natural areas) and
- Restoration activities (forest integrity can be restored with rehabilitation interventions or removal of alien plants).

НСУ Туре	Stressor	Potential	Source	Note
		Impact		
HCV 1	Loss of forest	Very high	Illegal logging	Remnant forest
	remnant habitat			area is reducing
				due to illegal
				logging. This
				result in loss of
				Red Data trees,
				as well as habitat
				for threatened
				fauna.
HCV 3	Loss of riparian	High	Expansion of	Natural areas
	forest		communities	have been
			into natural	cleared for local
			areas	villages, often on
				the edge of
				forests and
				wetlands.
			Expansion of	Clearing for
			cultivation into	cultivation of
			natural areas	Sorghum, Cacao
				and other crops
				was observed.
HCV 3	Loss of faunal	High	Hunting for	Red Data fauna
	diversity		bushmeat	were recorded at
				local markets
				and in captivity
				in villages.
HCV 4	Loss of wetland	Very high	Conversion of	Rice paddies
	areas		wetlands to rice	were found to be
			paddies	planted in some

## Table 15 Main Current Threats to the HCVs Identified in the Project Area

				wetland areas
				and this is likely
				to increase.
HCV 5 & 6	Degradation of	Medium	Water	Sewage effluent
	water quality		contamination	is released into
			from local	wetlands. Locals
			household use	make use of
				rivers to bathe
				and wash
				clothing/general
				household items.

# 4.3.1.2 MANAGEMENT AND MONITORING

No additional areas have been included as HCVMA's other than the HCV areas identified on site, covering 25.293,13ha. If the HCV areas outside of the leakage belt are preserved, the link to the GRNP will be maintained.

The following recommendations were made for monitoring and management:

- Maintain and manage the buffer (leakage belt) at the interface between the Natural Habitats concession and the GRNP. The decision by Natural Habitats to establish a 4km buffer zone across the northern boundary bordering the GRNP is commendable and should mitigate any direct and indirect ecological impact on the GRNP;
- The Mano River represents the border between Sierra Leone and Liberia and the 50m buffer along the banks of the river needs to be appropriately managed;

More people are expected to move into the Makpele Chiefdom due to the expectation of emerging employment opportunities from the proposed oil palm project. Appropriate educational programmes should be defined with local government authorities, to provide adequate social infrastructure and services to make people less dependent on the natural resources of the area;

All remnant forest patches such as the pocket of forest adjacent to Kaina village and other ecologically sensitive areas such as wetlands, riparian vegetation should be left untouched within the concession. Those areas that are not suitable for the planting of oil palm and must remain undeveloped to serve as biodiversity plots which must be managed as integral part of the plantation. Biodiversity corridors serve as suitable habitat for remnant fauna and flora and are important for

local biodiversity on the concession. All forms of habitat degrading activities such as hunting, farming and logging must be prohibited from the biodiversity management areas (MA's) and corridors;

- It is recommended that fauna and flora monitoring with a focus on habitat, vegetation, large and small mammals, birds, reptiles, fish, and amphibians be facilitated on an annual basis. Results of these studies will provide site specific mitigation and management for the biodiversity within the concession for Natural Habitats;
- It is recommended that roads be carefully maintained with appropriate drainage ditches. Gabions and other erosion mitigation measures may be applied wherever necessary.
- Recommendations to manage illegal bushmeat hunting:
  - Hunting for bushmeat by outsiders will need strong measures to limit this:
  - Using gates or booms on forest roads where people enter with vehicles;
  - Using forest guards to patrol the area;
  - Information and education about the most endangered species;
  - Working with government Wildlife Departments and the GRNP to report incidents and help ensure unlawful hunting does not occur; and
  - Signs warning against illegal activities.

In terms of meeting RSPO requirements, Natural Habitats is required to adhere to the following:

- Identify specific MAs within the concession area;
- Develop and implement a management plan and associated maps for each of the MAs that can be easily applied by staff working on the ground;
- Develop and implement a monitoring plan for each of the MAs; and
- Do not expand into areas of natural forest as per RSPO regulations.

Overall threats to HCV areas identified and proposed mitigation actions are presented in Table 16.

Affected	Impact	Description of the	Proposed Mitigation Actions	Monitoring Actions
HCV		(Potential)		
		Impact		
HCV1: Species diversity	Loss of species diversity	There is a potential impact of loss of species diversity (if any of the forested areas or wetlands be cleared for planting)	<ul> <li>The GRNP and the associated leakage belt should be completely excluded from the development.</li> <li>A farming education program with a focus on reducing the reliance on bush meat and increasing the reliance on domestic animals would reduce the hunting pressure on these animals.</li> <li>An environmental education programme should be initiated by Natural Habitats as a contribution to the local communities and to promote the conservation of the GRNP for its</li> </ul>	<ul> <li>Development plans including areas to be excluded are clearly communicated to company employees, communities, and any external contractors. Records of meetings and minutes are kept.</li> <li>Training programs are conducted and training records are kept, new trainings are conducted with any new farmers and retraining's conducted yearly.</li> <li>Environmental education program progress is monitoring against process and evidence of implementation in available.</li> <li>Yearly satellite imagery shows the maintenance of the corridor between riparian forest and the GRNP.</li> <li>All buffer zones are clearly communicated to company employees, communities, and any external contractors. Records of meetings and minutes are kept.</li> </ul>
HCV2, HCV3, HCV4	Loss of habitat will result in the loss of HCV 2, 3 and 4	Loss of habitat will result in the loss of HCV 2, 3 and 4 if any forest remnants or riparian forests are	critical biodiversity value. The corridor between the riparian forest and GRNP should be maintained. A buffer of 50m has been placed around the Mahoi and Mano rivers and it is strongly recommended that this	<ul> <li>Records and results of new freshwater surveys are conducted and results communicated to relevant stakeholder. New surveys to monitor populations are conducted every three years.</li> <li>Collaboration with GRNP concerning a chimpanzee monitoring program is established. Records of meeting and minutes are kept.</li> <li>Sustainable logging plots will be established in within the plantation using fast growing and non-endangered species. Before the species reach maturity, sustainable logging practices</li> </ul>

		108
cleared for	area, as well as the riparian forest is	will be emphasized (not logging natural forest patches, only
planting. Further	excluded from the plantable area;	cutting fast growing non-endangered species, replacing cut trees
to this, wetlands	Additional freshwater ecological	with replacement planting).
	surveys are required in order to	
provide critical	determine the presence of cryptic,	
habitat for	migratory, and elusive species.	
important endemic	• The natural forest remnant areas	
aquatic biota and	identified in this report should be	
habitat loss is a	incorporated into the chimpanzee	
major threat. Of	monitoring plan for the GRNP in	
5	collaboration with the GRNP staff;	
particular concern	Sustainable logging should be	
are:	promoted in villages adjacent to these	
Forest remnants;	forest patches by Natural Habitats as	
Riparian forest	aforementioned for the riparian forests.	
linked to the		
GRNP; Wetlands;		
Mahoi and Mano		
Rivers.		

HCV5, HCV6	Loss of community needs in terms of natural resources	There is no expected risk that the local settlements will be directly affected by the proposed development. Natural Habitats will not plant in any existing villages or settlements. Community needs in terms of natural resources, however, may be lost if the habitats referred to for HCV2, 3, and 4 are lost.	<ul> <li>Villages and farmlands must be avoided. The following MA's should be excluded from the development footprint.</li> </ul>	<ul> <li>Development plans including areas to be excluded are clearly communicated to company employees, communities and any external contractors. Records of meetings and minutes are kept. Updated satellite imagery shows that restricted areas are not being developed.</li> </ul>
---------------	--	--	---	--

# 4.3.1.3 SOIL MANAGEMENT AND MONITORING

Management and mitigation measures are not necessary because there will not be any planting on fragile and marginal soils.

### 4.4 GREENHOUSE GAS EMISSION MANAGEMENT AND MONITORING

### 4.4.1.1 GHG EMISSIONS ASSESSMENT FOR NEW PLANTINGS

By stratifying the concession into the relevant carbon stocks, it shows an abundance of low carbon stock (shrub and open land) areas that can be used for development. Thus, avoiding areas of high carbon stock that would generate large emissions during conversion. The next stage is to integrate these areas with social and HCV set-asides, as seen in Figure 33. This allows us to identify and avoid HCV areas and community set-asides, in addition to low carbon stock areas.

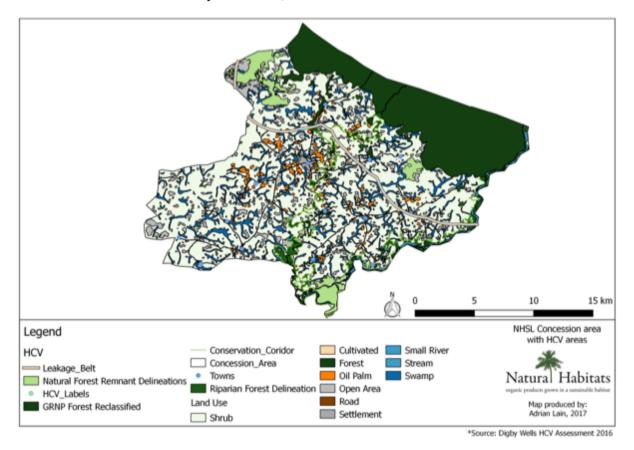


Figure 33 With Integrated Social and HCV Classifications

### 4.4.1.2 DEVELOPMENT SCENARIOS

Based on carbon stock and HCV maps, two scenarios were developed to estimate the different potential emissions of the proposed NPP area.

Assumptions Used for the Calculator that are the Same for Both Scenarios

- A yield of 20tFFB/ha.
- Fuel use of 631/ha/yr for field and transport, fuel use in the mill of 0,45lt/FFB processed.
- No conversion of peat soil.
- Vigorous growth for oil palms.

- Oil extraction rate of 22%.
- 100% of POME is diverted to anaerobic digestion ponds.
- 50% of empty fruit bunches (EFB) applied directly to the field, 50% of EFB converted to compost.

#### Table 17 Description of New Development Scenarios

Scenario One	<ul> <li>Fertiliser use is restricted to the nursery (19ha) and applied at rate of Phosphate<sup>5</sup> 12kg/ha/yr and Potassium Chloride<sup>6</sup> 20kg/ha/yr. This is to maintain the whole plantation as a completely organic operation, as the seedlings are certified organic before they reach the age of commercial production.</li> <li>All HCS areas are reserved for conservation purposes, preventing the development of these high carbon stock areas.</li> </ul>
Scenario Two	<ul> <li>Half the plantation (3750 ha) is managed organically (non-synthetic inputs and compost application), and the other half (3750 ha) is managed conventionally with compound fertiliser application specialised for oil palms (Commercial Name: MPOB 1 with a formula of: 10%N+5,4%P2O5+16,2%K2O+2,7%MgO+0,5%B2O3).<sup>7</sup> With an application rate of 1287kg/ha/yr in the conventional 3750 ha plantation.</li> <li>All HCS areas are reserved for conservation purposes, preventing the development of these high carbon stock areas.</li> </ul>

#### Table 18 Showing the Main Emission Difference Between the Scenarios

	Scenario One	Scenario Two
Planting Area (ha)	7500	7500
HCS Forest Set	10185	10185
Asides (ha)		
Combined Fertiliser	3135	13114,02
+ N2O Emissions		
(tCO2e)		

<sup>&</sup>lt;sup>5</sup> X5Y(PO4)3: Phosphate (P2O5) from rock phosphate, K2O from muriate of potash.

<sup>&</sup>lt;sup>6</sup> Potassium Chloride = MOP = muriate of potash.

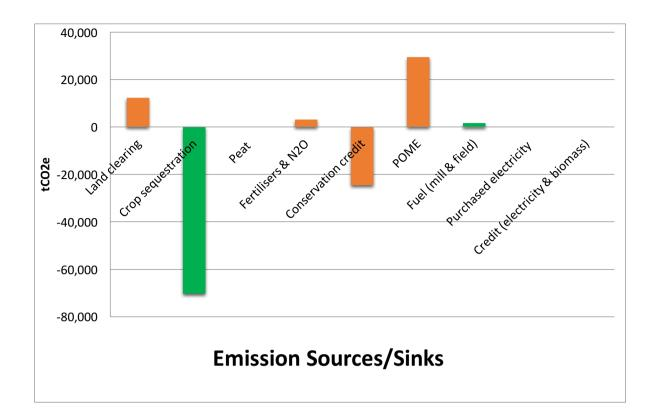
<sup>&</sup>lt;sup>7</sup> Complex fertilizer: N from sulphate of ammonia, P2O5 rock phosphate, K2O from muriate of potash.

# 4.4.1.3 SCENARIO ONE

Summary of results			
Field emissions & sinks (Assumes vigorous g	growth for oil pal	m - for use	
by large scale operations)			
	t CO <sub>2</sub> e	t CO <sub>2</sub> e/ha	t CO <sub>2</sub> e/t FFB
Land clearing	12.341,08	1,65	0,08
Crop sequestration	-70.215,33	-9,36	-0,47
Fertilisers	395,30	0,05	0,00
N2O	2.740,13	0,37	0,02
Field fuel	1.474,25	0,20	0,01
Peat	0,00	0,00	0,00
Conservation credit	-24.545,85	-3,27	-0,16
Total	-77.810,43	-10,37	-0,52
Mill emissions & credit	tCO <sub>2</sub> e	t CO <sub>2</sub> e/ha	tCO2e/tFFB
POME	29.403,52	3,92	0,20
Mill fuel	210,61	0,03	0,00
Purchased electricity	0,00	0,00	0,00
Credit (excess electricity exported)	0,00	0,00	0,00
Credit (sale of biomass for power)	0,00	0,00	0,00
Total	29.614,12	3,95	0,20
Total emissions, tCO <sub>2</sub> e (field and mill)	-48.196		
Allocation:			
t CO <sub>2</sub> e/t CPO	-1,46		

 Table 19 Projections of GHG Emissions from Scenario One

Figure 34 Scenario One: Showing Emissions Sources and Sinks



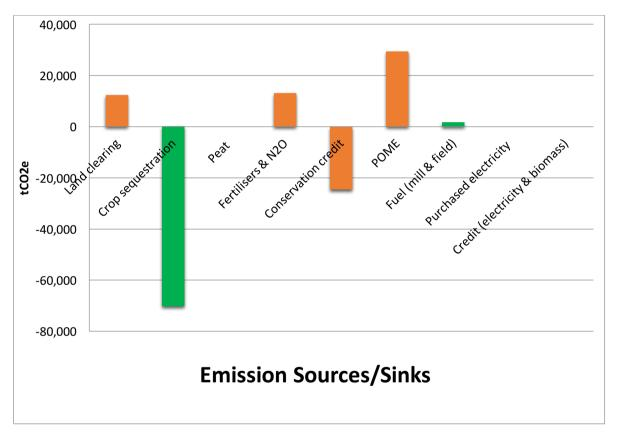
# 4.4.1.4 SCENARIO TWO

Table 20 Projections of GHG	<b>Emissions from Scenario Two</b>
-----------------------------	------------------------------------

Summary of results			
Field emissions & sinks (Assumes vigoro	ous growth for oil p	alm - for use by lar	ge scale
operations)			
			t CO <sub>2</sub> e/
	t CO <sub>2</sub> e	t CO <sub>2</sub> e/ha	FFE
Land clearing	12.341,08	1,65	0,08
Crop sequestration	-70.215,33	-9,36	-0,47
Fertilisers	7.381,93	0,98	0,05
N2O	5.732,09	0,76	0,04
Field fuel	1.474,25	0,20	0,01
Peat	0,00	0,00	0,00
Conservation credit	-24.545,85	-3,27	-0,16
Total	-67.831,84	-9,04	-0,45
Mill emissions & credit	tCO <sub>2</sub> e	t CO <sub>2</sub> e/ha	tCO <sub>2</sub> e/tFFE
POME	29.403,52	3,92	0,20
Mill fuel	210,61	0,03	0,00
Purchased electricity	0,00	0,00	0,00
Credit (excess electricity exported)	0,00	0,00	0,00

Credit (sale of biomass for power)	0,00	0,00	0,00
Total	29.614,12	3,95	0,20
Total emissions, tCO <sub>2</sub> e (field and			
mill)	-38.218		
Allocation:			
t CO <sub>2</sub> e/t CPO	-1,16		

Figure 35 Scenario Two: Showing Emissions Sources and Sinks



### 5 CONCLUSION

Both scenarios will net sequestration of CO2 from the atmosphere. However, because of Natural Habitats Group commitment to organic practices Scenario 1 has been selected. This will maximise the developments' ability to mitigate the potential emissions sources of inorganic fertilisers. This will allow all of the 7500 ha plantation to be maintained under wholly organic practices. This scenario also includes conserving all identified HCS and HCV areas, and maintaining appropriate communities' areas. -1,47 t CO2e/t CPO is estimated as the potential emission (sequestration) from our proposed development.

### 5.1.1.1 FINAL DEVELOPMENT MAP

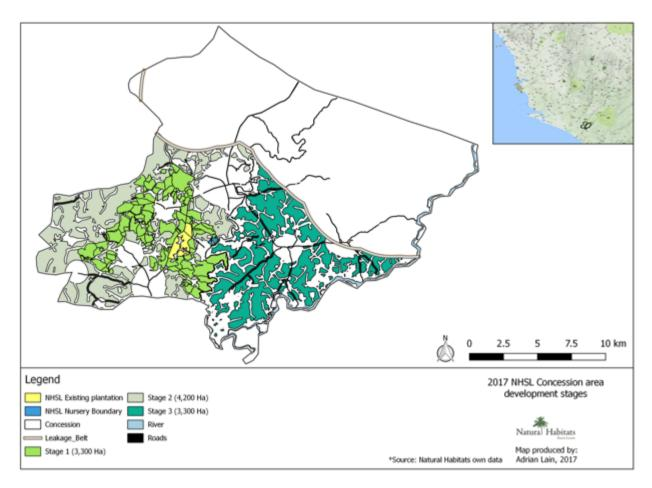


Figure 36 The Development Stages<sup>8</sup>

Figure 36 takes into consideration all constraints of the development;

- Social (community areas with relevant buffer zones);
- High conservation areas (with relevant buffer zones);
- High carbon stock areas (with relevant buffer zones);
- Infrastructure (roads with relevant buffer zones).

The remaining areas of low carbon stock values (shrub and open land) are delineated for development. This is done in two main stages, with land (stage 3) also being allocated for a possible independent outgrower scheme. Stage one and two sees the conversion of 921 ha of open land and 6607 ha of shrubland to oil palm plantation with a combined carbon value of 12.156,28tC.

<sup>&</sup>lt;sup>8</sup> Stage 3 is a proposed outgrower scheme.

## 5.1.1.2 FINAL GHG PROJECTION CHART

Summary of results			
Field emissions & sinks (Assumes vigorous g	rowth for oil palm	n - for use	
by large scale operations)			
	t CO <sub>2</sub> e	t CO <sub>2</sub> e/ha	t CO <sub>2</sub> e/t FFB
Land clearing	12.341,08	1,65	0,08
Crop sequestration	-70.215,33	-9,36	-0,47
Fertilisers	395,30	0,05	0,00
N2O	2.740,13	0,37	0,02
Field fuel	1.474,25	0,20	0,01
Peat	0,00	0,00	0,00
Conservation credit	-24.545,85	-3,27	-0,16
Total	-77.810,43	-10,37	-0,52
Mill emissions & credit	tCO <sub>2</sub> e	t CO <sub>2</sub> e/ha	tCO2e/tFFB
POME	29.403,52	3,92	0,20
Mill fuel	210,61	0,03	0,00
Purchased electricity	0,00	0,00	0,00
Credit (excess electricity exported)	0,00	0,00	0,00
Credit (sale of biomass for power)	0,00	0,00	0,00
Total	29.614,12	3,95	0,20
Total emissions, tCO <sub>2</sub> e (field and mill)	-48.196		
Allocation:			
t CO <sub>2</sub> e/t CPO	-1,46		

#### **Table 21 Final GHG Projection Chart**

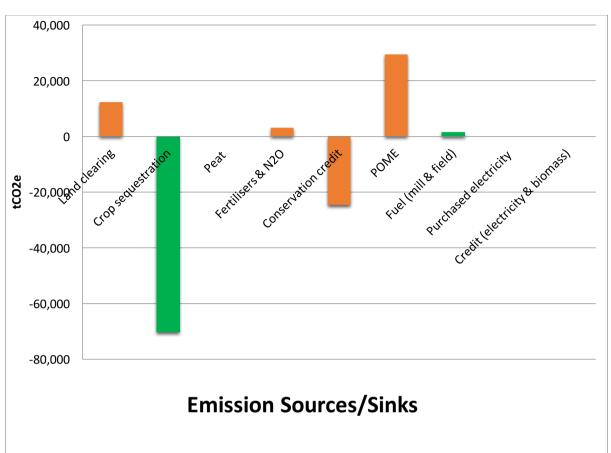


Figure 37 Showing Overall Emission Sources/Sinks of the Final Proposed Development Plan

This new development project is set to take place only on open and shrubland areas, because of these of the low carbon stock type, conversion to oil palm will lead this to be a net sequestration project. Natural Habitats Group is fully committed to not developing on peat soils, high conversation areas, community set-asides and areas of high carbon stock forest as determined through our rigorous assessment and community engagement procedures.

Natural Habitats will seek to implement additional measures to reduce our overall emission sources. Strategies for reducing net emissions:

- The use of organic materials as in-situ mulch, generated through land clearing activities, to return as much nutrients to the field. To strictly avoid carbon emitting alternatives, such as burning of the residues.
- Limit consumption of generators operating on the site, only using for essential electricity generation purposes. Alternatives for powering the water pump, office and health centre will be investigated, such as solar power generation.
- Machinery and equipment maintenance is regularly done, to will ensure that excessive emissions from unkempt machinery is reduced.

- Fuel consumption from vehicles (trunk, motorbikes etc.) is carefully monitored to ensure that trips are only done when absolutely necessary and optimised wherever possible to cover the shortest amount of distance. Staff are trained on efficient fuel use strategies.
- Road maintenance is done regularly to reduce possible negative effects on fuel consumption from driving over poor roads.
- During the settling of the mill, highly efficient equipment (such as boilers and chimney filters), are chosen to reduce potential emissions from the mill's operation.
- POME will be piped from the mill through six consecutive ponds equipped with nets to filter out the solids and with impellers for aeration.
- 25% of the POME will be diverted from the ponds to compost making, this will be an efficient way of increasing nutrient delivery to the field, without increasing emissions through synthetic fertiliser use.

Specific measures to offset our emissions:

• Increase sequestration potential of riparian areas, by supplying suitable tree seedlings from our tree nursery, for boosting the number of trees and species. Therefore, increasing the carbon sequestration potential.

### 5.1.1.3 PROCESS FOR MONITORING THE IMPLEMENTATION OF THE PLAN

Strategies for	Monitoring	Frequency	Person/s
Reducing			Responsible for
Emissions			Strategy
			Refinement
Land clearing and	During land clear	Monitoring is done	Field Supervisors
biomass treatment.	activities, field	every time a new	must report to the
	supervisors ensure	area is cleared	Plantation Manager.
	the organic material		Plantation Manager
	is mulched and		in collaboration with
	evenly distributed. It		Sustainability
	is never burnt.		Manager decide on
			any need for
			refinement.

#### Table 22 Monitoring of GHG Emissions Reduction Plan

Fuel receipts are	Every month	Plantation Manager
kept and analysed		and Finance Officer.
every month to		
monitor		
consumption levels,		
and investigate any		
cases of excessive		
use.		
During project	During project	Plantation Manager
settling alternative	settling	and Director of
energies are		Operations.
considered.		
Maintenance and	Every month	Plantation Manager
records are reviewed		and Mill Manager.
every month to		
ensure compliance		
to plan.		
Fuel receipts are	Every month	Plantation Manager.
kept and analysed.		
Trips are recorded		
and checked to		
ensure compliance		
with plan. Training		
for staff of efficient		
fuel use strategies.		
Road maintenance is		
regularly done.		
Information of	Before mill	Mill Manager and
emission potential of	equipment is	Director of
mill equipment are	purchased.	Operations.
analysed before		
purchasing.		
	kept and analysedevery month tomonitorconsumption levels,and investigate anycases of excessiveuse.During projectsettling alternativeenergies areconsidered.Maintenance andrecords are reviewedevery month toensure complianceto plan.Fuel receipts arekept and analysed.Trips are recordedand checked toensure compliancekept and analysed.Trips are recordedand checked toensure compliancekept and analysed.Trips are recordedand checked toensure compliancekapt and analysed.Trips are recordedand checked toensure complianceinformation offuel use strategies.Road maintenance isregularly done.information ofemission potential ofmill equipment areanalysed before	kept and analysed every month to monitorImage: Consumption levels, and investigate any cases of excessive use.During project settling alternative settling alternative settling alternative energies are considered.During project settling alternative settlingMaintenance and records are reviewed every month to ensure compliance to plan.Every monthFuel receipts are kept and analysed.Every monthTrips are recorded and checked to ensure compliance to staff of efficient fuel use strategies.Every monthRoad maintenance is regularly done.Before mill equipment are purchased.Information of mill equipment are analysed beforeBefore mill equipment are purchased.

Strategies for	Monitoring	Frequency	Person/s
Offsetting			<b>Responsible for</b>
Emissions			Strategy
			Refinement
A tree nursey with	At least 500	Once per year (after	HCV Manager
suitable species is	seedlings per year	planting season	
established.	are supplied for	(May-August)).	
	replanting in riparian		
	areas.		

### 6 INTERNAL RESPONSIBILITY

### 6.1.1 FORMAL SIGNING OFF BY ASSESSORS AND COMPANY

This document is the summary of ESIA (Environmental and Social Impact Assessment) and HCV (High Conservation Value) and GHG (Greenhouse Gas) assessments for the 41.218 hectares in Makpele Chiefdom, Sierra Leone, proposed for development of oil palm plantations by Natural Habitats Sierra Leone and has been accepted by the Management of Natural Habitats Group. We the undersigned accept responsibility for the assessments and summary.

### 6.1.2 STATEMENT OF ACCEPTANCE OF RESPONSIBILITY FOR ASSESSMENTS

### Signed on behalf of SEIA assessors

Julius Mattai

Managing Director/Principal Consultant Integrated Geo-information and Environmental Management Services (INTEGEMS) 8G Main Motor Road (Technical Institute Drive) Congo Cross Freetown Sierra Leone

### Signed on behalf of HCV

Philip Patton.Report Compiler and Lead High Conservation Value (HCV) AssessorDigby Wells House, Turnberry Office Park, 48 Grosvenor Road, Bryanston, 2191, South Africa.

Statement of Acceptance of Responsibility for the GHG Assessment Signed on behalf of Montrose Environmental, Jersey,

alten

Philip Patton (Pr.Sci.Nat.) Licensed HCV Assessor Director Montrose Environmental

# Signed on behalf of Natural Habitats Sierra Leone,

Jessenia Angulo Natural Flabitats

Signed on behalf of Natural Habitats Sierra Leone, Jessenia Angulo, Group Sustainability Manager. Natural Habitats

### 7 **REFERENCES**

#### 7.1.1.1 REFERENCES FOR ESIA STUDY

Agro-ecological Atlas of Sierra Leone: A Survey and Appraisal of Climate and Crop Resources Biggs, Stephen D 1983. Informal and Formal Data Collection Methods in Agricultural Research Programmes. University of East Anglia

Böhme, W, Schmitz, A. & T. Ziegler (2000). A review of the West African skink genus Cophoscincopus Mertens (Reptilia: Scincidae: Lygosominae): Resurrection of C. simulans (VAILLANT, 1884) and description of a new species. Rev. Suisse Zool., 107 (4): 777-791

Bumbuna Hydro Electric Power (2006). Bumbuna hydroelectric Project Baseline Biodiversity surveys. Final Draft Baseline Fish Survey. Nippon Koel.U.K

Cole, N.H.A. (1976). The Vegetation of Sierra Leone. Njala University College Press, Sierra Leone. Environmental and Scientific Consulting Group, 1988. *Watershed Degradation in Sierra Leone*. Final Draft Report. National Aid Coordinating Secretariat, Freetown.

ERM (2013): ESIA Report on London Mining Company Iron Ore Project in Sierra Leone FAO/UNDP/MAF. 1980. *Lineation Map of the Basement Complex of Sierra Leone*. FAO. 1995 *Irrigation and Drainage*. Paper 58.

Fishpool, L.D.C. & Evans, M.I. (2001). Important Bird Areas in Africa and Associated Islands: Priority Sites for Conservation. Pisces Publications; Cambridge: Birdlife International, 2001 Government of Sierra Leone (2003). National Biodiversity Strategic Action Plan

Gunaratnam, S and A. Nasim. March, 1981. *Water supply and sanitation*. National Action Plan. Sierra Leone. UNDP/WHO.

Hawthorne, W.D. and Jongkind, C.C.H. (2006). Woody plants of Western African forests: a guide to the forest trees, shrubs and lianes from Senegal to Ghana. Royal Botanic Gardens, Kew.

Hillers, A. (2009): Herpetological survey in the Gola Forest, South-eastern Sierra Leone

Hoogmoed, M. S. (1974). Ghanese lizards of the genus Mabuya (Scincidae, Sauria, Reptilia). Zool. Verhandelingen 138: 1-62

Institute of Marine Biology and Oceanography (2012). Fish surveys along major rivers in the Sorogbema Chiefdom. Consultancy services on behalf of the West Africa Resources diamond and gold mining project. Draft Final Report

INTEGEMS & CEMMATS (2012), Environmental & Social Impact Assessment for the Daru Oil Palm Project in Jawei Chiefdom, Pujehun District, Sierra Leone.

IUCN. (2015). IUCN Red List of Species. Gland, Switzerland.

Jongkind, C.C.H. (2004). Checklist of Upper Guinea forest species. Pp. 447-477 in: Poorter, L., Bongers, F., Kouame, F.N. and Hawthorne, W.D. (eds.) *Biodiversity of West African forests: an ecological atlas of woody plant species*. CABI Publishing, Wallingford. Kwasi Poku (2002), FAO Agricultural Services Bulletin 148, ISSN 1010-1365, Rome

Klop, E., Lindsell, J. and Siaka, A. (2008). The Biodiversity of Gola Forest, Sierra Leone. Royal Society for the Protection of Birds, Conservation society of Sierra Leone and Government of Sierra Leone.

Lebbie, A. and Guries, R.P. (1995). Enthnobotanical value and Conservation of sacred groves of the Kpaa Mende in Sierra Leone. Economic Botany 49 (3): 297-308.

Lord S. and Clay J. Environmental Impacts of Oil Palm – Practical Considerations in Defining Sustainability for Impacts on the Air, Land and Water

Modak, P. & Biswas K. 1999. Conducting Environmental Impact Assessment for Developing Countries, United Nations University.

NACSA. February 2008. Feasibility Study for Small Holder Oil Palm Development- Eastern Province, Sierra Leone,

National Recovery Strategy Sierra Leone 2002-2003.

Ndomahina, E. T (2013), West Africa Agriculture Limited Project in Makpele Chiefdom in Pujehun District. Environmental and Social Health Impact Assessment (ESIA) Study

Okoni-Williams, A.D., Thompson, H.S., Koroma, A.P. and Wood P. 2004. Important Bird Areas in Sierra Leone: Priorities for biodiversity Conservation. Conservation Society of Sierra Leone and Forestry Division, GOSL.

Panagos, P., Jones A., Bosco C., Senthil Kumar P.S. (2011). European digital archive on soil maps (EuDASM): Preserving important soil data for public free access. International Journal of Digital Earth, 4 (5), pp. 434-443.

Payne A.I. (1986). The Ecology of Tropical Lakes and Rivers. John Wiley. Chichester 286pp.

Payne A.I, Wakeford R. and E.T. Ndomahina (2006). Bumbuna Hydroelectric Project Baseline Biodiversity Surveys. Final Draft Baseline Fish Survey. Nippon Koel.U.K.

Pomeroy, D (2002). Counting birds. A guide to assessing number, biomass and diversity of Afrotropical birds. AWF Technical handbook series. Nairobi, Kenya.

Rödel, M.-O. (2000). Herpetofauna of West Africa, Vol. I: Amphibians of the West African savanna. – Edition Chimaira, Frankfurt/M., 335 pp.

Schiøtz, A. (1999). The Treefrogs of Africa. Chimaira, Frankfurt.

Stattersfield, A.L., Crosby, M.J. Long, J.A. & Wege, D.C. (1998). Endemic Bird Areas of the World: Priorities for Biodiversity Conservation. BirdLife International Publication No. 7. 1998.

The World Bank. Environmental Assessment Sourcebooks Vol. 1-111 1991.

Trape, J-F. &Mane, Y (2006): Guide des serpents d'Afrique occidentale, savane et desert UNDP/FAO, 1980. *Land Resources Survey Sierra Leone*. Technical reports 5, 2<sup>nd</sup> March 2000. *The Environmental Protection Act, 2000 Sierra Leone Gazette* Vol. CXXXI, No. 14

Værsa Partners (2014) Feasibility Study - Selection of 17, 612 Ha for Organic Oil Plantation in Makpele from potential 41,218 Ha; November 2014

Wakeford R. and Payne A.I (2007). Field guide to identification of fresh water fish species in the Rokel River.

#### 7.1.1.2 REFERENCES FOR HCV ASSESSMENT

Anadu P. 2008. A preliminary survey of small terrestrial mammals in the Gola Forest, Sierra Leone.

Brown O. and Crawford A. 2012. Conservation and peacebuilding in Sierra Leone. International Institute for Sustainable Development.

Brown, E., N. Dudley, A. Lindhe, D.R. Muhtaman, C. Stewart, and T. Synnott (eds.). 2013 (October). Common guidance for the identification of High Conservation Values. HCV Resource Network.

Bulte E., Kontoleon A., List J., Mokuwa, Richards P., Turley T. and Voors M. 2013. REDD + socio-economic descriptive analysis Sierra Leone. Cambridge-Wageningen social science group. CBD – Strategic Action Plan: Sierra Leone. 2003. NBSAP.

Haines-Young R. 2011. European Environmental Agency: Paper prepared for discussion at the exert meeting on ecosystem accounts organised by the UNSD, the EEA and the World Bank, London, December 2011. Contract No: No. EEA/BSS/07/007, November 2011

Hawthorne W.D. 2011. Botanical training and investigation of a botanical survey in Gola for Gola Forest Project/RSPB.

Hawthorne, W.D. 2012. A Manual for Rapid Botanic Survey (RBS) and measurement of vegetation bioquality. Published on WWW. March 2012. Dept. plant Sciences, University of Oxford, U.K.

HCV Resource Network 2015. Accessed at: https://www.hcvnetwork.org/about-hcvf on 2015-12-07 at 3:25pm SATZ.

Integems 2016. Environmental Social Impact Assessment for the Natural Habitats (SL) Ltd Oil Palm Concession. Makpele Chiefdom, Sierra Leone.

IUCN 2015v3. 2015 IUCN Red List of Threatened Species (website: <www.iucnredlist.org>) Jennings S. 2004. HCVF for conservation practitioners. Proforest: 20pp.

Klop, E., Lindsell, J., Siaka, A. 2008. Biodiversity of Gola Forest, Sierra Leone. Gola Forest Program (Pdf).

Kouame, O.M.L., N. Jengre, M. Kobele, D. Knox, D.B. Ahon, J. Gbondo, J. Gamys, W. Egnankou, D.

Siaffa, A. OkoniWilliams and M. Saliou (2012). Key Biodiversity Areas identification in the Upper Guinea forest biodiversity hotspot. Journal of Threatened Taxa 4(8): 2745–2752. Lepzig 1996. Siera Leone: Country report to the FAO international technical conference on plant

genetic resource. Department of Agriculture and Forestry. Freetown, June 1995.

### 7.1.1.3 REFERENCES USED IN HCS ASSESSMENT

Anadu P. 2008. A preliminary survey of small terrestrial mammals in the Gola Forest, Sierra Leone.

Brown O. and Crawford A. 2012. Conservation and peacebuilding in Sierra Leone. International Institute for Sustainable Development.

Brown, E., N. Dudley, A. Lindhe, D.R. Muhtaman, C. Stewart, and T. Synnott (eds.). 2013 (October). Common guidance for the identification of High Conservation Values. HCV Resource Network.

Brown, S. 1997. Estimating Biomass and Biomass Change of Tropical Forests: a Primer. (FAO Forestry Paper - 134).

Bulte E., Kontoleon A., List J., Mokuwa, Richards P., Turley T. and Voors M. 2013. REDD + socioeconomic descriptive analysis Sierra Leone. Cambridge-Wageningen social science group. CBD – Strategic Action Plan: Sierra Leone. 2003. NBSAP.

Chave et al. 2005. Tree allometry and improved estimation of carbon stocks and balance in tropical forests. Oecologia (2005) 145: 87–99.

FAO. 1981. Tropical forest resources assessment project. Forest Resources of Tropical Africa.
Part II: Country Briefs – Sierra Leone. Greenpeace. 2013. Identifying High Carbon Stock (HCS)
Forest for Protection – Towards defining natural forests and degraded lands (formerly forest) in the Tropics.

Hawthorne W.D. 2011. Botanical training and investigation of a botanical survey in Gola for Gola Forest Project/RSPB.

Hawthorne, W.D. 2012. A Manual for Rapid Botanic Survey (RBS) and measurement of vegetation bioquality. Published on WWW. March 2012. Dept. plant Sciences, University of

Oxford, U.K. HCV Resource Network 2015. Accessed at: https://www.hcvnetwork.org/abouthcvf on 2015-12-07 at 3:25pm SATZ. HCS Approach Steering Group. 2015.

The High Carbon Stock (HCS) Approach Toolkit. Version 1.

IUCN 2015v3. 2015 IUCN Red List of Threatened Species (website: www.iucnredlist.org)

Jennings S. 2004. HCVF for conservation practitioners. Proforest: 20pp. Klop, E., Lindsell, J.,

Siaka, A. 2008. Biodiversity of Gola Forest, Sierra Leone. Gola Forest Program (Pdf).

Kouame, O.M.L., N. Jengre, M. Kobele, D. Knox, D.B. Ahon, J. Gbondo, J. Gamys, W.

Egnankou, D. Siaffa, A. OkoniWilliams and M. Saliou (2012). Key Biodiversity Areas

identification in the Upper Guinea forest biodiversity hotspot. Journal of Threatened Taxa 4(8): 2745–2752.

Lepzig 1996. Siera Leone: Country report to the FAO international technical conference on plant genetic resource. Department of Agriculture and Forestry. Freetown, June 1995.

Lindsell, J and Klop, K. 2012. Spatial and temporal variation of carbon stocks in a lowland tropical forest in West Africa. Journal of Forest Ecology and Management 289 10–17 (Pdf). Macfoy C. 2013. Medicinal plants and traditional medicine in Sierra Leone. iUniverse: 170 pp. Myers N. 2000. Biodiversity hotspots for conservation priorities. Nature 403, 853-858.

Proforest, 2017. The High Carbon Stock Approach: an update.

RSPB, 2015 (on behalf of the Gola Rainforest Conservation LG). The Gola REDD project. Project description following the climate, community and biodiversity alliance standards (second edition) Draft V1 December 2013.

RSPB, 2015 (on behalf of the Gola Rainforest Conservation LG). The Gola REDD project monitoring and implementation report: 1. V1 08 July 2015.

Saville P.S. and Fox J.E.D. 1967. Trees of Sierra Leone. Free town Forestry Division.

White, J A. 1972. Forest Inventory of the Gola Forest Reserves. Report to the Government of Sierra Leone, FAO, Rome.

ZSL, 2011. A Practical Handbook for Conserving High Conservation Value (HCV) Species and Habitats Within Oil Palm Landscapes in West and Central Africa.

# Annex 1 Stakeholder Engagement

Name	Address/Organisation	Designation	
Sadiq Sillah Pujehun District Council		Chairman	
Annika Ciliers	Gola Rainforest National Park	Conservation Scientist	
Mohamed Maluway	Kengo Section and Makpele Chiefdom	Section Chief and Chiefdom Speaker	
Limamu Koroma	Selimeh Section	Section Chief	
Saffa Kanneh	Zimmi Town	Town Chief	
Foday Ansumana	Seitua Section	Section Chief	
Ernest Rogers	Ward 321	Councillor	
Saffa Monya Tamu	Makpele Chiefdom	Paramount Chief	
Sidi Tunis	Constituency 91	Member of Parliament	
Jitta Kanneh	Makpele Chiefdom	Chiefdom Mammy Queen	
Momoh J. Kawa	Council	PRO	
Mohamed Jalloh	Zimmi	Community member	
Jenkins Seitua	NH	Staff	
Emmurana Kamara	Zimmi	Community Member	
Juanan Marrah	Zimmi	Member/Carpenter	
Ahmed Kanneh	Zimmi	Okada/Bike Rider	
Alhaji Feika	Zimmi	Farmer	
Laminu Kawa	G.C.D.C	Chairman	
Hassan Njallay	Zimmi Traders Union	Chairman	
Foday Sannoh	Makpele Chiefdom	Chiefdom Imam	
Mohamed J. Kawa	Zimmi	Section Chief	
Momoh M. Kamara	Miners Group, Makpele Chiefdom	Chairman	
Brima Kamara	Gola Rainforest/Zimmi	P.C Representative	

Sat Vayah Kannah	Zimmi Police Station	Sgt/Officer
Sgt Yayah Konnneh		-
Sylvester Massaquoi	Zimmi Town	Sanitary Inspector
Samuel Frazer	Pujehun Town	Concern Citizen
Saidu Swarray	NH/Zimmi	Staff
Denis Maekelbergh	NH/Zimmi	Sustainability Manager
Bockarie Samba	Zimmi	Court Clerk
Mohamed Mansaray	NH	NN Ass. Plantation Manager
Alhassan Kanneh	Zimmi Town	Farmer/ Community Member
Kabba zoker	Kengo Section	Youths Leader
Chevai Jalloh	SSD/Zmiim	Member
Musa S. Seitua	Tuasu	Community Member
Chief Sam Sesay	Tuasu	Town Chief
Chief Brima Konneh	Tuasu	Town Chief
Chief Mambu Massaquoi	Kengo	Town Chief
Dominic S. Konneh	Zimmi	Secretary, Land Owners Committee
Max A.L. Konneh	Zimmi	Secretary to the SSD, Sensitization and Demarcation Committee
James M. Konneh	Makpele Chiefdom	Chairman, Community Development
Jebbeh Kposowa	Zimmi	Deputy Chiefdom Mammy Queen
Hassan Njallay	Gbeyamagubla	Town Chief
Adama Konneh	Zimmi	Chair Lady, SLTU
Edwin S. Feika	Manjama	Community Member

Sao Seitua	Gbahama	Community Member/Farmer
Osman Koroma	Gbahama	Community Member/Farmer
Ibrahim Kallon	Madina	Community Member/Farmer
Kabbah Zoker	Gofor	Community Member/Farmer
Momodu Nyallay	Zimmi	Community Member/Miner
Masssah Muana	Zimmi	Community Member/Petty Trader
Jenneh Barrie	Zimmi	Community Member Seamstress
Keima Sheriff	Zimmi	Community Member/Petty Trader
George Kpaka	Gbahama	Community Member/Farmer
Mohamed Shaw	Zimmi	Community Member/Petty Trader
Jeffa Kuyateh	Zimmi	Community Member/Miner
Michael Johnny	Zimmi	Custom Representative
S. R. Gbenda	Zimmi	O.C. Immigration
Anointing Ganawa	Zimmi	Community member/Pastor
Vandy M. Kamara	Zimmi	Councillor Ward 322
Gabriel Jusu	Zimmi	Community Bank Manager
Mohamed Massaquoi	Gofor	Former Court Chairman
Moiwa Marrah	Kengo Section	Youths Leader
Abdulai Kuyateh	Samagbeh	Community Member/Farmer
Mustapha Borsua	Selimeh	Teacher
Mustapha Seitua	Gbahama	Community Member/Farmer
Abdulai Conteh	Gofor	Community Member/Miner
Hawa Koroma	Selimeh	Community Member

Mariama Mansaray	Selimeh	Community Member
Aminata Koroma	Samagbeh	Youth Chair Lady
Alusine Mansaray	Makpele Chiefdom	Quarter Chief
Hawa Sesay	Gbangu	Youth Chair Lady
Mustapha Fallon	Samagbeh	Youth Chairman
Mohamed Sillah	Selimeh	Community Member/Petty Trader
Vandy Swarray	Zimmi	Community Member/Miner
Junior Kuyateh	Makpele Chiefdom	Youths Leader
Sgt Musa Momoh	Zimmi Police Station	Sgt
Munda Konneh	Selimeh	Youth Representative
Cpt Kabineh Sillah	Zimmi	Zimmi FPB
Augustine Conteh	Zimmi	Zimmi Police Station
Jusu Seitua	Zimmi	Community Member
Vandi Seitua	Kengo	Community Member/Farmer
Gbessay Massaquoi	Gibima	Town Chief
Musa Kanneh	Gombu	Youth Leader
Ansu Jalloh	Zimmi	Community Member
Jayah Mansaray	Kengo	Community Member/Farmer
Laminu Sheriff	Gibima	Youth Leader
Mariama Koroma	Segbehun	Women's Chair Lady
Lahai Maluway	Selimeh	Imam
Mustapha Sannoh	Seitua Section	Youth Leader
Mulana Konneh	Seitua Section	Quarter Chief
Lahai Kanneh	Samagbeh	Community Member

Olmeh Dagorseh	Samagbeh	Youth Leader
Sallu B. Kanneh	Gba CHC	Health Worker
Ibrahim Kamara	Zimmi	Community Member
Lanson F. Fofanah	Zimmi	Community Member
Mohamed Koroma	Zimmi	Community Member