



### RSPO NOTIFICATION OF PROPOSED NEW PLANTING

This notification shall be on the RSPO website for 30 days as required by the RSPO procedures for new plantings (http://www.rspo.org/?q=page/535). It has also been posted on local on-site notice boards.

### Date of notification:

Tick whichever is appropriate

This is a completely new development and stakeholders may submit comments.	
 This is part of an ongoing planting and is meant for notification only.	

COMPANY : PT. ANDES SAWIT MAS

SUBSIDIARY (If any) : Alpha Capital Limited RSPO Membership Number : 1-0199-16-000-00 (22<sup>nd</sup> January 2016)

RSPO Membership Number Location of proposed new planting

• Company Name : PT. Andes Sawit Mas.

• Location : Periangan Village, Deranuk Village, Perigi Village,

Teluk Runjai Village, Tangerang Village, Riam Batu

Gading Village, Runjai Jaya Village, in

Marau Sub District & Jelai Hulu Sub District. Ketapang District - West Kalimantan, INDONESIA.

• Geographical location : North: 110048'37" E; 01058'37" S

West: 110042'37" E; 0202'35" S East: 110050'28" E; 0204'23" S South: 110048'44" E; 0205'55" S

Surrounding Entities : North: Oil Palm Plantation PT. Fangiono Agro

**Plantations** 

East: Oil Palm Plantation PT. Fangiono Agro

**Plantations** 

South: Oil Palm Plantation PT. Bangun Nusa Mandiri West: Oil Palm Plantation PT. Agri Plus and PT.

Budidaya Agro Lestari

• New Planting Area : 5,483.72 Ha



#### 1. SUMMARY ASSESSMENTS:

### 1.1. Executive Summary:

PT.Andes Sawit Mas is registered under Alpha Capital Limited (ACL) RSPO Membership. And ACL is Cargill affiliated company after acquisition process completed in December 31, 2014. Cargill is fully aware that bringing operations of acquisition companies to be in-line with Cargill's commitment to best practice will require time, resources and expertise to achieve this fully, and won't be a simple exercise. All new planting activities done before acquisition without prior NPP documents have been stopped in December 2014 right after acquisition process completed.

Since early 2015 Cargill has chosen Daemeter Consulting, as 3rd party partner to provide technical and advisory support under a partnership agreement covering four major activity streams. This agreement covers all five of ACL plantations. High Carbon Stock (HCS) verification, Social Impacts Assessments (SIA) and High Conservation Value (HCV) assessments form a core part of the work, helping Cargill to set a baseline for future monitoring, identify actions to align current practices with established BMPs, and inform priorities for community development programming. These assessments are now fully completed.

In December 2015, after completing necessary documents, ACL submitted RSPO Membership application to RSPO Boards. RSPO approved this application in January 22, 2016. As part of RSPO requirements, as a member, ACL require to submit the Liability Disclosure for land clearing done after 2005 without prior HCV assessment. All necessary action and document for full compliance to RSPO compensation plan is under way and we are working and collaborating with several 3<sup>rd</sup> party in order to achieve full RSPO certification target for the whole ACL plantations.

This report represents the executive summary of the final results of the High Conservation Values (HCV) carried out by Daemeter Consulting in January – November 2015 and Social Impact Assessment (SIA) in April – December 2015 for PT. Andes Sawit Mas (ASM). PT. ASM is ready to continue the development of ongoing planting plans for palm oil production of 5.483,72 Ha now. These plans are to expand an additional area of 1.829,17 Ha of Sungai Tempayak Estate (STKE) and developed an additional area of 3,654.55 Ha Danau Ratu Estate (DRUE) in PT. ASM. Location Permit (Izin Lokasi) for PT. ASM was approved by Ketapang regency on 11 November 2008, No. 119 year 2008 and Extension on location permit for palm oil plantation and palm oil mill development on 30 December 2009, No. 531 year 2009. The plantation permit was issued by Ketapang regency on 27 May 2010, Cultivation Business Permit (IUP) No. No. 307 year 2010 for 12.515 Ha. Additional ongoing planting area of 5.483,72 Ha is within permitted area for PT. ASM (± 16.100 Ha). It is appertained to land managed under Sungai Tempayak Estate and Danau Ratu Estate of PT. ASM.

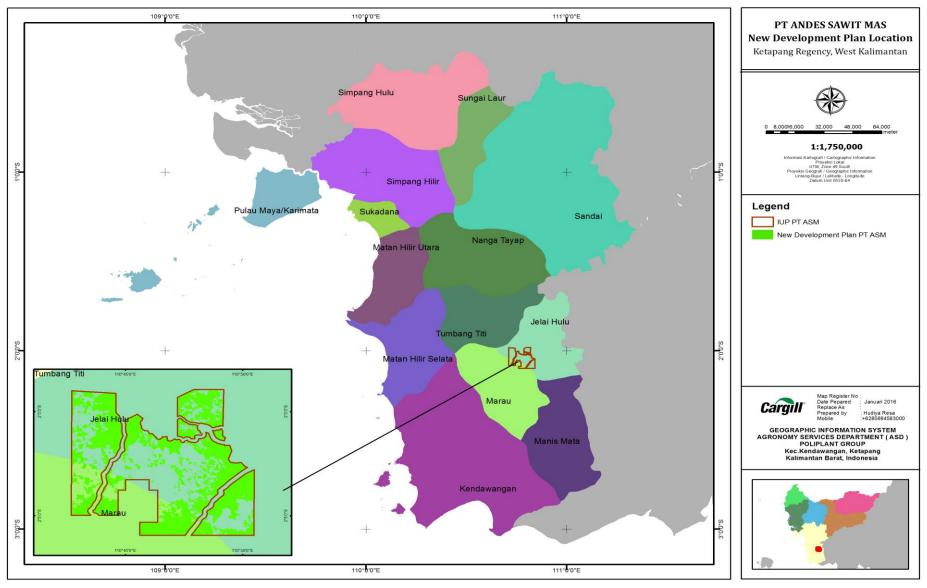
PT. ASM Land title (HGU) was in progress based on letter to Kepala Badan Pertanahan Nasional Provinsi Kalimantan Barat No.011/ASM-BPN/XII/2015 dated 02/12/2015. The letter related to application for supervision/survey on boundary poles in PT.ASM. The letter received by the BPN Office on 03/12/2015. The proposed land bank to be certified is for company-owned Plantation 4,213.28 Ha; Mill and housing infrastructure 64.72 Ha; Koperasi Bagan Lempahung 829.01 Ha; and Koperasi Danau Ratu 523.94 Ha. Additionally, in the Statement Letter for issued by BPKH region III, West Kalimantan Province No.S.355/VII/BPKH-III/2009 dated 14 August 2009, it is stated that as shown by digital assessment on forest and waters map No. 259/Kpts-II/2000, the area of PT. ASM is located in Other Purposes Land (Area Penggunaan Lain, APL). When overlaid with the most recent forest and waters map of West Kalimantan Province Decree No. 733/Menhut-II/2014, PT.ASM area is located in Other Purposes Land (APL).PT. ASM map when overlay against "Peta Indikatif Penundaan Izin Baru untuk Hutan Primer dan Gambut" based on SK Menhut No.5285/Men-LHK-PKTL/IPSDH/2015 (Revisi IX) dated 20/11/2015, the concession is located under Other Purposes Land (APL).PT. ASM Environmental Impact Assessment (EIA) AMDAL's was approved on 2009 by Governor of West Kalimantan, West Kalimantan Governor No 547. AMDAL was prepared by an accredited AMDAL consultant and included consideration of both negative as well as positive social and environmental impacts. The scope of AMDAL included assessment of impacts associated with land development, infrastructure, road access, mill operations and transportation. AMDAL also included assessment of the suitability of soils, topography and drainage and analysis of the land cover vegetation. AMDAL assessed the impacts on natural ecosystems and water resources. Social Impact Assessment (SIA) carried out by Daemeter Consulting in 2015 was oriented to reach reliable social impact which potentially arises due to



development of PT. ASM project. The villages of PT. ASM was dominated by local population, there is Ethnic of Dayak Jelai and Ethnic of Dayak Kendawangan, West Kalimantan. HCV Assessment conducted by Daemeter Consulting in 2015 have identified HCV areas in different categories. The assessment was carried out covering new planting areas at PT. ASM. The assessment identified 5 types of HCV. These HCVs are HCV 1, HCV 3, HCV 4, HCV 5 and HCV 6. The assessment also provides recommendation for the company in managing the HCV area. HCV areas are outside of those intended for planting plant of PT. ASM.

The result of HCV assessment that carried out by Daemeter Consulting in 2015 shows that there is no primary forest in new planting areas of inti. New planting areas are within classification of other landuse. Based on LUCA in PT. ASM, result also shows that there is no primary forest in the new planting areas. The satellite imagery on March 2016 showed that new development area in a largely deforested landscape which consist of open land (11,25%),mixed agroforestry and scrub (71,67%) and secondary forest (11,25%). In the areas intended for new planting, no peat soils were identified. This assessment was carried out from map of soil of the region and during HCV assessment by Daemeter Consulting in 2015.HCV Assessment that conducted by Daemeter Consulting in 2015 have identified HCV areas in different categories. The assessment was carried out covering new planting areas at CKM concessions area. The assessment identified 5 types of HCV. These HCVs are HCV 1, HCV 3, HCV 4, HCV 5 and HCV 6. The assessment also provides recommendation for the company in managing the HCV area. HCV areas are outside of those intended for planting plant of ASM concessions area.





**Figure 1**. New development map of PT. ASM in Ketapang Regency, West Kalimantan.



### 1.2. Scope of the SEIA and SIA Assessments:

### Organizational information and contact persons;

Table 1. Organizational information and contact persons

Company Name	PT. Andes Sawit Mas (PT.ASM)	
Subsidiary	Alpha Capital Limited	
	(RSPO Membership Number : 1-0199-16-000-00)	
Company address	Periangan Village, Deranuk Village, Perigi Village, Teluk	
	Runjai Village, Tangerang Village, Riam Batu Gading	
	Village, Runjai Jaya Village	
	Marau Sub District, Jelai Hulu Sub District	
	Ketapang District	
	West Kalimantan, Indonesia	
<b>Geographical Location</b>	North: 110 <sup>0</sup> 48'37" E; 01 <sup>0</sup> 58'37" S	
	West: 110 <sup>0</sup> 42'37" E; 02 <sup>0</sup> 2'35" S	
	East: 110 <sup>0</sup> 50'28" E; 02 <sup>0</sup> 4'23" S	
	South: 110 <sup>0</sup> 48'44" E; 02 <sup>0</sup> 5'55" S	
Capital Status	Foreign Investment (PMA)	
Type of business	Palm oil plantation and milling	
Status of land ownership	☐ PT. ASM own land (Inti)	
	☐ Ketapang Regent Decree No. 531 (± 12.515 Ha)	
Contact Person	☐ President Director – Anthony Yeow	
	☐ Email Address: Anthony_Yeow@cargill.com	
	☐ Group Sustainability Manager – Yunita Widiastuti	
	☐ Email Address: Yunita_Widiastuti@cargill.com	
Total area of new planting	5,483.72 Ha	

### Personnel involved in planning and implementation;

Planning and implementation plans for new planting involves estate department, agronomy service department, GIS and sustainability department. The overall personnel are shown below.

**Table 2.** Personnel involved in planning and implementation

Name	Position	Roles & Responsibility
Anthony Yeow	President Director	Act as General Manager
Yunita Widiastuti	Group Sustainability	RSPO NPP Process
	Manager	
Taufik Nasution	Chief Estate Manager	Evaluate & Monitor Project, Report to President
		Director
Ahmad MS	Senior Estate Manager PT.	Manage New Development Project for All Estates,
	ASM	Report To CEM
Yogi Wicaksono	Sustainability Manager	HCV Management & Monitoring, HCS Assesment,
		Report To Group Sustainability Manager
Andreas Sinukaban	Estate Manager DRUE	Identification of Land Owner, Negosiation, Land
		Compensation, Land Clearing, Palm Oil Planting at
		DRUE, Report To SEM
Purnomo	Estate Manager STKE	Identification of Land Owner, Negosiation, Land
		Compensation, Land Clearing, Palm Oil Planting at
		STKE, Report To SEM
Herwandi Agustian	Agronomy Service	Quality Control, Report To CEM
	Department Manager	
Marulak	GIS Coordinator	HCS & HCV Mapping, Mapping of Land Compensation,
Simanjuntak		Report To CEM



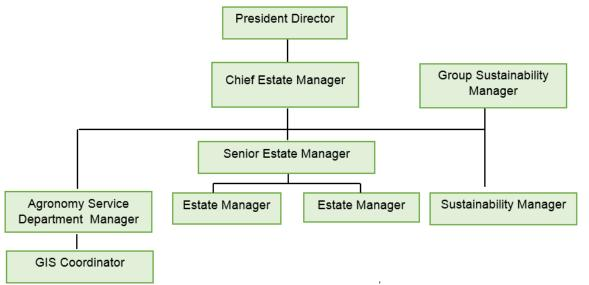


Figure 2. Organization Flowchart

# <u>List of Legal documents, regulatory permits and property deeds related to the areas assessed;</u>

### A. List of Reports

- Environmental Impact Assessment (AMDAL document) of PT. ASM on 2009 (West Kalimantan Governor on 2009
- Report of Identification and Analysis of High Conservation Value of PT. ASM by Daemeter Consulting on January – November 2015
- Social Impact Assessment (SIA) by Daemeter Consulting on April December 2015

### B. List of Legal Document PT. ASM

Table 3. List of Legal Document PT. ASM

<b>Legal Documents</b>	Issued by	Number and date
	Ministry of Finance	
Taxpayer Notification Number	Directorate	02-546-133-6-703-001
	General of Taxation,	
(NPWP)	Republic	
	Indonesia	
Location Permit		Ketapang Regent Decree No. 119
	Ketapang Regent	(19.900 ha)
		26 March 2007
Location Permit (Revision of		Ketapang Regent Decree No. 419
Ketapang	Ketapang Regent	(16.100 ha)
Regent Decree No. 119 Year		
2007)		11 November 2008
		Ketapang Regent Decree No. 531
Extension on location permit	Ketapang Regent	(16.100 ha)
		30 December 2009
Cultivation Business Permit	Ketapang Regent	Ketapang Regent Decree (12.515 ha)
(Izin Usaha Perkebunan)		May 2010
	Notaris Misahardi	
Company Deed	Wilamarta	No. 113, year 2006



### **NEW DEVELOPMENT PLAN PT ASM**



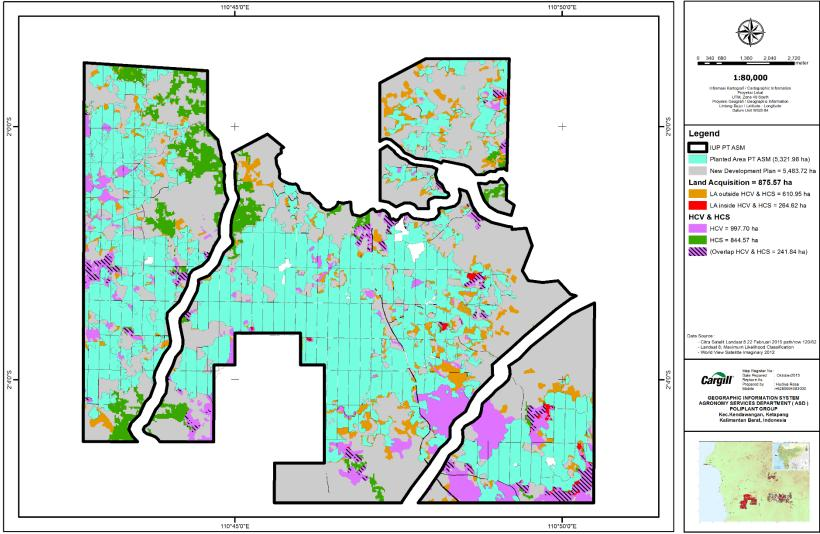


Figure 3. Location Map of PT.ASM Concession Area New Development of 5,483.72 ha; Planted area; HCV and HCS



The detail area and time plan for this ongoing planting are summarized in table below.

**Table 4.** Data of Planted Hectarage and New Planting Time Table

No.	Remarks	Amount (Ha)
Α.	IUP	12.515
В.	Planted Area	5.321,98
	- Planting Year 2014	852,61
	- Planting Year 2013	531,37
	- Planting Year 2012	140,7
	- Planting Year 2011	669,53
	- Planting Year 2010	1.791,29
	- Planting Year 2009	35,90
C.	Company own (Inti)	4.021,4
	Smallholders (Kemitraan)	1.300,58
D.	Unplanted Area	7.084,15
E.	Potential Development area	5.483,72
	- 2016/2017	1500
	- 2017/2018	1500
	- 2018/2019	1500
	- 2019/2020	983,72
F.	HCV (Total Without Overlap)	1246
	HCV area inside of Unplanted area	997,70
	HCS	844,57
	Overlap HCS & HCV	241,84



### OVERLAY MAP OF PT ASM WITH PETA KAWASAN HUTAN DAN PERAIRAN

KETAPANG DISTRICT WEST KALIMANTAN

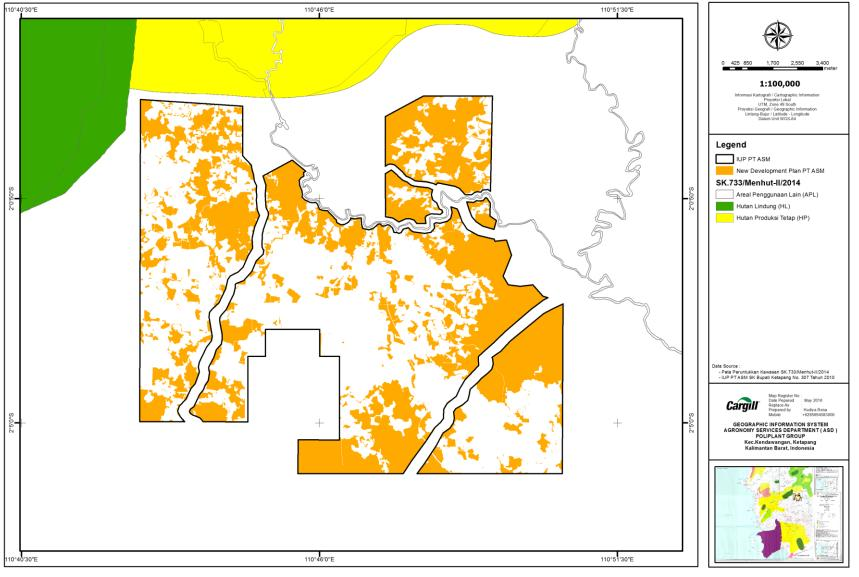


Figure 4. Overlay Map of PT.ASM with Forest Area and Water Map based on SK.733/Menhut-II/2014.



## PETA JENIS TANAH PT ASM

KETAPANG DISTRICT WEST KALIMANTAN

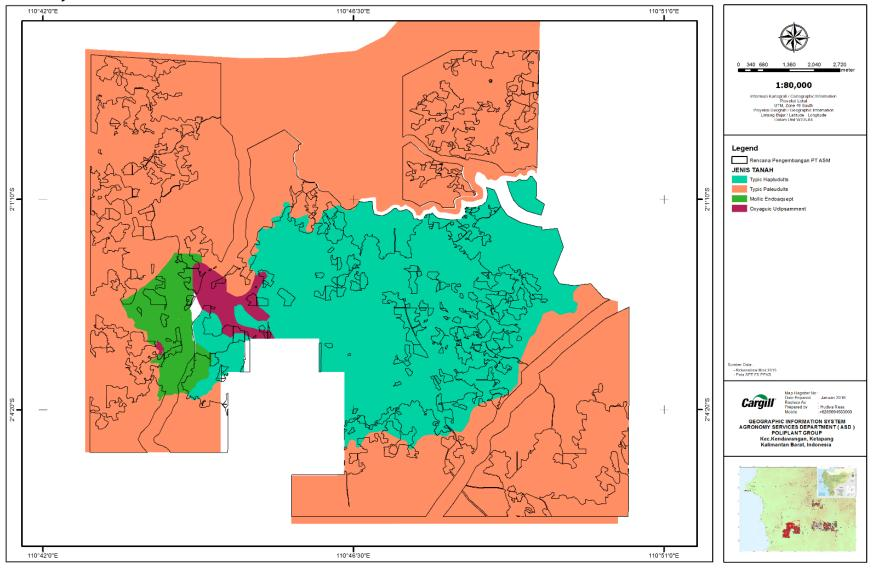


Figure 5. Map of soil type of PT.ASM concession area new development



### 1.3. Assessment process and procedures:

- > Assessors and their credentials;
- > HCV & Social Impact Assessment Assessor

The HCV and SIA Assessment of PT. ASM was prepared by assessor from Daemeter Consulting. The HCV and SIA Assessment team consisted of 17 people consists on field team (12 persons) and additional support and senior advisor team (5 persons) for reporting oversight. A short CV or biography for each person is provided on below table. The Daemeter Consulting addressed at Jl. Tangkuban Perahu 1, Bogor, and West Java Province Indonesia 16128 (Phone: 62-251-8315625).

Table 5. HCV assessor credentials

Team Composition			
Name	Role	Expertise	
Felicia Lasmana	Lead Assessor ALS License: Provisional (ALS14007FL) Biodiversity	Biodiversity (Mammals), Landscape Ecology, Conservation.	
Robert Zuehlke	Daemeter Consulting	Lead Reporter, Biodiversity	
Muhammad Iqbal	Bird Expert	Avifauna	
Hanjoyo	Vegetation Expert	Botany, Landscape Ecology, Environmental services	
Syapuri	Botanist Assistant	Botany	
Iwan Rosyid	HCV 5 & 6 (Social & Culture) Team Leader	Community Engagement, Socio- economic and cultural	
Daryatun Ridwan	Community Engagement Expert	Community Engagement Socio- economic and cultural, Participatory mapping	
Sahat Aritonang	Socio-economic and cultural survey team member	Socio-economic & cultural, Forestry	
Naka Yuliansyah	Socio-economic and cultural survey team member (Junior)	Socio-economic and cultural	
Andre Febriant	Socio-economic and cultural survey team member (Junior)	Socio-economic and Cultural	
Indrawan Suryadi	GIS Landscape Ecology Expert	GIS & Remote Sensing; Landscape Ecology	
Aji Sartono	GIS & Remote Sensing Specialist	GIS & Remote Sensing	
ADDITIONAL SUPPOR	RT AND SENIOR ADVISO	OR TEAM	
Name	Role	Expertise	



Gary Paoli	Project Manager, Coordinator of Biodiversity Team & Reporting	Project Management, Landscape Ecology, Biodiversity (Botany)
Aisyah Sileuw	Coordinator of Socio- cultural Team & Reporting Oversight	Project Management, Socio-economic and cultural, Participatory mapping
Godwin Limberg	Field Coordinator of Socio-cultural Assessment Team & Reporting Oversight	Project Management, Socio-economic and cultural, Participatory mapping
Kimberly Carlson	Remote sensing expert	GIS & Remote Sensing
Elizabeth Yaap	Reporting Oversight	Biodiversity (Mammals), Landscape Ecology, Conservation

> <u>Assessment methods</u> (Data sources, data collection, dates, programme, places visited)

### • HCV Assessment Method

The periode of HCV assessment has taken time for 11 months, starting on January until November 2015. The HCV assessment was conducted by Daemeter Consulting using HCV Toolkit year 2008, HCVRN 2013, Common Guidance for the identification of High Conservation Values and HCVRN 2014, Common Guidance for the management and monitoring of High Conservation Values. Data sources used in the identification and analysis HCV process including

**Table 6.** Type and Source of Secondary Data Collection

Data Type	Data Source	Year
Land Cover	Landsat 2015 ETM Satelite images (1 : 50.000)	2015
Topography	DEM-SRTM 30 m USGS NASA	2014
Ecosystem Mapping	RePPProT	1989
Species	Vegetation – Kessler and Sidiyasa 1994	1994
	Mammals – IUCN Red List	
	Birds – Mackinnon et al.	2015
		1998
Social Cultural	AMDAL PT. ASM & Social Impact Assessment PT. ASM	2009 & 2015



Identification of HCVs was conducted based on the analysis and mapping of the area, with the following process:

### a. Secondary Data Collection

Secondary data was collected and analyzed during the planning phase of the assessment and included the following :

 Table 7. Secondary Data Collection

Land Cover	For the assessment of HCVs 1-4, historical and present forest cover was assessed from satellite imagery. Landsat 2015 ETM satellite images were analyzed and confirmed using images from previous years. The latest available satellite image was classified into land cover types through on-screen digitization (the definition of land cover types is provided in Table 8). This land cover mapping gave clear indications of the areas that needed to be surveyed during full assessment. Digitization was carried out at a scale of 1:50,000 or better (Figure 9).
Topographical data	The Digital Elevation Model (DEM) produced by the Shuttle Radar Topography Mission (SRTM) was used for defining general topography and slopes throughout the estate. HCV 4.2 utilizes this secondary data set to define major components or erosion potential. This data has been gap-filled by USGS - NASA and has a horizontal resolution of 30m/1 arc-seconds.
Ecosystem Mapping	For the identification of HCV 3 (Rare or Endangered Ecosystems), we use the revised, geo-corrected version of the RePPProT (details shown on the previous Landscape Context section Chapter 2.2). Ecosystem mapping uses proxies for RePPProT classification in West Kalimantan and their status under HCV 3 through precautionary approach. The data used for this assessment were made available as a Digital Appendix in the revised HCV Toolkit for Indonesia (HCVRN, 2008).
Species Data	For assessment of HCVs 1 and 2, secondary data on species potentially present in the assessment area were extracted from field guides (e.g. Kessler & Sidiyasa, 1994, IUCN, 2015, Mackinnon, et al., 1998 with full list on REFERENCES). These tables were cross-referenced and augmented by experts that joined the field survey and by consulting community groups with knowledge of the area and species likely present.
Social Cultural Data	Secondary data for assessment of HCV 5 and 6 were available from the AMDAL and SIA (Social Impact Assessment) report by Daemeter Consulting which is produced together in parallel with HCV assessment.

### a. Primary Data Collection

 Table 8. Primary Data Collection

Field verification of topographical conditions and land cover maps	To assess the accuracy of topographical conditions described in secondary DEM data, land cover and ecosystem mapping, field observations were made throughout the Companies' plantations.	
Plant surveys	Semi-structured plant observations were made of trees, secondary regrowth and remnant forest identified from desktop study of satellite images. Higher priority was given to survey for species of concern under HCV 1.2 and HCV 1.3. Identification of species required field team experience, consultation with experts and reference to Daemeter's in house herbarium.	
Birds	Bird surveys aimed to identify features of the bird community relevant to HCVs 1.3 and 2.3 (HCV 1.2 was deemed very unlikely present for birds given geographic location and land cover). Survey methods included line transects, opportunistic observations during the survey, and interviews with local hunters.	
Mammals	The survey of mammals and other vertebrates of concern under HCV 1 was conducted using rapid assessment techniques, combining (i) un/structured interviews with hunters, (ii) assessment of habitat quality (in combination with the botany team), and (iii) direct (visual) and	



	indirect (prints, calls, scat) sightings whilst undertaking habitat assessments. Community interviews and habitat assessments were conducted at the village level (5 villages and 9 sub-villages). Field data collection and interview were conducted in the same time. Most of the targeted dusun and desa for interview only available in the late afternoon or evening, making interview process has time limitation	
Social and Cultural Surveys to Assess HCV 5 and 6.	Using the HCV Toolkit as a reference, questions were prepared for meetings at the village level to evaluate the dependency of community members on natural ecosystems to fulfill basic needs (HCV 5) and identify presence of any important cultural sites (HCV 6). A combination of Focus Group Discussions (FGD) and individual-based interviews was used to collect data on social and cultural aspects.	

PT. ASM also conducted Land Use Change Analysis (LUCA) to ensure that there is no deforestation due to land development. PT. ASM conducted assessment in September 2015 through combination of analysis of satellite imagery from Landsat and carried out field sampling check. Stages and process LUCA are as follows:

- Maps and satellite imagery
- Analysis of vegetation stratification using ArcGIS
- NDVI (Normalized Difference Vegetation Index)
- Field verification

#### SIA Assessment Method

Social impact assessment activities was carried out by applying several methods that combine primary data and secondary information, direct observation, analysis and expert consultation maps, both qualitative and quantitative information. Identification of potential impacts is done in the early to determine the possible impact and be a reference in determining the methods of data collection and compiling key questions to guide the discussion.

#### a. Desktop Study (Secondary Data Analysis)

Desktop studies carried out by analyzing the available secondary information, such as activity reports, research reports, operational maps, AMDAL document and other documents. Desktop activity studies are useful for determining the coverage area of assessment that is based on administrative boundaries, the location permit and ecological limits. In addition the analysis of the desktop study can assist in the identification of the affected parties, the number of villages and settlements, the identification of activities that have an impact, impact predictions and determination of subsequent assessment methods. Desktop study was also conducted to find the parameters and indicators of the impact, the choices of action, as well as comparative data in enriching study of similar cases.

#### b. Focus Group Discussion

Focused discussion method is a method of collecting data / information / perception is based on the principle of participation, where participants selected at random or semi-free but with criteria that guarantee the representation of elements or groups in society. This method was chosen because of the information submitted can be cross-checked with other sources, so there is a fact that is closest to the truth. This method also makes it possible to obtain a more complete chronological information, diversity of local knowledge, and build mutual understanding. Discussions carried out independently with a guide key questions that had been prepared, so discussions focused and not out of context to be achieved. Discussion with community representatives conducted in all villages affected by the construction of the Plantation. The discussion was hosted by members of the assessment team, in this case the participants act as a resource.

#### c. Depth Interviews

Depth interviews were conducted in person or characters who have a thorough knowledge of the desired topic. Depth interviews were conducted to obtain more detailed information about a problem includes policies, decisions, programs, historical/chronological events, claims, aspirations and also the solutions to be considered in solving a problem. This method opens a greater insight



about the desired topic. In-depth interviews conducted on company management, workers, community leaders, government officials and local cooperatives are concerned.

#### d. Observation

Method of observation is very important, because it can provide a clearer picture of a condition or state. In the assessment, observations carried out to obtain Real and authentic evidence to a problem. Observations made for example to see and obtain annotations directly on the handling of waste in the production process, see the direct impact of plantation land clearing and the process of execution of work by the workers in the company, the use of Personal Protective Equipment (PPE), the road conditions of production, the condition of water resources and handling of the environment.

#### e. Map Analysis

Analysis of the map is done at an early stage and also in the final analysis. At the start of activities, the map is very useful to provide an overview of the company's position, condition of the land, village and settlement distribution, ecological boundaries, administrative and permit limits locations. Besides the map could help planning in terms of access to transport (land and river) and mileage. In the next activity, the map will show patterns of movement and mobility of people, water drainage pattern against waste and pollution, the movement of the local economy, community and corporate interaction patterns, constraints of nature, as well as the best solutions to reduce the impact.

#### f. Expert Consultation

Social problems are often very diverse and complex, so it may be necessary consultations with experts who master the problems found. Consulting experts will help provide an explanation based on the theory and experience in analyzing the problem and determine the best options to be selected in the resolution of a problem.

> Stakeholder consultation (stakeholders contacted, consultation notices and dates); Stakeholder consultation is fundamental to the HCV process. A range of stakeholders was consulted during the full assessment stage. Stakeholder input focused on opinions and

concerns about operational activities in the AOI and specific input on biodiversity issues, environmental services, local livelihoods and other issues of concern to local communities and broader stakeholder groups. Stakeholders that were consulted for this assessment include:

- Dinas Kehutanan & Perkebunan / Forestry and Plantation Office
- Badan Pusat Statistik (BPS) / Central Bureau of Statistics
- Fauna and Flora International (FFI) Ketapang
- Local community member: Village elders (tokoh masyarakat), Community organisation (Dewan Adat Dayak)
- Government officials in district level (Kecamatan Marau and Jelai Hulu) Kepolisian (The Indonesian Police) Marau Sector, Koramil Marau (The Indonesian Army), Kepala Camat (Head of District Jelai Hulu),
- Government officials in village level (desa and dusun),
- Bagan Lempahun Credit unions (KUD / Koperasi Unit Desa)
- Village Consultative Body (BPD / Badan Permusyawaratan Desa)
- Headquarters Office (HQ) Cargill Poliplant staffs: Sustainability Manager, GIS Coordinator, CEM (Chief Estate Manager) of Cargill East Region.
- ASM Company staffs (Danau Ratu Estate and Sei Tempayak Estate): Estate Managers, Senior Estate Manager (SEM), Public Relation Officer.

### **Public Consultation**

As part of HCV assessment, a public consultation was conducted at Jelai Hulu District Office on 16 June 2015 with 30 participants from 7 village and 15 sub district. Public consultation meeting with result presentation approach has been conducted in district level with attendants from



government officials in district level (Administration and representatives of the local communities).

### **Summary Minutes of Public Consultation**

A main concern raised by villagers during the discussion portion of the public consultation was how to improve the condition of the river buffers, including how to preserve and rehabilitate riparian areas. They also corrected the names of jumpung, rivers, sacred place and rituals for some villages. Environmental issues around Kendawangan would be related with mining and palm oil plantation practices (e.g. reducing chemical subtances, wildlife protection etc). The company should show more commitment for sustainable palm oil and BMP, both in environment and social sector. The Company presence raises peoples' economic level and local employment, but the negative impact is declining quantity and quality of river water. CSR programs of the Company should be more adequate for society.

### **Peer Review**

In the HCV context, peer review is the process whereby an HCV assessment is evaluated by HCV expert(s) to identify any shortcomings of the assessment process and output. The reviewer checks that .

- The HCV toolkit is used appropriately
- HCV identification has been carefully evaluated by experts in the appropriate field and the logic explained
- Management and monitoring recommendations follow current best practices and are fitting for the landscape and social context
- Appropriate stakeholder consultation has taken place
- All of these are reflected in the HCV Assessment Report, and
- Upon receipt of the peer review, edits are made to address comments by the reviewer and a final draft is produced.

Daemeter use the ALS peer reviewer pool to assess this report and has reached "satisfactory status from ALS – HCVRN.

List of Legal, regulatory and other guidance referenced.

Table 09. List of legal, regulatory and other guidance referenced

Reference	Details
Status of vulnerability according to the world	Vulnerability of plants and wildlife
Conservation Union (IUCN) Red List	
Status in terms of trade of world's wild fauna and flora	Rule on trade (usage) of plants and wildlife
(CITES)	
HCV Toolkit	Guidance on High Conservation Value Area
	Indentification in Indonesia Version 2 (2008)
UU No. 32 year 2009	Protection and Management of the Environment
UU No. 41 year 1999	Forestry
UU No. 5 year 1990	Nature Resource and Their Ecosystem Conservation
PP No. 7 year 1999	Protected of plants and wildlife list
PP No. 38 year 2011	River
PP No. 68 year 1998	Nature reserve management
Presidential Decree No. 32 year 1990	Management of Protected Area
https://www.hcvnetwork.org/resources/cg-identification-	HCVRN.2013. Common Guidance for the
sep-2014-english	identification of High Conservation Value
https://www.hcvnetwork.org/resources/cg-management-	HCVRN.2014. Common Guidance for the
and-monitoring-2014-english	management and monitoring of High Conservation
	Values



### 2. SUMMARY FROM ASSESSMENT:

### 2.1. Summary of SEI Assessment

The SEIA development and preparation of management and monitoring Plan for PT. ASM is prepared under cooperation agreement between PT. ASM and AMDAL consultant and Daemeter Consulting. The preparation of such report refers to the result of identification and analysis of Social Impact Assessment conducted in April – December 2015 in the area of PT. ASM, Ketapang Regency, West Kalimantan Province and the frame of reference of the agreed work.

Results from identification and categorization based on findings and fieldwork in ASM's area are presented in table below.

Table 10. Result from identification SEI Assessment

Activity	Positive Issue raised by Stakeholder	Negative Issue raised by Stakeholder	Assessor Recomendations
Socialization of Plantation Development	Expectations for the welfare of society	Differences in society perception on the delivery of dissemination content	Differences in perception of society on the delivery of socialization content.  Improve the way the company communication and relates to community
The process of compensation and land acquisition	Have land managed by the company (land partnership)     Increased welfare of members of the partnership (Kemitraan)	<ul> <li>land conflicts</li> <li>Social jealousy</li> </ul>	a. The company always coordinating with Culture leaders, village officials, community leaders and other interested parties when there are activities related to land measuring or boundaries marking, considering the people in the area surrounding a location permit.  b. To avoid conflicts of land ownership in the future, it should be the company's land acquisition involving land owners, the witness
Plantation management (land clearing, nursery and seeding, planting, maintenance, harvesting, FFB transport)	<ul> <li>Absorption of labor</li> <li>Business         opportunities for         local partners</li> <li>Positive lifestyle         changes</li> </ul>	<ul> <li>Declining water quality due to erosion, sedimentation and water pollution by chemicals</li> <li>Work related accident</li> <li>Negative Lifestyle changes</li> </ul>	land owners, the witness left and right boundaries of land and village officials in the land acquisition.  a. Conduct laboratory tests and publish the results of testing to the public  b. To identify accidents and diseases caused by the activities of plantation and mill management, regarding the type and frequency of occurrence, discuss with officials / rural people about the solution



			to be implemented.
Development of infrastructure (roads, bridges, housing, public facilities, etc.)	<ul> <li>Open access to transport, communication and information</li> <li>Business opportunities for local partners</li> </ul>	<ul> <li>Work related accident</li> <li>Negative Lifestyle changes</li> </ul>	a. Identify the damaged roads and road infrastructure that need to be improved b. Visit to the school, to the market and to the village to see the physical changes
Corporate Social Responsibility	There is assistance to villages / communities	<ul> <li>Public disappointment if it does not match with expectations</li> <li>Social jealousy</li> </ul>	<ul> <li>a. The company should continue to deal with all community groups that particularly affected, to get information about the interests and wishes them and discuss it with them.</li> <li>b. Communication and this relationship should not be limited to the elite village or cooperative, but all the components of society, including those who are regarded as a disadvantaged group.</li> <li>c. Employment for local employment and job vacancies openly expressed either through village officials / district as well as through announcements / media to reach the remote villages</li> </ul>
Partnership	Revenue for the community     Institutional capacity building	<ul> <li>Grievance and disbelief</li> <li>Management is not credible and transparent</li> <li>Social jealousy</li> </ul>	a. The Company immediately disseminate details the positive and negative impacts of oil palm plantation management, a partnership and cooperation rule that will be done with the community.  b. Establish intensive communication with the authorities and the public to discuss ways to improve the quality of the village, growing aspirations in the community and the welfare of society as well as the harmony between the company and the community



Table 11. Management and mitigation measures for Social Impact Assessment

No	Impact Monitored	Indicator	Monitoring	Monitoring
			Methods	Frequency
1	The opening of access of transportation,	Long road in plantation area	Identifying the road	Once a month
	communication and	Quality of roads and means of	damaged and	and
	information	transport and telecommunications	infrastructure of the need of road	enhancement of frequency
			repair	on rainy
				season
2	Local Manpower Absorption	<ul> <li>The number of job vacancies</li> <li>The number of local labor that can be absorbed in the company's activities</li> </ul>	Provision of jobs, especially for local employment and job vacancies openly expressed either through village officials / district as well as through announcements / media	Any time , When Company have Vacancy
3	The increase in income of the people, especially members of the partnership	<ul> <li>The number of children who enroll in higher education</li> <li>Housing conditions are getting better and permanent</li> <li>Others</li> </ul>	A visit to the school, to the market and to the village to see the physical changes	Every three months
4	Institutional capacity building	<ul> <li>The number of institutions in the village and its position against the outsiders</li> <li>The number of members in these institutions</li> </ul>	Identifying new organization that might be developed by the community with respect to certain issues, such as gatherers TBS cooperatives, etc.	Every three months
5	Increasing the capacity of human resources	<ul> <li>The number of skilled workers</li> <li>The number of high school or University graduates</li> <li>The existence of a new initiative being developed in the village</li> </ul>	Do counseling and guidance on the Oil Palm management, the development and improvement of skills and entrepreneurship to society and youth, providing assistance for entrepreneurship	Once every six months
6	Changes in habits and environment	<ul> <li>The new choice in agriculture</li> <li>Total number of criminals who</li> </ul>	A visit to the department of agriculture or plantation services	Every three months



		handled by the authorities  • The existence of a joint initiative between the company and the community in order to secure the Plantation and surrounding	for which they will develop programs and cooperate with the authorities in providing security to citizens	
7	The decline in water quality	Clarity, hazardous chemical elements	Conduct laboratory testing and publish the results of testing to the public	Once every six months
8	Social conflict	<ul> <li>Data from the company's land acquisition</li> <li>The number of letters of protest sent by the citizens to the company</li> <li>Demonstration by residents</li> </ul>	<ul> <li>Identify and respond to issues that developed in the community to communicate directly to the community / village officials</li> <li>Respond, receive complaints and desires of the community</li> <li>Doing good and intensive communication with the authorities and villagers to involve the local community in the activities of the company resulting in a harmonious relationship with the community</li> <li>Identify land has been, is and will be released by the owners, size and location of the village / hamlet</li> </ul>	Every six months
9	The decline in public confidence, especially members of the partnership	The existence of joint activities between the community and company	Establish intensive communication with the authorities and the public to discuss ways to improve the quality of the village, growing aspirations in the	Every six months



		The presence of anti oil and anti companies	community and the welfare of society as well as the harmony between the company and the community	
10	Social jealousy	<ul> <li>Origin workers absorbed within the company</li> <li>The presence of new economic activities involving all citizens</li> <li>Potential social impact arisen from social jealousy of community that does not own "kebun kemitraan"</li> </ul>	Employment for local employment and job vacancies openly expressed either through village officials / district as well as through announcements / media in order to get to a remote village, Communicate with other surrounding entities about kemitraan program for Community.  Define possible CSR Program for Alternative Economic Empowerment for community that does not own kebun kemitraan.	Once every six months
11	Accident and health	<ul> <li>The use of tools and safety and health at work</li> <li>The number of patients at the clinic as a result of occupational accidents and diseases caused by the activities of the management of oil palm plantations</li> </ul>	To identify accidents and diseases caused by the activities of plantation and mill management, regarding the type and frequency of discussion with authorities / villagers about the solution that will be applied	Every six months

Table 12. Management and mitigation measures for Environmental Impact Assessment

No	Impact	Source of Impact	Location	Mitigation	Time Frame
1	Potential Fire on Land	Land Clearing	Plantation area	a. Technology approach     - Forming Fire Fighting     teams (task force) to     suppress fires	During the activity, and continuously (during the construction



		T. and all and the		<ul> <li>Creating a water reservoir and the fire control tower to tackle forest fires</li> <li>Providing facilities and infrastructure for firefighters</li> <li>Zero Burning during land clearing</li> <li>B. Socio-Economic Approach</li> <li>Extension to the public about the dangers of fire</li> <li>Build partnerships in the community post</li> <li>Consult the relevant agencies</li> <li>Involving the community in order to prevent fires</li> <li>c. Institutional approaches</li> <li>(institutional)</li> <li>In cooperation with the Department of Forestry and Plantation Ketapang in managing fire in the plantation</li> <li>Establish a task force of firefighting unit and complete with the facilities and infrastructure</li> </ul>	period and production)
2	Increased Rate of Soil Erosion	Land clearing and road construction	Areal sloped 15-25% and the road network	a. Technology approach to Making Roads  - The road is made slightly convex and on the right side of the road made a trench (drainage)  - Plant a cover crop (Land Cover) along the roadside to reduce the rate of soil erosion surface  Land-Clearing  - Plant a cover crop (Land Cover) to reduce the rate of soil erosion surface  - Establish individual terraces and silt pit to reduce the speed of surface runoff and erosion  - Making the drainage channel (primary, secondary and tertiary)  - Land clearing activities are not carried out during the rainy season and done gradually  b. Socio-Economic Approach Making Roads  - Inventory road, the road has slopes above 8%	During the construction and operation phases



				- Testing the erosion rate	
				- Conducting outreach to the	
				community around the	
				plantation on the	
				importance of soil and	
				water conservation	
				- Provide access to use the	
				road so that the road	
				becomes congested (small	
				erosion)	
				- Installing nets	
				sedimentation on the	
				sloping road	
				Land-Clearing	
				- Inventory the land that has	
				a slope above 8%	
				- Continuous Extension to	
				the public about the	
				dangers of erosion on soil	
				fertility and erosion	
				prevention methods	
				- Conducting ongoing	
				outreach to the community	
				in and around the gardens	
				of the importance of soil	
				and water conservation	
				c. Approach institutions	
				(Institutional)	
				- Establish a unit of the	
				division of environmental	
				and community	
				development. Working	
				closely with the relevant	
				agencies to cooperate to	
				implement the	
				environmental	
				management	
				- Ask for help related	
				agencies in minimizing the	
				rate of soil erosion	
3	Decrease	The opening	Street	a. Technology approach	
	River Water	of roads and	gardens,	Making Roads	
	Quality	land clearing,	nurseries and	- Maintaining riparian	
	<u></u>	and nurseries	maintenance	conservation area and	
		and plant	immature	planted with a cover crop	
		maintenance	(TBM)	- Maintaining waterways /	
		immature	()	drainage	
				- Ban on tree cutting on	
				conservation area	
				Land clearings	
				=	
				- Conducting clearance not	
				in the rainy season	
		1	1	<ul> <li>Maintaining riparian</li> </ul>	
				<b>O</b> 1	
				conservation area and planting cover crop	



				- Ban on the felling of trees	
				in conservation areas close	
				to river border.	
				Nurseries and maintenance of	
				Generating Plant (TM)	
				- Conducting spraying pests	
				and diseases in the dry	
				season	
				- Wear a mask when	
				spraying according to	
				SOP	
				- Use of fertilizers Soil Sub	
				Application method	
				b. Socio-Economic Approach	
				- Provide training to the	
				community	
				- Together contribute to	
				maintain the conservation	
				area	
				- To assist in the provision	
				of clean water (wells)	
				- Companies approached	
				the CD programme	
				- Provide periodic health	
				checks for employees at	
				the plant maintenance	
				c. Institutions (Institutional)	
				Approach	
				- To coordinate with	
				agencies	
				- Briefing to employees on	
				competence and	
				conservation of the	
				environment	
				- In cooperation with	
				relevant agencies to	
				implement environmental	
				management	
				- Establish a unit of the	
				division of environmental	
				and community	
				development in the	
				organization plantations	
				and palm oil mills of PT.	
				Andes Sawit Mas	
				- Working with Agusjam	
				Hospital at Ketapang for	
				blood sampling part of	
				plant maintenance	
4	Decrease in	Land clearing	Entire forests,	a. Technology approach	
	Population	8 2 2 2 2 2 2 2 2 2 2 2 2 2 2 2 2 2 2 2	conservation	- Relocate the flora and	
	Species		areas,	fauna are protected in the	
	Diversity and		including	safer habitat	
	Flora and		forest riparian	- Making the	
	Fauna		corridor	announcement boards and	
	Protected		30111401	extension of ban on	
	Land			employees and the local	
L		<u> </u>	l	1 chiployees and the local	Page   24



		community to not cut or	
		hunting of protected flora	
		and fauna	
		<ul> <li>To protect flora that have</li> </ul>	
		economically and ecology	
		value	
		<ul> <li>Re-planting and</li> </ul>	
		maintaining the type of	
		vegetation / flora that	
		have ecology function	
		<ul> <li>Perform LCC planting on</li> </ul>	
		oil palm plantations, with	
		woody plants	
		Leguminoceae	
		<ul> <li>Provides conservation</li> </ul>	
		areas for protected flora	
		and fauna	
		- Not disturb the Protected	
		fauna	
		- Not cut down protected	
		flora	
		b. Socio-Economic Approach	
		- Facilitating citizens for	
		flora planting	
		- Conducting a persuasive	
		approach to the society	
		that activity caused the	
		loss of protected species	
		and ecology is prohibited	
		- Involving the public and	
		companies collaborate with Conservation of	
		Natural Resources	
		institution (BKSDA) to	
		alleviate the impact	
		- Requests assistance to the	
		government for tackling	
		an important	
		environmental impacts	
		due companies limitation.	
		- Prohibit employees to	
		hunt and maintain	
		protected fauna	
		- Encourage people to plant	
		Gamal, sengan, Angkaras,	
		Jati and cepu in the	
		community garden and an	
		enclave area by providing	
		seed and planting	
		guidance	
		c. Institutions Approach	
		(Institutional)	
		- Participate in forming	
		village organizations or	
		environmental	
		management division	



				<ul> <li>Coordination with the various relevant technical agencies</li> <li>Working with         Government Agencies         and Universities for implementation of environmental management</li> <li>Establish an organizational unit for environmental management and monitoring in the organization of plantations and palm oil mills and Community development of PT.         Andes Sawit Mas</li> </ul>	
5	Social unrest	Recruitment	Villages in and around the plantation area	a. Technology approach	During construction



6	Employment opportunities and incomes	All the activities of the plantation project at the stage of construction	Villages that have been in the scope of the study area boundary	a. Technology approach	Do once on the construction phase
7	Public health	Their Mobilization of heavy equipment and clearing and maintenance of nurseries and immature (TBM)	Oil palm plantation and watersheds	a. Technology approach for Mobilization of heavy equipment  - Maintenance of heavy equipment and periodic examination  - Using technology reduces sound / noise  - Wastewater from workshops vehicle in the form of used oil is collected in drums and taken up by the licensed oil collector	Every day and reported every 3 months during the construction period



	- Mobilization of the	
	devices are set at regular	
	intervals	
	- Watering of the dusty	
	road at the time of	
	mobilization	
	Land-Clearing	
	- Checking the health of	
	employees regularly to	
	health centers or clinics	
	owned by the company	
	- Reduce the place, and	
	breeding of mosquitoes	
	- Making the public toilets	
	that could be a Sanitary	
	toilet or pit by adapted	
	Cover following to	
	people's choice (To	
	Change habits get toilet in	
	the river or the gardens	
	into the appointed place)	
	- Conduct periodic spraying	
	to eradicate mosquitoes	
	and larvae	
	- The provision of clean	
	water in tune with the	
	existing ground water	
	level	
	- Increase the frequency of	
	regular health services to	
	rural communities that	
	potentially affected - Strictly supervise the	
	disposal of wastewater	
	that has undergone first	
	processing	
	- Supervise the quality of	
	air and river water quality	
	b. Socio-Economic Approach	
	- Facilitating citizens who	
	wish to complement the	
	health infrastructure and	
	environmental sanitation	
	- Routine Socialization of	
	health and safety in	
	plantations	
	- The application of	
	sanctions for violations of	
	occupational health and	
	safety regulations	
	Nursery Maintenance and	
	immature area (TBM)	
	- Use of recommended	
	pesticides	
	- Spraying is not carried out	
	in the rainy season	



- Spraying according to
SOP
- Make the channel that
will accommodate the
fertilizer residue of
nursery and reusable
c. Institutions Approach
(Institutional)
- Company clinic also
available for community
for treatment, in
collaboration with the
Agusjam hospital for
blood sampling of
employees who in plant
maintenance
- To coordinate with clinic /
health center in an effort
to cope with all the local
disease that often appears
in public
- Establish an
organizational unit
management and
environmental monitoring
in the organization
plantations and palm oil
mills of PT. Andes Sawit
Mas
- In cooperation with
relevant agencies to work
together to implement
environmental
management



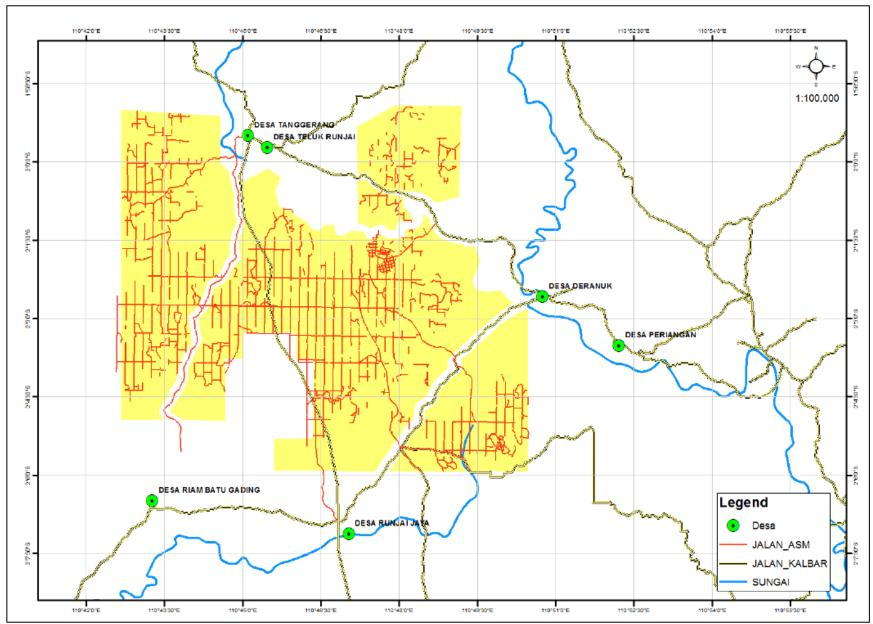


Figure 6. Location map of visited village during social impact assessment



### 2.2. Summary of HCV Assessment

The result of HCV assessment that carried out by Daemeter Consulting in 2015 shows that there is no primary forest in new planting areas of inti. Total HCV identified is 1.246 Ha without overlap and 3.201 Ha with overlap and from analysis of HCV map there is 997,70 Ha from HCV area identified was on new development area planned for new planting. New planting areas are within classification of other land-use (APL). Based on LUCA in PT. ASM, result also shows that there is no primary forest in the new planting areas. The satellite imagery showed that scrub, bare soil, secondary regrowth and mixed agriculture are the dominant land cover.

The HCV assessment was conducted by Daemeter Consulting on January – November 2015 using HCV Toolkit year 2008, published by The Consortium Revised HCV Toolkit Indonesia, HCVRN, 2013, Common Guidance for the identification of High Conservation Values and HCVRN, 2014, Common Guidance for the management and monitoring of High Conservation Values as guidance to assess the presence of HCV area in concession of PT. ASM.

**HCVMA** Total Area (Ha) HCV<sub>1</sub> HCV 1.1 640 HCV 1.2 HCV 1.3 HCV 1.4 HCV 3 640 HCV 4 HCV 4.1 551 HCV 4.2 90 HCV 5 551 HCV 6 Required participatory mapping with community **Total HCVMA with overlap** 3.201 **Total HCVMA without overlap** 1.246

Table 13. Total area of HCV

The purpose of management and monitoring plan of HCV are:

- □ To ensure all the identified HCV and all area that assigned as HCV are protected and managed well, so that the HCV functions are well preserved.
- □ To enhance the administration and documentation of the management and monitoring in the sense that the process carried out is more systematically according to the legal aspects.

The basic programs and activities that fulfill the HCV management are summarized as table below



Table 14. Identification of HCV areas and proposed measure

HCV	Finding	Threat		Management	Monitoring
IIC V	rmunig	Source	Type	Recommendation	Recommendation
HCV 1 – Globally, regionally, or Nationally Significant concentrations of biodiversity Values	Present	The Company     Neighbourin g companies     Local community	• Conversion of forest and swamp area to small scale agriculture (ladang) and palm oil (VERY HIGH) • Community wildlife exploitation (HIGH) • Timber extraction (HIGH) • Loss of water quality in rivers due to nutrient leaching / fertiliser & pesticide runoff to the river (VERY HIGH)  Potential • Increased hunting pressure in HL and forest remnants in the AOI (HIGH) • Pollution by domestic or household waste (e.g., plastic) (HIGH)	<ul> <li>Designate the non – rubber dominated agroforestry system as "low development" area</li> <li>Maintaining connectivity and buffer of natural areas in the plantation with the Hutan Lindung (HL) to avoid land encroachment. Riparian buffers also need to be maintained for its quality preservation.</li> <li>Clear company policy on HCV and HCVMA</li> <li>HCV Socialization and delineation of HCVA and HCVMA to local community and internal ASM</li> <li>Develop internal policy /SOP to protect RTE (rare ,treathened, and Endangered) species. Policy/SOP will be socialized to internal workers and local people.</li> <li>Law enforcement and biodiversity protection from hunting / wildlife trade. Targeted socialization needs to be performed to local hunters and ASM workers. Although hunting is sporadic, on going socialization is necessary to gradually reduce</li> </ul>	<ul> <li>Monitor HCV 1 species population in HCVMA</li> <li>Monitor forest corridor adjacent to HL to protect wildlife habitat, along with riparian forest and swamp area</li> <li>Community surveys to monitor trend in hunting effort and success</li> <li>Mapping of any further clearing and applicable restoration / rehabilitation activities within HCVMA</li> <li>Monitor river preservation effort and patrol effectiveness</li> <li>Measurement of canopy closure and tree growth within HCVMA</li> <li>Use of monitoring results to adapt management recommendations in the future</li> </ul>



				hunting and alter	
				hunting practices.	
				<ul> <li>Prevention of</li> </ul>	
				illegal logging or	
				unsustainable	
				community logging	
				Periodic patrols	
				along river banks to	
				preserve river areas	
				• Restoration and	
				rehabilitation of	
				degraded local	
				protected areas	
				(e.g., riparian	
				zones)	
				• Further	
				identification of	
				threatened species.	
				For example	
				herpethofauna,	
				eventually,	
				precautionary	
				management by	
				including the	
				species in the	
				education material	
				and good water	
				management	
				(riparian buffers,	
				maintain water	
				quality, reduce	
				hunting) should be	
				included in the	
				management and	
				monitoring plan.	
				Observation on	
				migratory birds in	
				the riparian zones	
				and swamp area	
				during migration	
				seasons. Follow-up	
				management plan	
				to prevent hunting	
				and wetland	
				damage if	
				migratory birds	
				observed in	
				significant	
				quantities (as	
				identified by an	
				ornithologist that	
				has specialized	
				knowledge in	
				migratory birds).	
HCV 2 –	Absent	No Required	No Required	No Required	No Required
Important Natural					
rvaturar					



Landscapes & Processes						
HCV 3 – Rare	D4	Tl		. f-11 HCV 1 HC	V 2 1: -1 - 11	
Or Endangered Ecosystems	Present	Threats, management and monitoring follow HCV 1, as HCV 3 areas, which all remain natural habitats in the AOI, are habitat for HCV 1 species.				
HCV 4 – Areas providing basic services of nature	Present	• Local communities • The Company	<ul> <li>Loss of remaining riparian buffers (VERY HIGH)</li> <li>Water pollution due to agrochemical application (VERY HIGH)</li> <li>Loss of drinkable water supply downstream (VERY HIGH)</li> <li>Poor construction of roads, bridges and drains (HIGH)</li> <li>Deterioration of hydrological function, specifically river straightening, re-engineering of</li> <li>conversion to oil palm (VERY HIGH)</li> <li>Operational company activities, leading to silting of rivers, reduction of surface water discharge, increased</li> </ul>	<ul> <li>Areas important for regulation of hydrological processes are managed to maintain normal hydrological functions, and where feasible to restore them where they have been degraded or eliminated.</li> <li>Riparian buffer restoration based on recommended widths listed in under HCV 4.1</li> <li>Ensure all roads, drains, bridges and other earthworks are properly constructed and maintained.</li> <li>Conduct a consultation b a third party regarding river straightening with impacted local community. A scheme to compensate this issue might need to be discussed through FPIC process (participatory mapping).</li> <li>Develop SOPs based on best management practices in oil palm plantations, such as land clearing management with ground cover establishment and</li> </ul>	<ul> <li>Measurement of land use change in riparian areas especially regarding river straightening.</li> <li>Measurement of forest re-growth in riparian areas, especially where restoration activities are undertaken</li> <li>River and stream water quality and quantity monitoring (before-after, control-Impact method should be used and results made readily available to communities, or monitoring done in conjunction with).</li> <li>Reporting of damage and subsequent repair of earthworks.</li> <li>Monitor the success of community engagement initiatives to reduce environmental impacts (e.g., encroachment into riparian areas)</li> <li>Establish structured, recurring surveys of community perceptions of water quantity and quality</li> <li>Monitor the success of</li> </ul>	



			erosion rates, damage to infrastructure (roads) due to use of equipment and heavy vehicles (VERY HIGH)  Potential  Lack of understanding of erosion potential by The Company's staff and steps to be taken to mitigate erosion (LOW)  Lack of water quality and quantity as forest degraded and ecosystem service provision decreased (erosion and flood control) (LOW)  Soil Erosion through land clearing and	road development to prevent erosion.  Implementation of SOPs relating to road building and maintenance and water quality.  Measurement of land use change in riparian areas.  Reporting of damage and subsequent repair of earthworks	community engagement initiatives to offset environmental impacts (e.g., encroachment into riparian areas)  Use of adaptive management to evaluate and adjust management and monitoring activities as necessary
			clearing and roads on steep		
HCV 5 - Natural Resources Critical for Meeting Basic Needs of Local People	Present	• The Company • Local Community	roads on steep slopes (LOW)  Current  Company operations (e.g., land clearing, and clearance of riparian strips and riverbank) within concession affecting rivers as the source of fish and water (VERY HIGH)  Conversion of forest and swamp area to	Management and moni and HCV 4	Itoring follow HCV 1



			small scale agriculture (ladang) and palm oil by community (VERY HIGH)  Hunting carried out by community and ASM staffs (VERY HIGH)  Potential  Over harvesting on Schima wallichii/Pena ga Keruing, which is used for construction materials, (LOW)		
HCV 6 - Areas and Species critical to local communities' Traditional Cultural Identity	Present	The Company     Local Community	Current  Disturbance of / damage to sacred sites (jumpung), cultural sites or cemeteries by company operational activities (MEDIUM)  Potential  Disturbance of cultural or burial sites, sacred sites (jumpung), cultural sites or cemeteries through future conversion or existing plantation operations (HIGH)  Disturbance of / damage to sacred sites (jumpung), sacred sites, cultural sites, cultural sites	Where allowable by the community, demarcate HCV 6 areas in the field, important cultural site areas must be clearly marked on the ground to ensure that disruption to the site does not occur     SOPs need to be made for activities related to protecting HCV 6 areas. Field staff awareness on HCV 6 should be performed as well as other communities, which potentially unaware of their presence. SOP should include community member oversight during any land clearing activities     The Company needs to document	<ul> <li>Have a regular programme, at least twice a year, of inspection and reporting to ensure these sites are not disturbed and as evidence that the company is protecting these sites</li> <li>Identify impact of the company's operations in identified areas</li> </ul>



	or cemeteries	and set buffer	
	by community	zones surround	
	clearing	cultural sites. This	
	activities for	could be done by	
	fields (ladang)	marking HCVA 6	
	(MEDIUM)	on all operational	
		maps and stored in	
		Company GIS	
		• The company must	
		get written consent	
		and ratification by	
		the community	
		involved if	
		operational	
		activities have	
		potential effects on	
		HCV 6 areas	

# Land Use Change Assessment (LUCA)

Based on LUCA in PT. ASM, result also shows that there is no primary forest in the new planting areas. Methodology used in this assessment is processing image satellite into four vegetation Cover. The team used Sattelite image Landsat 8 OLI/TIRS acquired March 2016 (resolution 30 m with cloud cover 7%). The satellite imagery showed that new development area in a largely deforested landscape which consist of open land (11,25%),mixed agroforestry and scrub (71,67%) and secondary forest (11,25%). In the areas intended for new planting, no peat soils were identified. This assessment was carried out from map of soil of the region and during HCV assessment by Daemeter Consulting in 2015.



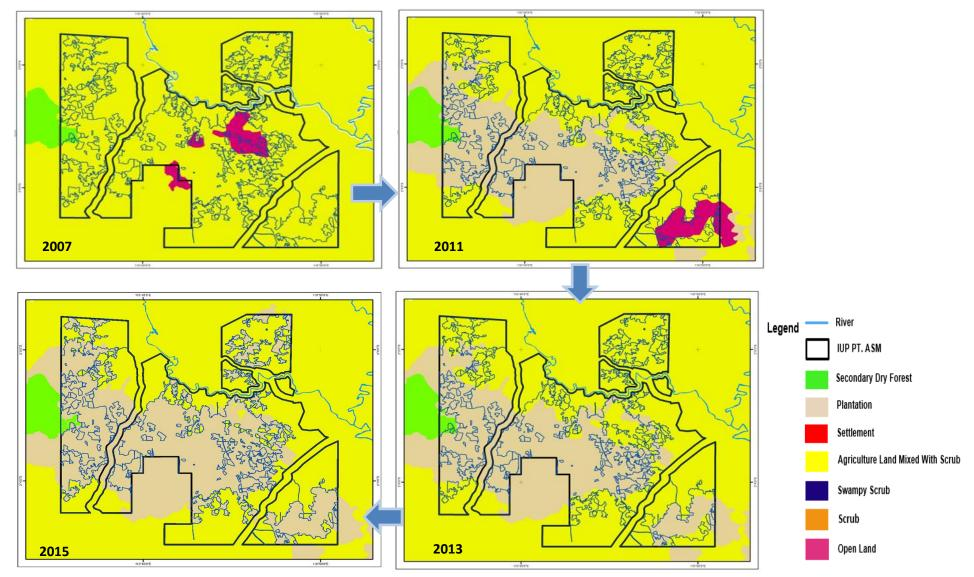


Figure 7. Land cover change in New Planting Area (Source: www://webgis.dephut.go.id)



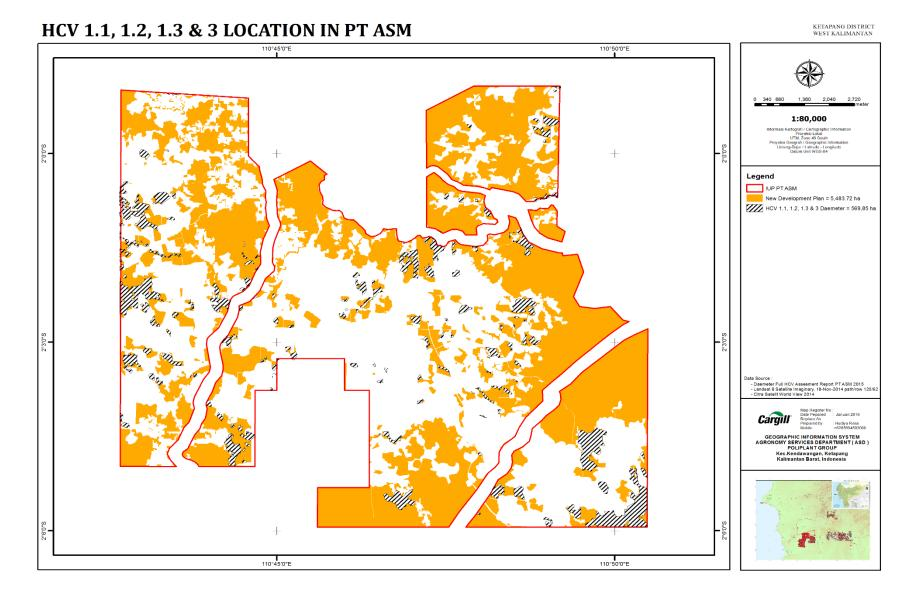


Figure 8. Location map of HCV 1.1, 1.2, 1.3, 3 area and New Development Area



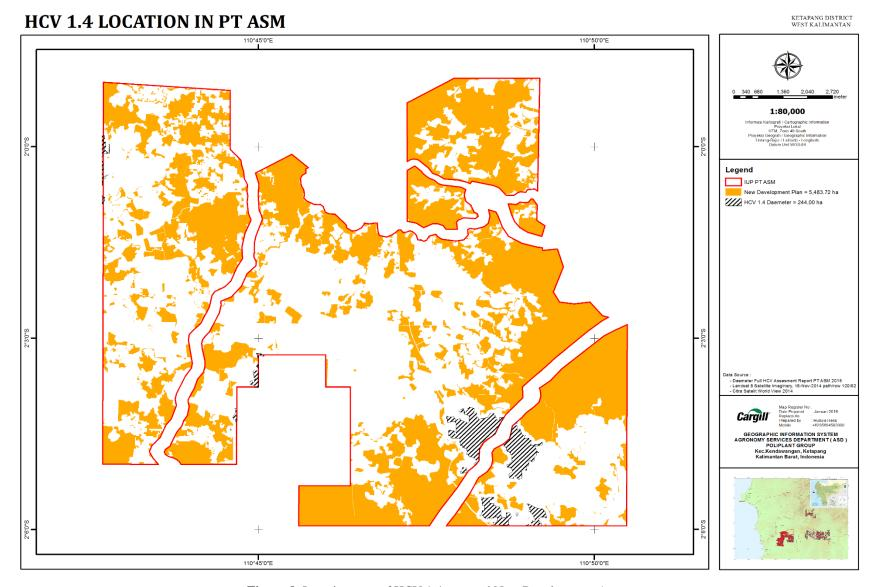


Figure 9. Location map of HCV 1.4 area and New Development Area



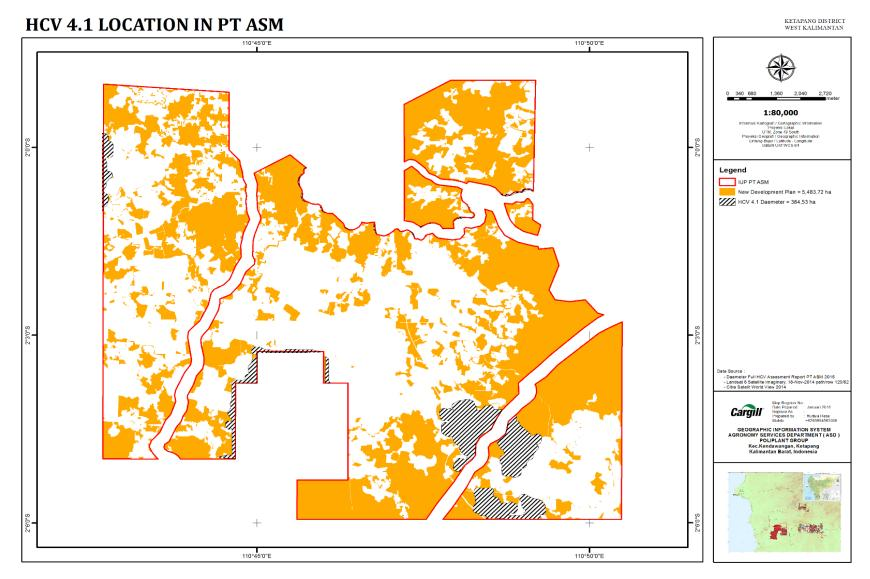


Figure 10. Location map of HCV 4.1 area and New Development Area



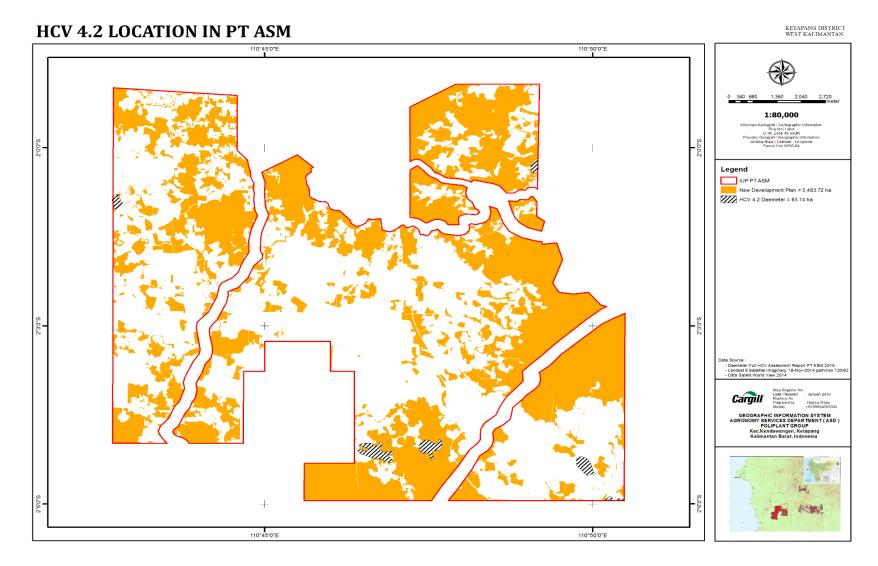
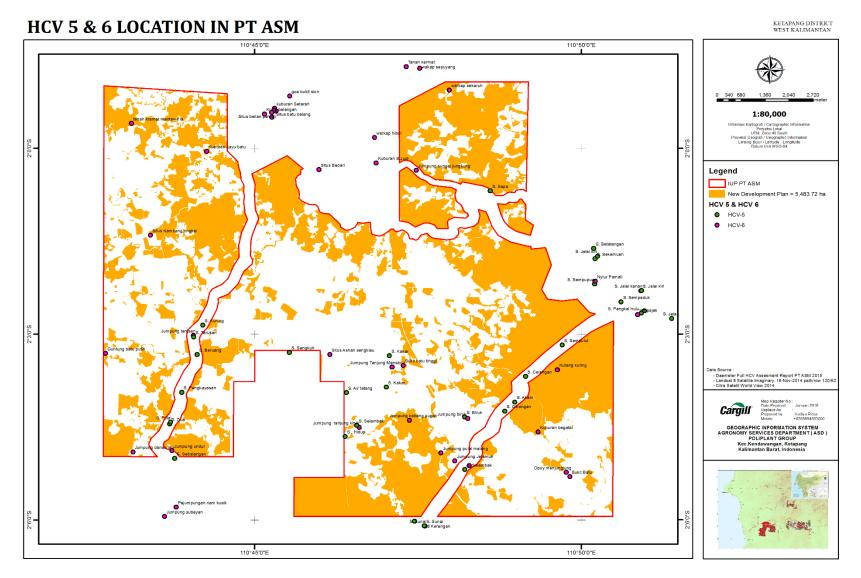


Figure 11. Location map of HCV 4.2 area and New Development Area





**Figure 12.** Location map of HCV 5 & 6 area and New Development Area



### 3. SUMMARY OF PLANs:

## 3.1. Summary of Management and Mitigations Plans (SEIA)

The SEIA development and preparation of management and monitoring Plan for PT. ASM is prepared under cooperation agreement between PT. ASM and AMDAL consultant and Daemeter Consulting. The preparation of such report refers to the result of identification and analysis of Social Impact Assessment conducted in April – December 2015 in the area of PT. ASM, Ketapang Regency, West Kalimantan Province and the frame of reference of the agreed work.

The following management and mitigation measures are recommended for adoption and implementation, in order to address the significant potential social and environmental impacts and make the project socially acceptable and beneficial.

Based on the results of the study of Social Impact Assessment in PT. ASM, the following is a step that is recommended to reduce the negative social impact in the PT ASM:

- 1. The company improve the ways to communicate and connect with the community.
- 2. The company immediately to socialize in detail about the positive impact and negative of the management of palm oil plantations, a partnership and a set of rules cooperation will be carried out with the community.
- 3. The company has always coordinate with indigenous leaders, village officials, leaders community and other interested parties, if there are activities related to measurement land or marking boundaries, considering the people in the area around the location permit was uphold customary law.
- 4. To avoid conflicts of land ownership in the future should be in corporate land acquisition involves land owners, the witness left and right boundaries of land and village officials in land acquisition.
- 5. The company can use existing institutional development, such as cooperatives at the village level to discuss the potential impact of this and cooperate with the local government to formulate options for the settlement of this problem.
- 6. The company should continue to deal with all groups of society, especially affected, to get information about the interests and wishes them and discuss it with them. Communication and this relationship should not limited to the elite village or cooperative, but all the components of society including those considered as disadvantaged groups

To ensure that the activities to increase the positive impact and reduce the negative impact goes as planned the need for monitoring activities as follows:

**Table 15.** Management and mitigation measures for Social Impact Assessment

No	Impact Monitored	Indicator	Mitigation	Monitoring Frequency	Person In Charge
1	The opening of access of transportation, communication and information	Long road in plantation area     Quality of roads and means of transport and telecommunications	Identifying the road damaged and infrastructure of the need of road repair	Once a month and enhancement of frequency on rainy season	Estate Manager
2	Local Manpower Absorption	The number of job vacancies The number of local labor that can be	Provision of jobs, especially for local employment and job vacancies openly expressed either	Any time , When Company have Vacancy	HR Manager



		absorbed in the company's activities	through village officials / district as well as through announcements / media		
3	The increase in income of the people, especially members of the partnership	<ul> <li>The number of children who enroll in higher education</li> <li>Housing conditions are getting better and permanent</li> <li>Others</li> </ul>	A visit to the school, to the market and to the village to see the physical changes	Every three months	Estate Manager
4	Institutional capacity building	<ul> <li>The number of institutions in the village and its position against the outsiders</li> <li>The number of members in these institutions</li> </ul>	Identifying new organization that might be developed by the community with respect to certain issues, such as gatherers TBS cooperatives, etc.	Every three months	Estate Manager
5	Increasing the capacity of human resources	<ul> <li>The number of skilled workers</li> <li>The number of high school or University graduates</li> <li>The existence of a new initiative being developed in the village</li> </ul>	Do counseling and guidance on the Oil Palm management, the development and improvement of skills and entrepreneurship to society and youth, providing assistance for entrepreneurship	Once every six months	HR Manager
6	Changes in habits and environment	The new choice in agriculture Total number of criminals who handled by the authorities The existence of a joint initiative between the company and the community in order to secure the Plantation and surrounding	A visit to the department of agriculture or plantation services for which they will develop programs and cooperate with the authorities in providing security to citizens	Every three months	Estate Manager
7	The decline in water quality	Clarity, hazardous chemical elements	Conduct laboratory testing and publish the results of testing to the public	Once every six months	EHS Manager
8	Social conflict	Data from the company's land acquisition     The number of letters of protest sent by the citizens to the company     Demonstration by residents	Identify and respond to issues that developed in the community to communicate directly to the community / village officials     Respond, receive complaints and desires of the community     Doing good and intensive communication with the authorities and villagers to involve the local community in the activities of the company resulting in a harmonious	Every six months	Humas & CSR Team



relationship with the community  Identify land has been, is and will be released by the owners, size and location of the village / hamlet  The decline in public confidence, especially members of the  The existence of joint activities between the community and  The existence of joint activities between the communication with the authorities and the	
Identify land has been, is and will be released by the owners, size and location of the village / hamlet  The decline in public confidence, especially members of the  The existence of joint activities between the community and  The existence of joint activities between the communication with the authorities and the  Identify land has been, is and will be released by the owners, size and location of the village / hamlet  Every six months  CSR Team	
been, is and will be released by the owners, size and location of the village / hamlet  The decline in public confidence, especially members of the  The existence of joint activities between the community and the authorities and the  been, is and will be released by the owners, size and location of the village / hamlet  Every six months  CSR Team	
released by the owners, size and location of the village / hamlet  The decline in public confidence, especially members of the  The existence of joint activities between the community and the authorities and the  released by the owners, size and location of the village / hamlet  Establish intensive communication with the authorities and the	
owners, size and location of the village / hamlet  The decline in public confidence, especially members of the  The existence of joint activities between the community and communication with the authorities and the  owners, size and location of the village / hamlet  Establish intensive communication with the authorities and the	
Provided the community and   Contains of the village / hamlet	
9 The decline in public confidence, especially members of the  The existence of joint activities between the community and  village / hamlet  Establish intensive communication with the authorities and the	
9 The decline in public confidence, especially members of the  • The existence of joint activities between the community and  • The existence of joint activities between the communication with the authorities and the	2 701 1 11
confidence, especially activities between the members of the community and community and communication with the authorities and the community and community and communication with the authorities and the communication with the	9 The decline
members of the community and the authorities and the	
partnership company public to discuss ways	partnership
The presence of anti to improve the quality	F
oil and anti companies of the village, growing	
aspirations in the	
community and the	
welfare of society as	
well as the harmony	
between the company	
and the community	
10 Social jealousy • Origin workers Employment for local Once every six Estate	10 Social jealor
absorbed within the employment and job months Manager,	
company vacancies openly HR	
• The presence of new expressed either Manager	
economic activities through village officials	
involving all citizens / district as well as	
Potential social impact   through announcements	
arisen from social / media in order to get	
jealousy of community to a remote village.	
that does not own Communicate with	
"kebun kemitraan" other surrounding	
entities about kemitraan	
program for	
Community.	
Define possible CSR	
Program for Alternative	
Economic Francisco for a second	
Empowerment for	
community that does	
not own kebun	
kemitraan.  11 Accident and health • The use of tools and To identify accidents Every six months EHS	11 Assidant
	Accident and
safety and health at and diseases caused by work Manager	
The number of patients   plantation and mill	
at the clinic as a result management, regarding	
of occupational the type and frequency	
accidents and diseases of discussion with	
caused by the activities   authorities / villagers	
of the management of about the solution that	
oil palm plantations will be applied	

Table 9. Management and mitigation measures for Environmental Impact Assessment

No	Impact	Source of Impact	Location	Mitigation	Time Frame	Person in Charge
1	Potential Fire	Land Clearing	Plantation	a. Technology approach	During the	Estate
	on Land		area	Forming special teams     (task force) to suppress     fires     Creating a water reservoir     and the fire control tower     to tackle forest fires	activity, and continuously (during the construction period and production)	Manager



	1	1	ı	·	T	1
				<ul> <li>Providing facilities and</li> </ul>		
				infrastructure for		
				firefighters		
				<ul> <li>Opening without fuel</li> </ul>		
				b. Socio-Economic Approach		
				<ul> <li>Extension to the public</li> </ul>		
				about the dangers of fire		
				- Build partnerships in the		
				community post		
				- Consult the relevant		
				agencies		
				- Involving the community		
				in order to prevent fires		
				c. Institutional approaches		
				(institutional)		
				- In cooperation with the		
				Department of Forestry		
				and Plantation Ketapang		
				in managing fire in the		
				plantation		
				- Establish a task force of		
				firefighting unit and		
				complete with the		
				facilities and infrastructure		
2	Increased	Land clearing	Areal sloped	a. Technology approach to	During the	Estate
	Rate of Soil	and road	15-25% and	Making Roads	construction	Manager
	Erosion	construction	the road	- The road is made slightly	and operation	Manager
	Liosion	Construction	network	convex and on the right	phases	
			network	side of the road made a	phases	
				trench (drainage)		
				- Plant a cover crop (Land		
				Cover) along the roadside		
				to reduce the rate of soil		
				erosion surface		
				Land-Clearing		
				- Plant a cover crop (Land		
				Cover) to reduce the rate		
				of soil erosion surface		
				<ul> <li>Establish individual</li> </ul>		
				terraces and rorak to		
				reduce the speed of		
				surface runoff and erosion		
				<ul> <li>Making the drainage</li> </ul>		
				channel (primary,		
				secondary and tertiary)		
				<ul> <li>Cultivated land clearing</li> </ul>		
				activities are not carried		
				out during the rainy season		
				and done gradually		
				b. Socio-Economic Approach		
				Making Roads		
				<ul> <li>Inventory road, the road</li> </ul>		
				has slopes above 8%		
				<ul> <li>Testing the erosion rate</li> </ul>		
				<ul> <li>Conducting outreach to</li> </ul>		
				the community around the		
				plantation on the		
				importance of soil and		
				water conservation		
				- Provide access to use the		
				road so that the road		
				becomes congested (small		
				erosion)		
				- Installing nets		
				sedimentation on the		
				sloping road		



	ı	T	1	T = 3 = 2 .	T	
3	Decrease River Water Quality	The opening of roads and land clearing, and nurseries and plant maintenance immature	Street gardens, nurseries and maintenance immature (TBM)	Land-Clearing  Inventory the land that has a slope above 8%  Continuous Extension to the public about the dangers of erosion on soil fertility and erosion prevention methods  Conducting ongoing outreach to the community in and around the gardens of the importance of soil and water conservation  C. Approach institutions (Institutional)  Establish a unit of the division of environmental and community development. Working closely with the relevant agencies to co - equal implement environmental management  Ask for help related agencies in minimizing the rate of soil erosion  Technology approach  Making Roads  Maintaining riparian conservation area and planted with a cover crop  Maintaining waterways / drainage  Ban on tree cutting on conservation area  Land clearings  Conducting clearance not in the rainy season  Maintaining riparian conservation area and planting cover crop  Ban on the felling of trees in conservation area and planting cover crop  Ban on the felling of trees in conservation area sclose to river border.  Nurseries and maintenance of Generating Plant (TM)  Conducting spraying pests and diseases in the dry season  Wear a mask when spraying according to SOP  Use of fertilizers Soil Sub Application method  Socio-Economic Approach  Provide training to the community  Together contribute to maintain the conservation area  To assist in the provision		Estate Manager
				maintain the conservation		



				- Provide periodic health	
				checks for employees at	
				the plant maintenance	
				c. Institutions (Institutional)	
				Approach	
				- To coordinate with	
				agencies	
				- Briefing to employees on	
				competence and	
				conservation of the	
				environment	
				- In cooperation with	
				relevant agencies to	
				implement environmental	
				management	
				- Establish a unit of the	
				division of environmental	
				and community	
				development in the	
				organization plantations	
				and palm oil mills of PT.	
				Andes Sawit Mas	
				- Working with Agusjam	
				Hospital at Ketapang for	
				blood sampling part of	
				plant maintenance	
4	Decrease in	Land clearing	Entire forests,	a. Technology approach	Estate
-	Population	8	conservation	- Relocate the flora and	Manager,
	Species		areas,	fauna are protected in the	Sustainability
	Diversity and		including	safer habitat	Manager
	Flora and		forest riparian	- Making the	C
	Fauna		corridor	announcement boards	
	Protected			and extension of ban on	
	Land			employees and the local	
				community to not cut or	
				hunting of protected flora	
				and fauna	
				- To protect flora that have	
				economically and	
				ecology value	
				<ul> <li>Re-planting and</li> </ul>	
				maintaining the type of	
				vegetation / flora that	
				have ecology function	
				<ul> <li>Perform LCC planting on</li> </ul>	
				oil palm plantations, with	
				woody plants	
				Leguminoceae	
				- Provides conservation	
				areas for protected flora	
				and fauna	
				- Not disturb the Protected	
				fauna	
				- Not cut down protected	
				flora	
				b. Socio-Economic Approach	
				- Facilitating citizens for	
				flora planting	
				- Conducting a persuasive	
				approach to the society	
				that activity caused the	
				loss of protected species	
				and ecology is prohibited	
				- Involving the public and	
				companies collaborate with Conservation of	
				Natural Resources	
	l			ratural Resources	



	ı	1	ı			-	1
				institution (BKSDA)	to		
				alleviate the impact			
				- Requests assistance t	0		
				the government for			
				tackling an importan			
				environmental impac	ets		
				due companies			
				limitation.	_		
				<ul> <li>Prohibit employees t</li> </ul>	0		
				hunt and maintain			
				protected fauna			
				- Encourage people to			
				plant Gamal, sengan,			
				Angkaras, Jati and co			
				in the community ga			
				and an enclave area b	oy		
				providing seed and			
				planting guidance			
				c. Institutions Approach			
				(Institutional)	_		
				- Participate in formin			
				village organizations	or		
				environmental	_		
				management division			
				- Coordination with th			
				various relevant tech	nicai		
				agencies - Working with			
				Government Agencie	20		
				and Universities for	28		
				implementation of			
				environmental			
				management			
				- Establish an			
				organizational unit fo	<b></b>		
				environmental	<i>,</i>		
				management and			
				monitoring in the			
				organization of			
				plantations and palm	oil		
				mills and Communit			
				development of PT.	'		
				Andes Sawit Mas			
5	Social unrest	Recruitment	Villages in	a. Technology approach	D	Ouring	HR Manager
			and around	<ul> <li>Conducting open</li> </ul>		onstruction	
			the plantation	Selection for employ	ee		
			area	recruitment			
				<ul> <li>Provide masks for</li> </ul>			
				employees on duty a	t the		
				time of Nursery			
				<ul> <li>Conducting training</li> </ul>	for		
				new employees to			
				improve their skills,			
				capabilities and			
				professionalism			
				b. Socio-Economic Approach	ch		
				<ul> <li>Dissemination in</li> </ul>			
				continuously basis to			
				employees about wo			
				discipline, and health	1		
				safety and security			
				- Provide incentive for			
				employees excellenc	e		
				c. Institutional approach	.		
				- Participate in the for			
				of village institutions			
<u> </u>				responsible to the im	pact		



	1				T	1
6	Employment opportunities and incomes	All the activities of the plantation project at the stage of construction	Villages that have been in the scope of the study area boundary	spreading and social problem in related to the current activities undertaken and future activities  - Implementation of the CD program involving the relevant agencies, district, village administration, the village council, cooperatives and local community leaders  a. Technology approach  - Provide an opportunity for people who are directly affected from plantation activities in accordance with prescribed qualifications  - Provide training, guidance, effort and capital on affected communities, the new business opportunities, outside the agricultural sector  - Participate in providing and completing facilities and economic infrastructure	Do once on the construction phase	Estate Manager, HR Manager
				b. Socio-Economic Approach  - Prioritizing to the citizens affected  - Provide training to improve the skills of the workforce and entrepreneurship  - Provide socialization of salaries of employees for the positive use  - Provide information on		
				job opportunities in a transparent manner c. Institutions Approach (Institutional) - Participate in forming village organizations or environmental management division and Community Development by the company - To coordinate with the local villagers to the partnership program and Community		
7	Public health	Their Mobilization of heavy equipment and clearing and maintenance of nurseries and immature (TBM)	Oil palm plantation and watersheds	Development  a. Technology approach for Mobilization of heavy equipment  - Maintenance of heavy equipment and periodic examination  - Using technology reduces sound / noise	Every day and reported every 3 months during the construction period	Estate Manager, EHS Manager, Company Doctor



 	<u>,                                      </u>
	- Wastewater from
	workshops vehicle in the
	form of used oil is
	collected in drums and
	taken up by the licensed
	oil collector
	- Mobilization of the
	devices are set at regular
	intervals
	- Watering of the dusty
	road at the time of
	mobilization
	Land-Clearing
	- Checking the health of
	employees regularly to
	health centers or clinics
	owned by the company
	- Reduce the place, and
]	breeding of mosquitoes
]	- Making the public toilets
]	that could be a Sanitary
	toilet or pit by adapted
]	Cover following to
	people's choice (To
]	Change habits get toilet
]	in the river or the gardens
]	into the appointed place)
	- Conduct periodic
	spraying to eradicate
	mosquitoes and larvae
	- The provision of clean
	water in tune with the
	existing ground water
	level
	- Increase the frequency of
	regular health services to
	rural communities that
	potentially affected
	- Strictly supervise the
	disposal of wastewater
	that has undergone first
	processing
]	- Supervise the quality of
]	air and river water
]	quality
]	b. Socio-Economic Approach
]	
	- Facilitating citizens who
	wish to complement the
	health infrastructure and
	environmental sanitation
	- Routine Socialization of
	health and safety in
	plantations
	- The application of
	sanctions for violations
	of occupational health
	and safety regulations
	Nursery Maintenance and
	immature area (TBM)
	- Use of recommended
	pesticides
	- Spraying is not carried
	out in the rainy season
	- Spraying according to
	SOP
	- Make the channel that
1	will accommodate the



nursery and reusable c. Institutions Approach (Institutional)  - Company clinic also available for community for treatment, in collaboration with the Agusjam hospital for blood sampling of employees who in plant maintenance  - To coordinate with clinic / health center in an effort to cope with all the local disease that often appears in public  - Establish an organizational unit management and environmental monitoring in the organization plantations and palm oil mills of PT. Andes Sawit Mas - In cooperation with relevant agencies to work together to implement environmental		fertilizer residue of
c. Institutions Approach (Institutional)  - Company clinic also available for community for treatment, in collaboration with the Agusjam hospital for blood sampling of employees who in plant maintenance  - To coordinate with clinic / health center in an effort to cope with all the local disease that often appears in public  - Establish an organizational unit management and environmental monitoring in the organization plantations and palm oil mills of PT. Andes Sawit Mas - In cooperation with relevant agencies to work together to implement environmental		
(Institutional)  - Company clinic also available for community for treatment, in collaboration with the Agusjam hospital for blood sampling of employees who in plant maintenance  - To coordinate with clinic / health center in an effort to cope with all the local disease that often appears in public  - Establish an organizational unit management and environmental monitoring in the organization plantations and palm oil mills of PT. Andes Sawit Mas  - In cooperation with relevant agencies to work together to implement environmental		
- Company clinic also available for community for treatment, in collaboration with the Agusjam hospital for blood sampling of employees who in plant maintenance - To coordinate with clinic / health center in an effort to cope with all the local disease that often appears in public - Establish an organizational unit management and environmental monitoring in the organization plantations and palm oil mills of PT. Andes Sawit Mas - In cooperation with relevant agencies to work together to implement environmental		
available for community for treatment, in collaboration with the Agusjam hospital for blood sampling of employees who in plant maintenance  To coordinate with clinic / health center in an effort to cope with all the local disease that often appears in public  Establish an organizational unit management and environmental monitoring in the organization plantations and palm oil mills of PT. Andes Sawit Mas In cooperation with relevant agencies to work together to implement environmental		` '
for treatment, in collaboration with the Agusjam hospital for blood sampling of employees who in plant maintenance  To coordinate with clinic / health center in an effort to cope with all the local disease that often appears in public  Establish an organizational unit management and environmental monitoring in the organization plantations and palm oil mills of PT. Andes Sawit Mas In cooperation with relevant agencies to work together to implement environmental		
collaboration with the Agusjam hospital for blood sampling of employees who in plant maintenance  To coordinate with clinic / health center in an effort to cope with all the local disease that often appears in public  Establish an organizational unit management and environmental monitoring in the organization plantations and palm oil mills of PT. Andes Sawit Mas  In cooperation with relevant agencies to work together to implement environmental		
Agusjam hospital for blood sampling of employees who in plant maintenance  To coordinate with clinic / health center in an effort to cope with all the local disease that often appears in public  Establish an organizational unit management and environmental monitoring in the organization plantations and palm oil mills of PT. Andes Sawit Mas  In cooperation with relevant agencies to work together to implement environmental		· · · · · · · · · · · · · · · · · · ·
blood sampling of employees who in plant maintenance  To coordinate with clinic / health center in an effort to cope with all the local disease that often appears in public  Establish an organizational unit management and environmental monitoring in the organization plantations and palm oil mills of PT. Andes Sawit Mas  In cooperation with relevant agencies to work together to implement environmental		
employees who in plant maintenance  To coordinate with clinic / health center in an effort to cope with all the local disease that often appears in public  Establish an organizational unit management and environmental monitoring in the organization plantations and palm oil mills of PT. Andes Sawit Mas  In cooperation with relevant agencies to work together to implement environmental		
maintenance  To coordinate with clinic / health center in an effort to cope with all the local disease that often appears in public  Establish an organizational unit management and environmental monitoring in the organization plantations and palm oil mills of PT. Andes Sawit Mas  In cooperation with relevant agencies to work together to implement environmental		blood sampling of
- To coordinate with clinic / health center in an effort to cope with all the local disease that often appears in public - Establish an organizational unit management and environmental monitoring in the organization plantations and palm oil mills of PT. Andes Sawit Mas - In cooperation with relevant agencies to work together to implement environmental		
/ health center in an effort to cope with all the local disease that often appears in public  - Establish an organizational unit management and environmental monitoring in the organization plantations and palm oil mills of PT. Andes Sawit Mas - In cooperation with relevant agencies to work together to implement environmental		
effort to cope with all the local disease that often appears in public  - Establish an organizational unit management and environmental monitoring in the organization plantations and palm oil mills of PT.  Andes Sawit Mas  - In cooperation with relevant agencies to work together to implement environmental		- To coordinate with clinic
local disease that often appears in public  - Establish an organizational unit management and environmental monitoring in the organization plantations and palm oil mills of PT. Andes Sawit Mas - In cooperation with relevant agencies to work together to implement environmental		/ health center in an
appears in public  - Establish an organizational unit management and environmental monitoring in the organization plantations and palm oil mills of PT. Andes Sawit Mas - In cooperation with relevant agencies to work together to implement environmental		effort to cope with all the
- Establish an organizational unit management and environmental monitoring in the organization plantations and palm oil mills of PT. Andes Sawit Mas - In cooperation with relevant agencies to work together to implement environmental		local disease that often
organizational unit management and environmental monitoring in the organization plantations and palm oil mills of PT. Andes Sawit Mas - In cooperation with relevant agencies to work together to implement environmental		appears in public
management and environmental monitoring in the organization plantations and palm oil mills of PT. Andes Sawit Mas - In cooperation with relevant agencies to work together to implement environmental		- Establish an
environmental monitoring in the organization plantations and palm oil mills of PT. Andes Sawit Mas - In cooperation with relevant agencies to work together to implement environmental		organizational unit
monitoring in the organization plantations and palm oil mills of PT. Andes Sawit Mas - In cooperation with relevant agencies to work together to implement environmental		management and
organization plantations and palm oil mills of PT. Andes Sawit Mas - In cooperation with relevant agencies to work together to implement environmental		environmental
organization plantations and palm oil mills of PT. Andes Sawit Mas - In cooperation with relevant agencies to work together to implement environmental		monitoring in the
and palm oil mills of PT. Andes Sawit Mas  In cooperation with relevant agencies to work together to implement environmental		
Andes Sawit Mas  - In cooperation with relevant agencies to work together to implement environmental		
relevant agencies to work together to implement environmental		
relevant agencies to work together to implement environmental		- In cooperation with
together to implement environmental		
environmental		
management		

## 3.2. Summary of Management and Mitigations Plans (HCV)

The result of HCV assessment that carried out by Daemeter Consulting in 2015 shows that there is no primary forest in new planting areas of inti. New planting areas are within classification of other land-use. Based on LUCA in PT. ASM, result also shows that there is no primary forest in the new planting areas. The satellite imagery showed that scrub, bare soil, secondary regrowth and mixed agriculture are the dominant land cover.

The HCV assessment was conducted by Daemeter Consulting on January – November 2015 using HCV Toolkit year 2008, published by The Consortium Revised HCV Toolkit Indonesia as a guidance to assess the presence of HCV area in concession of PT. ASM, HCVRN, 2013, Common Guidance for the identification of High Conservation Values and HCVRN, 2014, Common Guidance for the management and monitoring of High Conservation Values.

The assessment identified 5 types of HCV in entire PT. ASM and provides recommendation for the company in managing the HCV area present within the concession area, also to enable all the available resources to be focused, integrated and effective achieving the HCV management outcome.

The purpose of management and monitoring plan of HCV are:

- □ To ensure all the identified HCV and all area that assigned as HCV are protected and managed well, so that the HCV functions are well preserved.
- □ To enhance the administration and documentation of the management and monitoring in the sense that the process carried out is more systematically according to the legal aspects.



The basic programs and activities that fulfill the HCV management are summarized as table below :

Table 10. Identification of HCV areas and proposed measure

HCV	Finding	Threat		Management	Monitoring
220 (	g	Source	Type	Recommendation	Recommendation
HCV 1 – Globally, regionally, or Nationally Significant concentrations of biodiversity Values		<ul> <li>The Company</li> <li>Neighbouring companies</li> <li>Local community</li> </ul>	• Conversion of forest and swamp area to small scale agriculture (ladang) and palm oil (VERY HIGH) • Community wildlife exploitation (HIGH) • Timber extraction (HIGH) • Loss of water quality in rivers due to nutrient leaching / fertiliser & pesticide runoff to the river (VERY HIGH)  Potential • Increased hunting pressure in HL and forest remnants in the AOI (HIGH) • Pollution by domestic or household waste (e.g., plastic) (HIGH)	<ul> <li>Designate the non         <ul> <li>rubber</li> <li>dominated</li> <li>agroforestry</li> <li>system as "low development"</li> <li>area</li> </ul> </li> <li>Maintaining connectivity and buffer of natural areas in the plantation with the Hutan         Lindung (HL) to avoid land encroachment.         Riparian buffers also need to be maintained for its quality preservation.</li> </ul> <li>Clear company policy on HCV and HCVMA         <ul> <li>HCV</li> <li>Socialization and delineation of HCVA and HCVMA to local community and internal ASM</li> <li>Develop internal policy /SOP to protect RTE (rare ,treathened, and Endangered) species.             <ul> <li>Policy/SOP will be socialized to internal workers and local people.</li> <li>Law enforcement and biodiversity protection from hunting / wildlife trade. Targeted socialization</li> <li>Targeted socialization</li> <li>Targeted socialization</li> <li>Targeted socialization</li> <li>Targeted socialization</li> <li>Targeted socialization</li> <li>Targeted socialization</li></ul></li></ul></li>	<ul> <li>Monitor HCV 1 species population in HCVMA</li> <li>Monitor forest corridor adjacent to HL to protect wildlife habitat, along with riparian forest and swamp area</li> <li>Community surveys to monitor trend in hunting effort and success</li> <li>Mapping of any further clearing and applicable restoration / rehabilitation activities within HCVMA</li> <li>Monitor river preservation effort and patrol effectiveness</li> <li>Measurement of canopy closure and tree growth within HCVMA</li> <li>Use of monitoring results to adapt management recommendations in the future</li> </ul>



		needs to be	
		performed to	
		local hunters and	
		ASM workers.	
		Although hunting	
		is sporadic, on	
		going	
		socialization is	
		necessary to	
		gradually reduce	
		hunting and alter	
		hunting practices.	
		<ul><li>Prevention of</li></ul>	
		illegal logging or	
		unsustainable	
		community	
		logging	
		• Periodic patrols	
		•	
		along river banks	
		to preserve river	
		areas	
		<ul> <li>Restoration and</li> </ul>	
		rehabilitation of	
		degraded local	
		protected areas	
		(e.g., riparian	
		zones)	
		• Further	
		identification of	
		threatened	
		species. For	
		example	
		herpethofauna,	
		eventually,	
		precautionary	
		management by	
		including the	
		species in the	
		education	
		material and good	
		water	
		management	
		(riparian buffers,	
		maintain water	
		quality, reduce	
		hunting) should	
		be included in the	
		management and	
		monitoring plan.	
		• Observation on	
		migratory birds in	
		the riparian zones	
		and swamp area	
		 during migration	
<u> </u>	<u> </u>	 	



				seasons. Follow- up management plan to prevent hunting and wetland damage if migratory birds observed in significant quantities (as identified by an	
HCV 2 –	Absent	No Required	No Required	ornithologist that has specialized knowledge in migratory birds). No Required	No Required
Important Natural Landscapes & Processes		No Required	No Required	140 Required	No Required
HCV 3 – Rare Or Endangered Ecosystems	Present	, ,	_	follow HCV 1, as HC e habitat for HCV 1 sp	•
HCV 4 – Areas providing basic services of nature	Present	• Local communities • The Company	<ul> <li>Loss of remaining riparian buffers (VERY HIGH)</li> <li>Water pollution due to agrochemical application (VERY HIGH)</li> <li>Loss of drinkable water supply downstream (VERY HIGH)</li> <li>Poor construction of roads, bridges and drains (HIGH)</li> <li>Deterioration of hydrological function,</li> </ul>	<ul> <li>Areas important for regulation of hydrological processes are managed to maintain normal hydrological functions, and where feasible to restore them where they have been degraded or eliminated.</li> <li>Riparian buffer restoration based on recommended widths listed in under HCV 4.1</li> <li>Ensure all roads, drains, bridges and other earthworks are properly constructed and maintained.</li> <li>Conduct a consultation b a third party regarding river straightening</li> </ul>	<ul> <li>Measurement of land use change in riparian areas especially regarding river straightening.</li> <li>Measurement of forest re-growth in riparian areas, especially where restoration activities are undertaken</li> <li>River and stream water quality and quantity monitoring (before-after, control-Impact method should be used and results made readily available to communities, or monitoring done in conjunction with).</li> <li>Reporting of damage and</li> </ul>



		NOI
		Roundtable on Sustainable Pal
100 65		
specifically	with impacted	subsequent repair
river	local community.	of earthworks.
straightening,	A scheme to	• Monitor the
re-engineering	compensate this	success of
of	issue might need	community
	to be discussed	engagement
conversion to oil	through FPIC	initiatives to
palm (VERY	process	reduce
HIGH)	(participatory	environmental
<ul> <li>Operational</li> </ul>	mapping).	impacts (e.g.,
company	<ul> <li>Develop SOPs</li> </ul>	encroachment
activities,	based on best	into riparian
leading to	management	areas)
silting of	practices in oil	<ul> <li>Establish</li> </ul>
rivers,	palm plantations,	structured,
reduction of	such as land	recurring surveys
surface water	clearing	of community
discharge,	management with	perceptions of
increased	ground cover	water quantity
erosion rates,	establishment and	and quality
damage to	road development	<ul> <li>Monitor the</li> </ul>
infrastructure	to prevent	success of
(roads) due to	erosion.	community
use of	<ul> <li>Implementation</li> </ul>	engagement
equipment and	of SOPs relating	initiatives to
heavy vehicles	to road building	offset
(VERY	and maintenance	environmental
HIGH)	and water quality.	impacts (e.g.,
Potential	<ul> <li>Measurement of</li> </ul>	encroachment
<ul> <li>Lack of</li> </ul>	land use change	into riparian
understanding	in riparian areas.	areas)
of erosion	<ul> <li>Reporting of</li> </ul>	<ul> <li>Use of adaptive</li> </ul>
potential by	damage and	management to
The	subsequent repair	evaluate and
Company's	of earthworks	adjust
staff and steps		management and
to be taken to		monitoring
mitigate		activities as
erosion		necessary
(LOW)		·
<ul> <li>Lack of water</li> </ul>		
quality and		
quantity as		
forest		
degraded and		
ecosystem		
service		
mmorrigion		

provision
decreased
(erosion and
flood control)
(LOW)
• Soil Erosion
through land



			clearing and roads on steep		
HCV 5 - Natural Resources Critical for Meeting Basic Needs of Local People	Present	• The Company • Local Community	slopes (LOW)  Current  Company operations (e.g., land clearing, and clearance of riparian strips and riverbank) within concession affecting rivers as the source of fish and water (VERY HIGH)  Conversion of forest and swamp area to small scale agriculture (ladang) and palm oil by community (VERY HIGH)  Hunting carried out by community and ASM staffs (VERY HIGH)  Potential  Over harvesting on Schima wallichii/Pena ga Keruing, which is used for construction materials, (LOW)	Management and mo 1 and HCV 4	• Have a regular
HCV 6 - Area and Species critical to local communities' Traditional		<ul><li>The Company</li><li>Local Community</li></ul>	• Disturbance of / damage to sacred sites (jumpung), cultural sites	by the community, demarcate HCV 6 areas in the field, important cultural	programme, at least twice a year, of inspection and reporting to



Cultural Identity	or cemeteries by company operational activities (MEDIUM)  • Potential  • Disturbance of cultural or burial sites, sacred sites (jumpung), cultural sites or cemeteries through future conversion or existing plantation operations (HIGH)  • Disturbance of / damage to sacred sites (jumpung), sacred sites, cultural sites or cemeteries by community clearing activities for fields (ladang) (MEDIUM)	site areas must be clearly marked on the ground to ensure that disruption to the site does not occur  SOPs need to be made for activities related to protecting HCV 6 areas. Field staff awareness on HCV 6 should be performed as well as other communities, which potentially unaware of their presence. SOP should include community member oversight during any land clearing activities The Company needs to document and set buffer zones surround cultural sites. This could be done by marking HCVA 6 on all operational maps and stored in Company GIS The company must get written consent and ratification by the	ensure these sites are not disturbed and as evidence that the company is protecting these sites  • Identify impact of the company's operations in identified areas
-------------------	--	--	--



## **VERIFICATION STATEMENT:**

PT. Andes Sawit Mas provided documents for a desk-top audit dated 9-10th May 2016. The document assessment includes the verification of permits such as: Izin Lokasi, Izin Usaha Perkebunan, SEIA documents (AMDAL, RKL and RPL), HCV assessment report, Summary Report of SEIA and HCV, Summary Report of Planning and Management, FPIC documents and procedures, Land Use Change Analysis and Green House Gas Analysis for the proposed new planting. PT Andes Sawit Mas has submitted the Land Use Change Analysis and Liability Disclosure to RSPO on 21st March 2016; PT. Andes Sawit Mas has also sent the High Carbon Stock Analysis to RSPO on 9th June 2016 – waiting for RSPO review, in order to prepare Remediation and Compensation Plan. The desk-top audit resulted in preliminary report and field visit plan, to identify potential risks and impacts.

Audit team visited the plantation for field verification on 17-18th May 2016. During visit to plantation site, audit team reviews the relevant documents, interviewing the management team members, performs stakeholder consultation with surrounding villages and smallholder cooperatives. Based on audit team interview with local stakeholders, it was known that company has ceased all negotiation, compensation, land clearing and/or planting since end of 2014.

Based on document review and field visit, audit team found that PT. Andes Sawit Mas has the legal right to use the land, verified through review upon company's shapefile, maps submitted and field verification. Company's SEIA report was carried out following national requirements including those in the RSPO P&C that are established in the relevant NI. The HCV assessment was conducted by an HCV-RN's ALS licensed assessor and that the report passed the HCV-RN ALS quality control system before being submitted as part of the NPP document.

Based on review upon company's NPP documents, the process described in NPP has been followed, management plans address all the identified risks and impacts, NPP process and the content of the assessments and plan(s) is comprehensive, of professional quality and in compliance with relevant RSPO P&C and follow RSPO NPP reporting template.

However, audit team noted non-compliance against RSPO P&C criteria 7.3: PT. Andes Sawit Mas conducted land clearing/planting prior to HCV assessment.

BSI auditors confirmed the oil palm expansion plan is for proposed on-going planting and is meant for notification only.

Signed on behalf of

BSI Services Malaysia Sdn Bhd,

Pratama A Sedayu Lead Auditor

Date: 15/06/2016

Signed on behalf of PT. Andes Sawit Mas,

Anthony Yeow President Director Date: 16/06/2016